

MILITARY INSTALLATION AREA PROFILES

Supporting Maryland's Military Communities



Military installation Study Areas

Aberdeen Proving Grounds
Andrews Air Force Base
Army Research Lab, Adelphi
Coast Guard Yard
Fort Detrick
Fort Meade
Indian Head Naval Warfare Center
Naval Surface Warfare Center, Carderock
National Naval Medical Center*

Patuxent Naval Air Station
Walter Reed Medical Center*

*combined into one study area because of locations

MDP Staff Contributors

Aaron Tomarchio

Mike Paone

Mike Lettré

Mark Goldstein

Jesse Ash

Jane Traynham

Tom Nasuta

Melissa Appler

Amy Chen

Karen Maisenhalder

Kate Ellis

Mark Praetorius

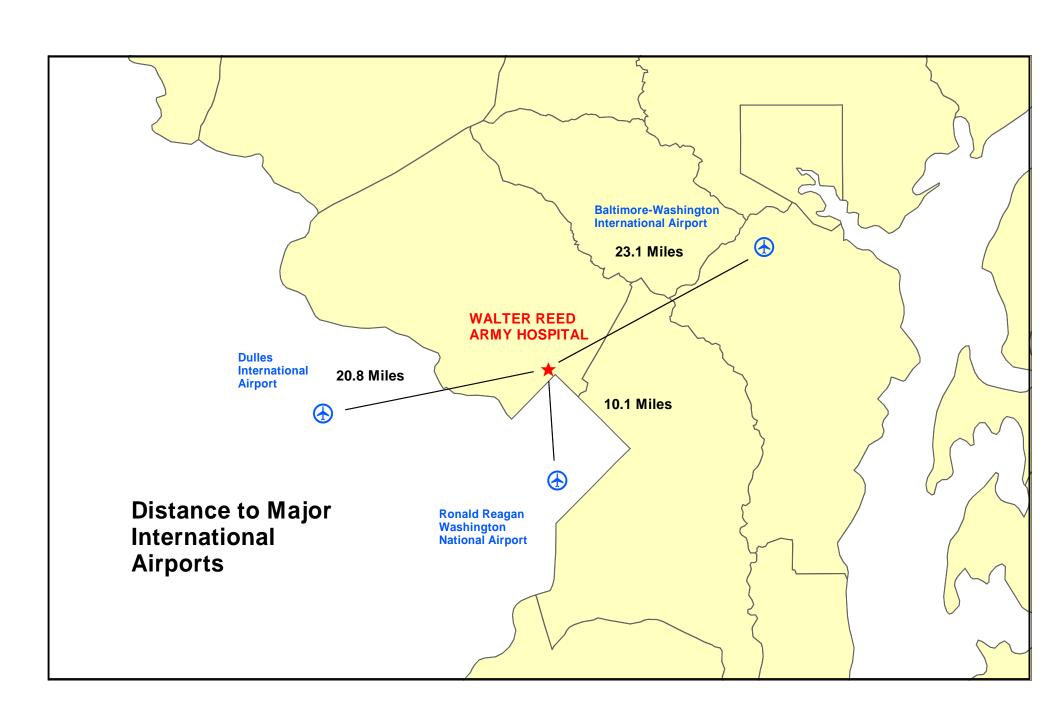


301 West Preston Street, Suite 1101
Baltimore, Maryland 21201
410-767-4500 Toll free: 1-877-767-6272 TTY Users: Maryland Relay

www.mdp.state.md.us

National Naval & Walter Reed Medical Centers Study Area





Nat'l Navy/Walter Reed Medical Centers Study

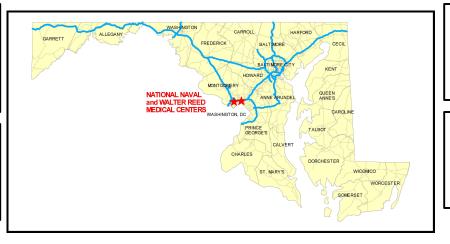
Location

Miles to Baltimore:32.0Miles to D. C.:6.6Miles to BWI Airport:23.1Miles to Reagan Nat. Air.:10.1Miles to Dulles Airport:20.8

Population

2000 247,032 2025 289,919

US Bureau of the Census & Metropolitan Washington COG Round 6.3 Forecasts



Median Housing Value

Sales \$ 412,000 Assessed \$ 396,880

MD PropertyView, & Sales file, 2003

Median Income

Households \$ 70,486 Families \$ 90,070

US Bureau of the Census, 2000 Census

The Walter Reed Medical Center is located a short distance from the Capital Beltway in Montgomery County. The area surrounding the Center is highly developed and serviced by public water and sewer. The surrounding land use is primarily single family detached with some commercial and industrial uses. This site has good access to I–95, I-495 (Capital Beltway) and the Baltimore – Washington Corridor.

Employment

Class of Worker (by place of work - 2000)

Total	160,446
Private wage and salary workers	108,931
Local government workers	6,798
State government workers	1,514
Federal government workers	28,074
Self-employed workers & unpd family	15,064

US Bureau of the Census, Census Transportation Planning Package, 2000

Workers by Industry (by place of work - 2000)

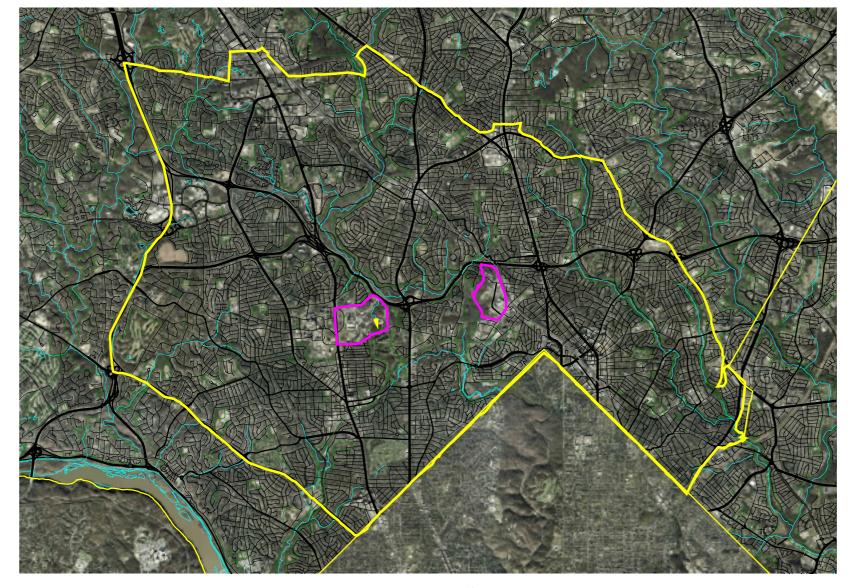
Total	160,446
Prof, scientific, mgmt, admin,& waste mgmt	35,175
Educ, health & social services	33,891
Finance, insurance, real est. & rent. & leasing	14,524
Retail trade	13,799
Arts, entrtnmnt, recr, accommodation & food	12,054
Public administration	11,867
Other services (except public administration)	10,761
Other	28,092
US Bureau of the Census, Census Transportation Planning	Package 2000

Overview Maps, Housing and Schools:

Aerial Imagery
Year Built for Residential Single Family Units
Housing Charts
2002 Land Use
Priority Funding Area
Generalized Zoning
Sewer Service
School Locations
School Chart

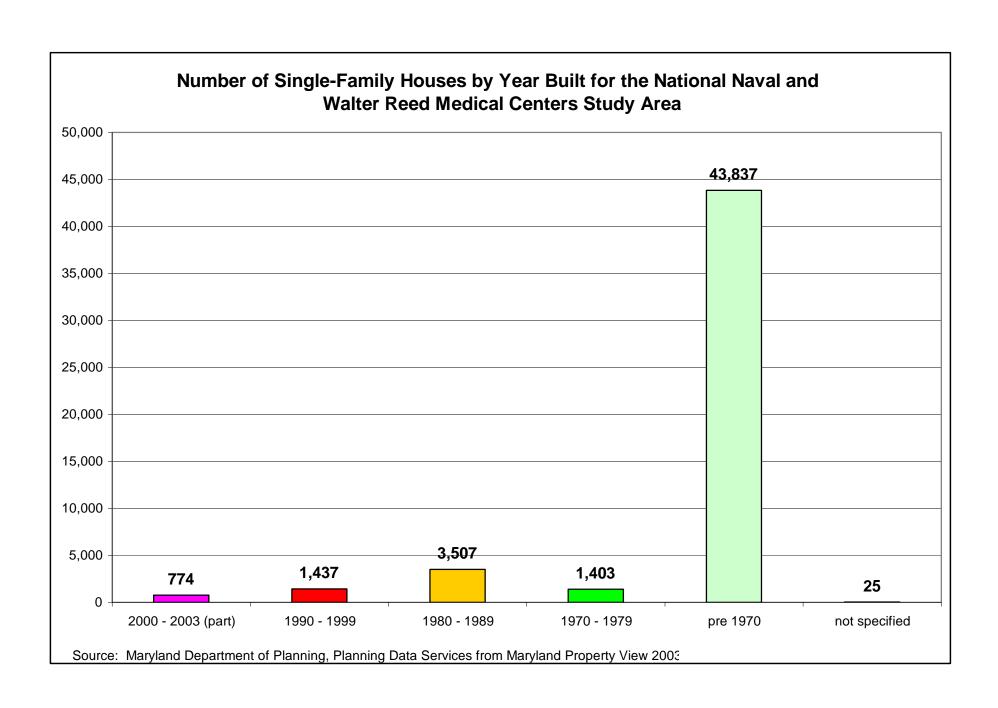
For the National Naval & Walter Reed Medical Centers Study Area

National Naval & Walter Reed Medical Centers - Aerial Image 2002

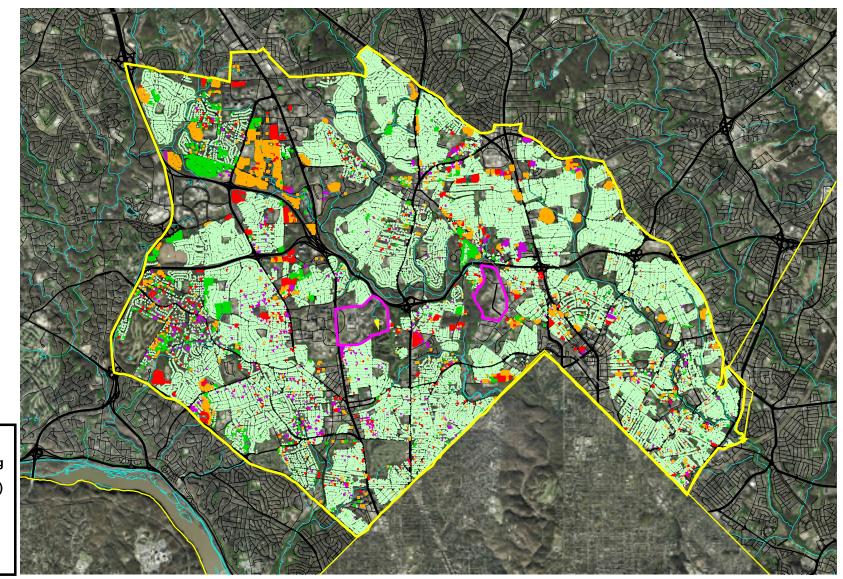








National Naval & Walter Reed Medical Centers - Year Built, Single Family Housing, 2002 Aerial Image



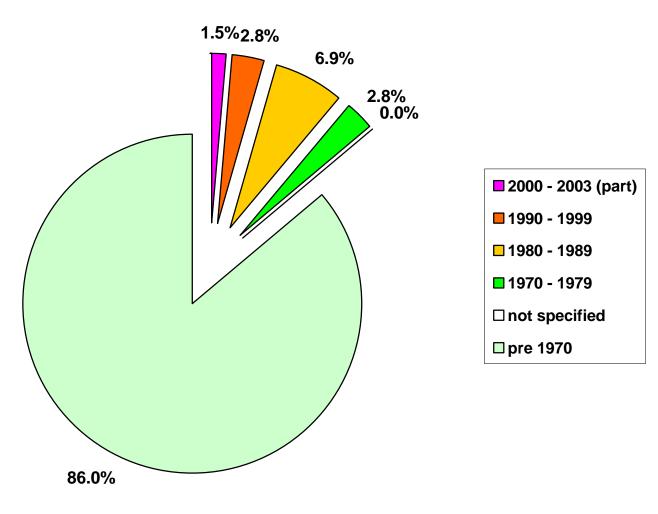
Year Built, Single Family Housing

- 2000 2003 (part)1990 1999
- 1980 1989
- 1970 1979
- 1969 or earlier

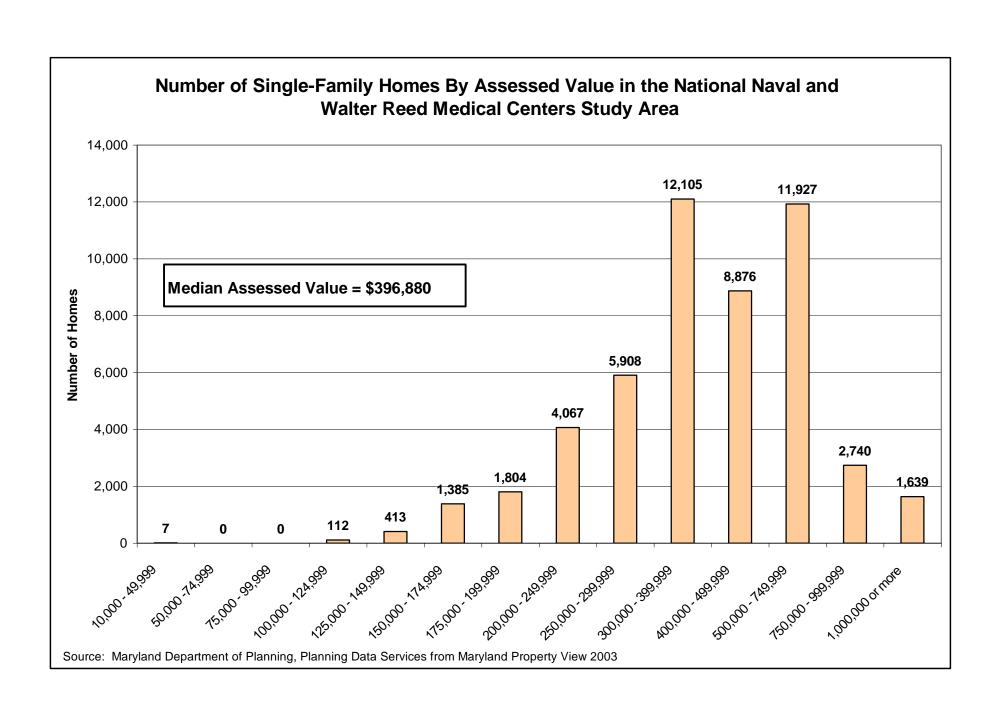


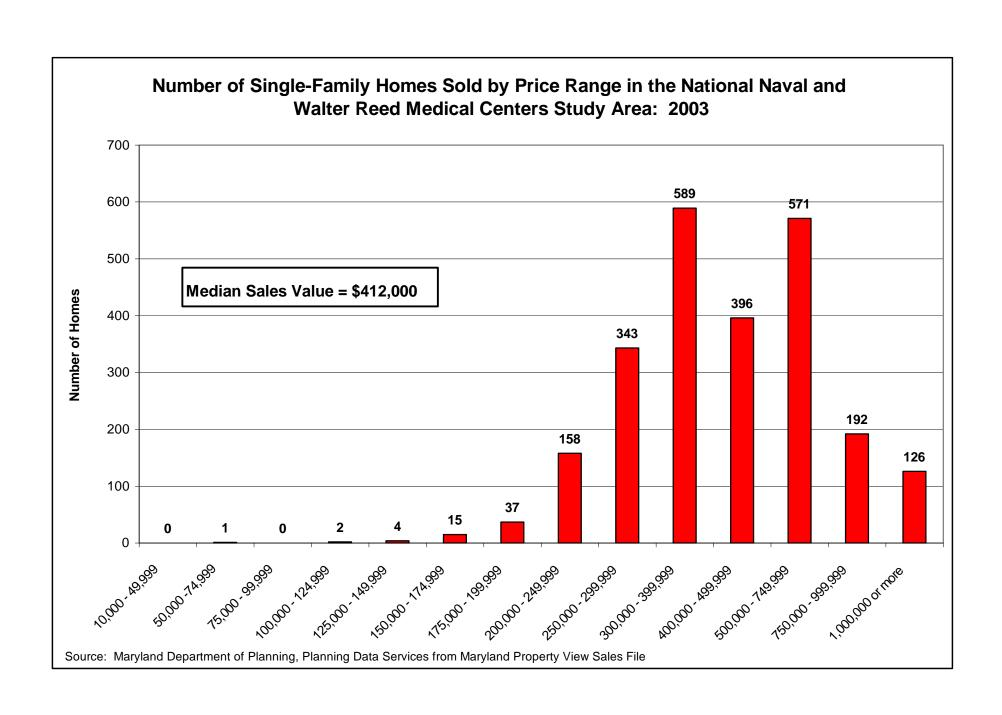




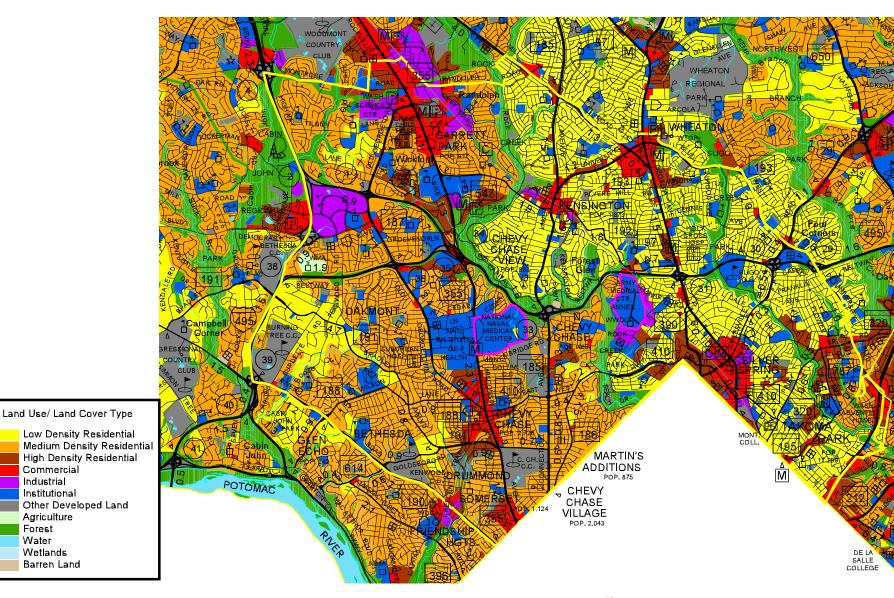


Source: Maryland Department of Planning, Planning Data Services from Maryland Property View 2003





National Naval & Walter Reed Medical Centers - 2002 Land Use/ Land







Commercial Industrial

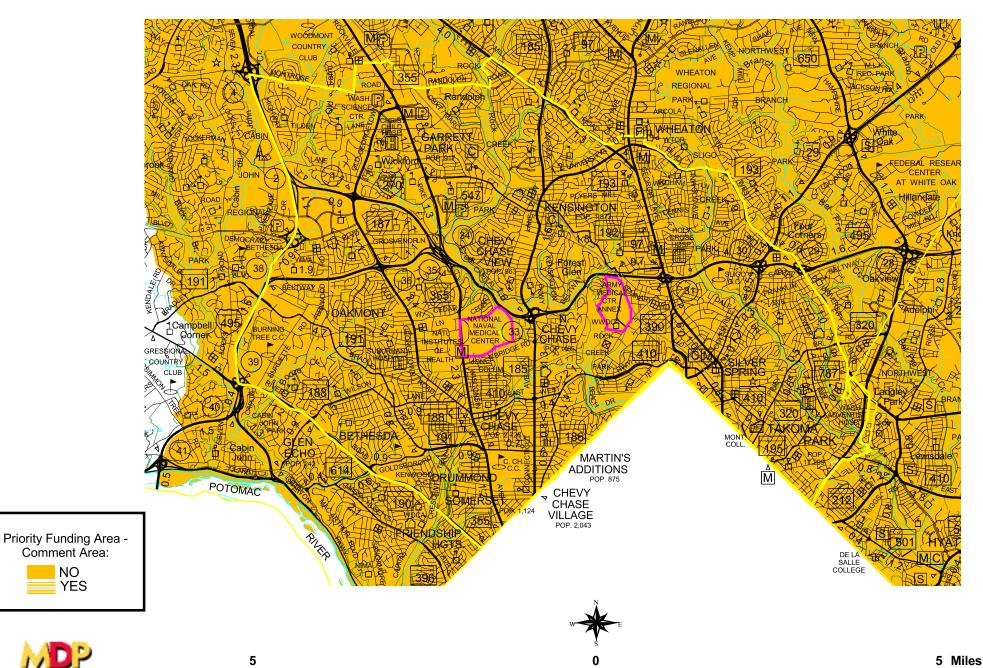
Institutional

Agriculture

Barren Land

Forest Water Wetlands

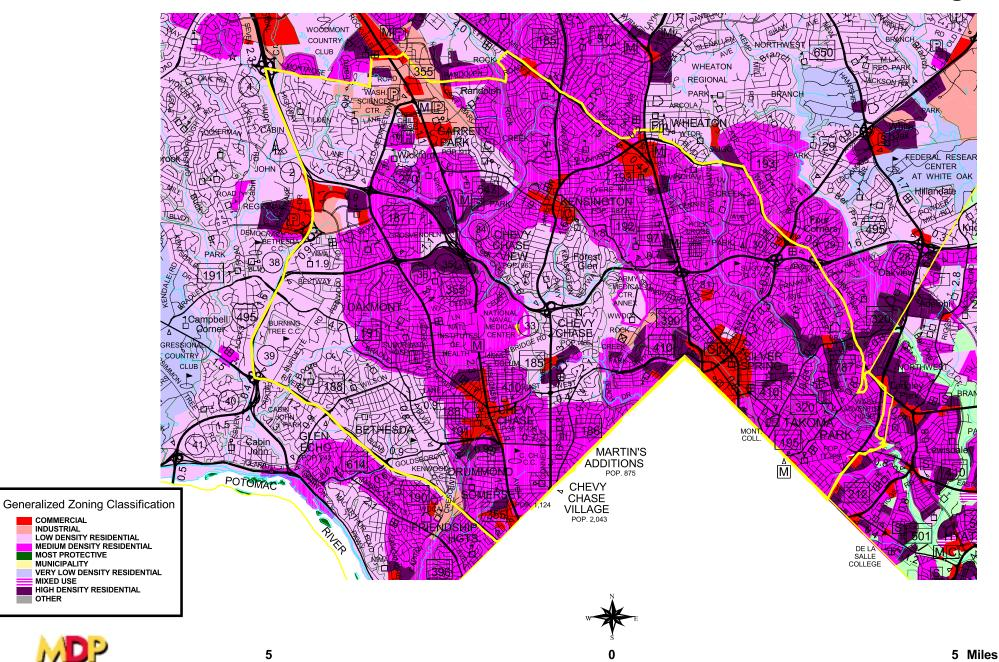
National Naval & Walter Reed Medical Centers - Priority Funding Area



Comment Area:

NO YES

National Naval & Walter Reed Medical Centers - Generalized Zoning

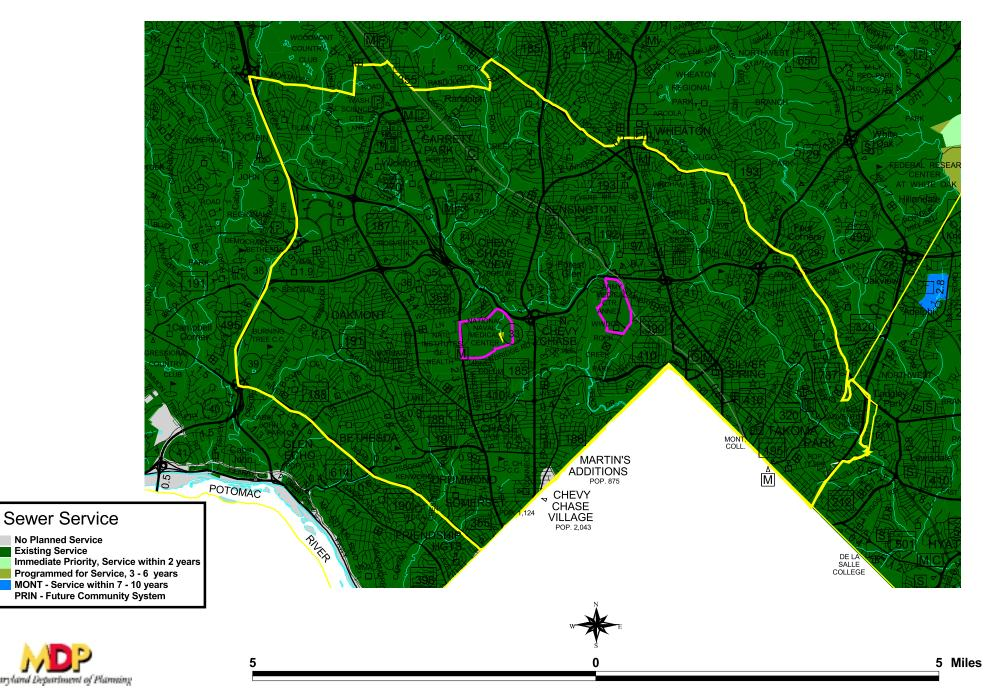


COMMERCIAL INDUSTRIAL

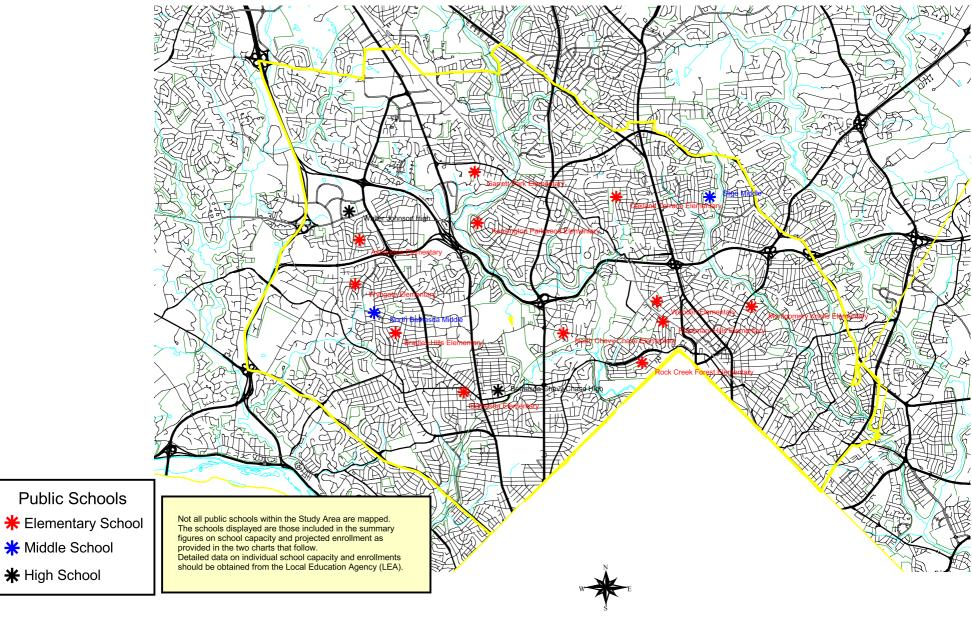
MIXED USE

MOST PROTECTIVE

National Naval & Walter Reed Medical Centers - Sewer Service



National Naval & Walter Reed Medical Centers - Public Schools



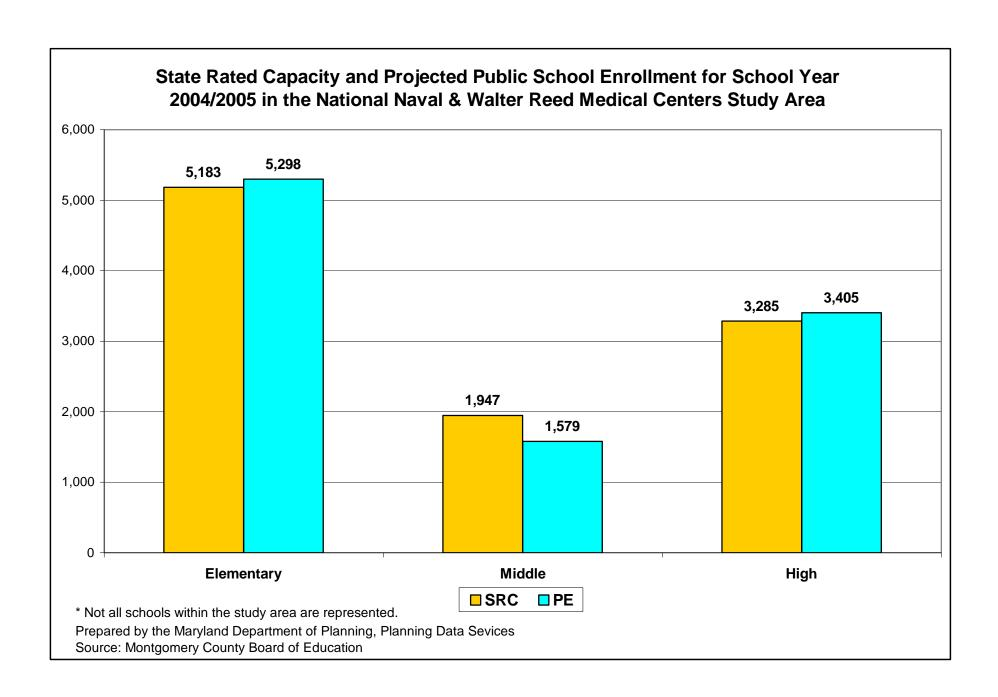


Public Schools

***** Middle School

* High School

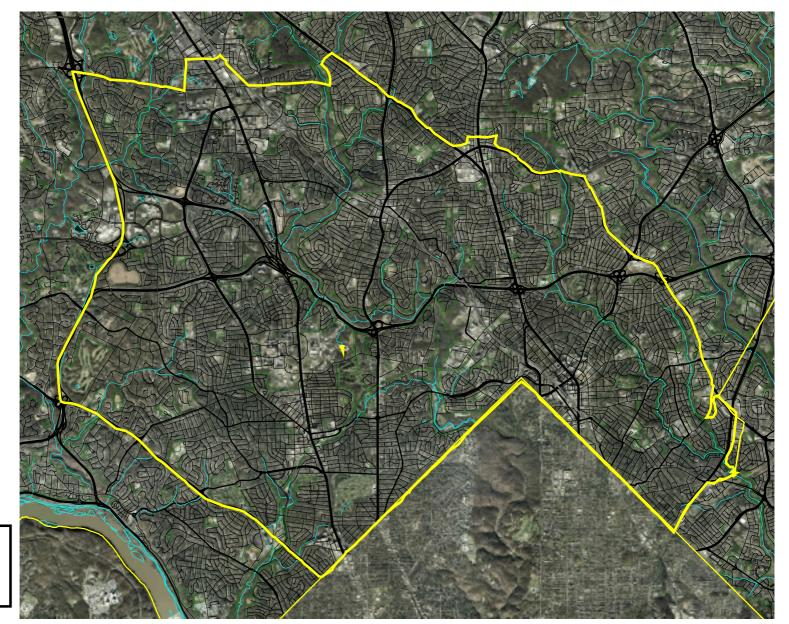
5 Miles



Demographic Characteristics of Persons Living in the

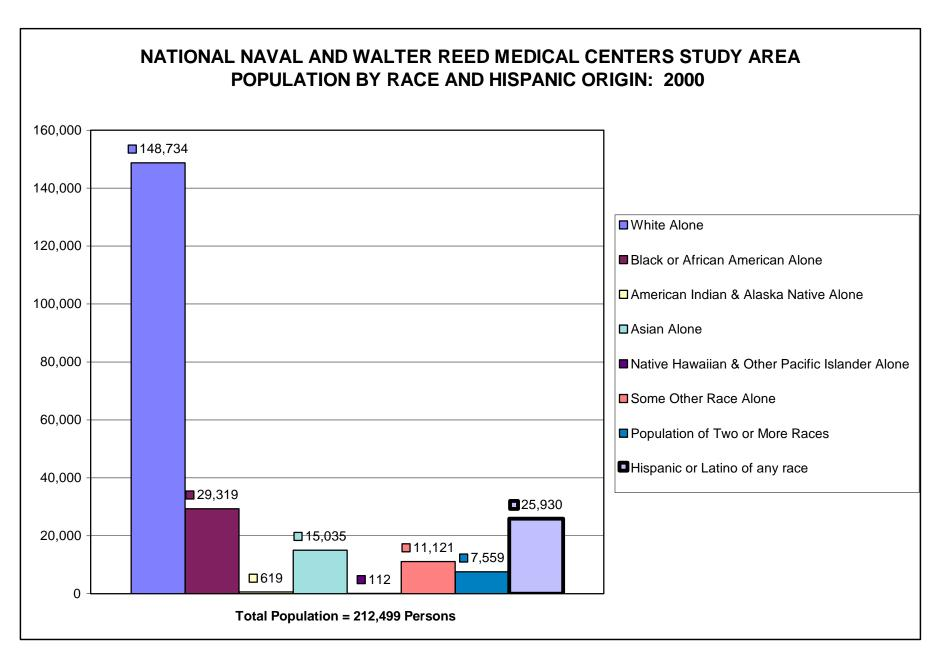
National Naval & Walter Reed Medical Centers
Study Area

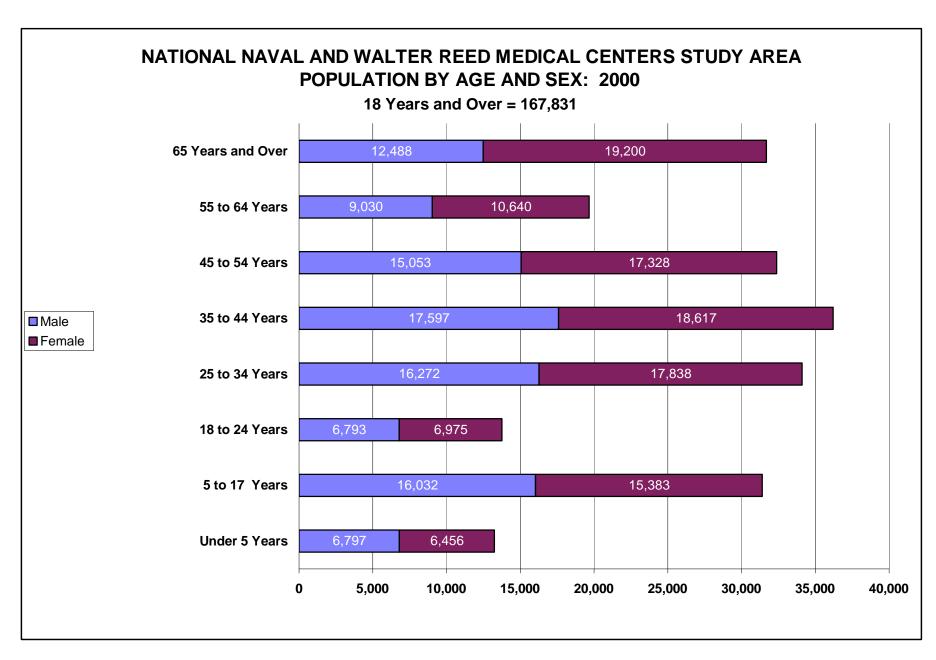
Reference Map - National Naval & Walter Reed Medical Centers Census 2000 - Demographic Characteristics by Place of Residence

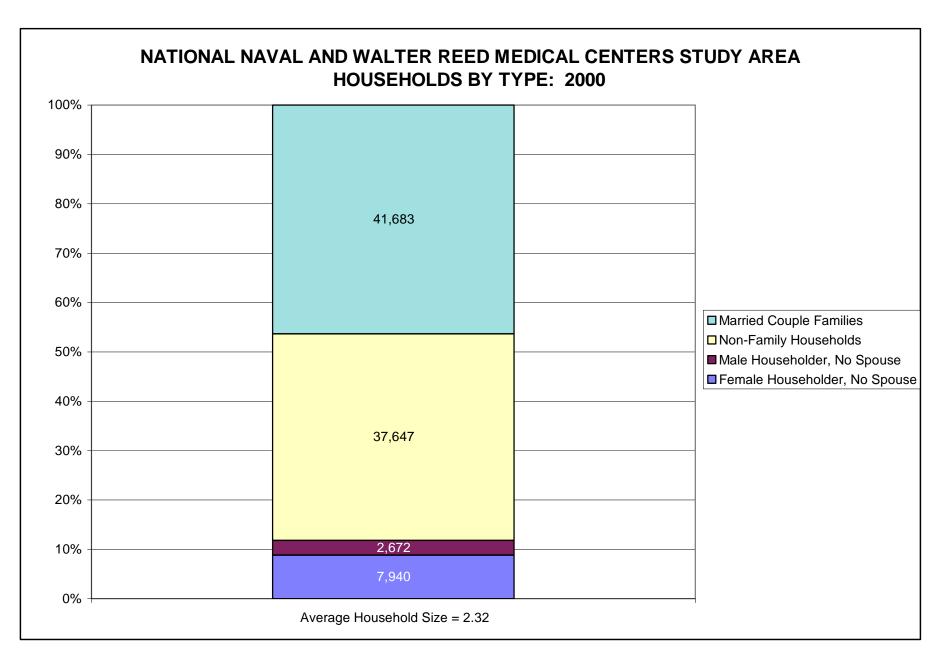


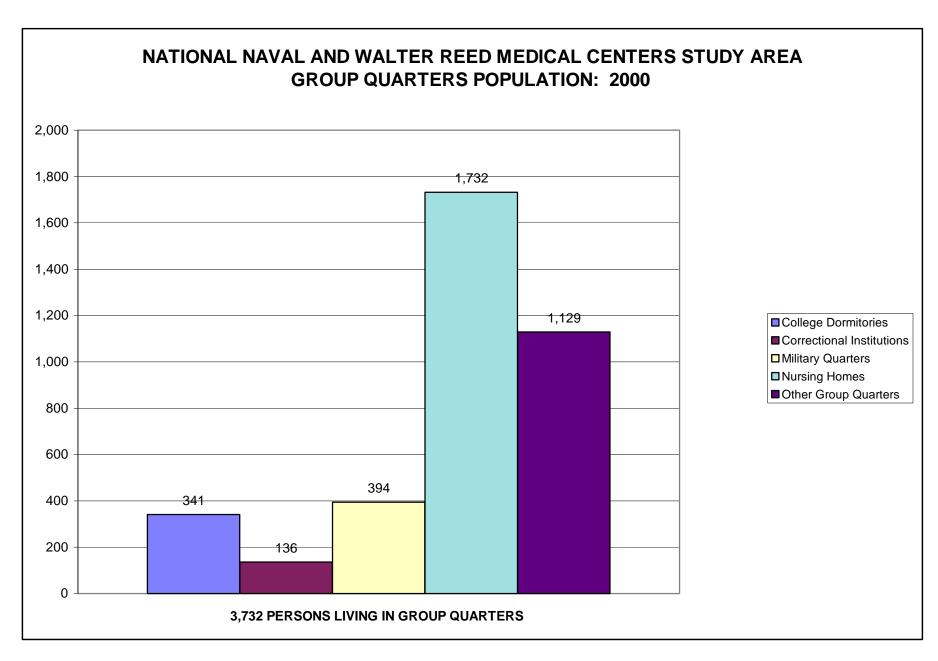
Study Area

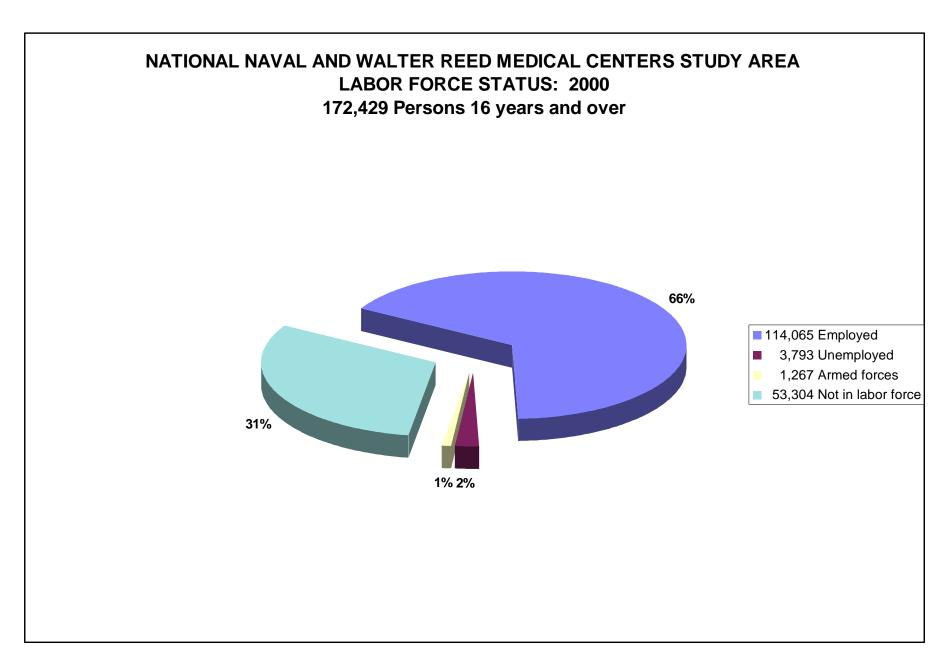


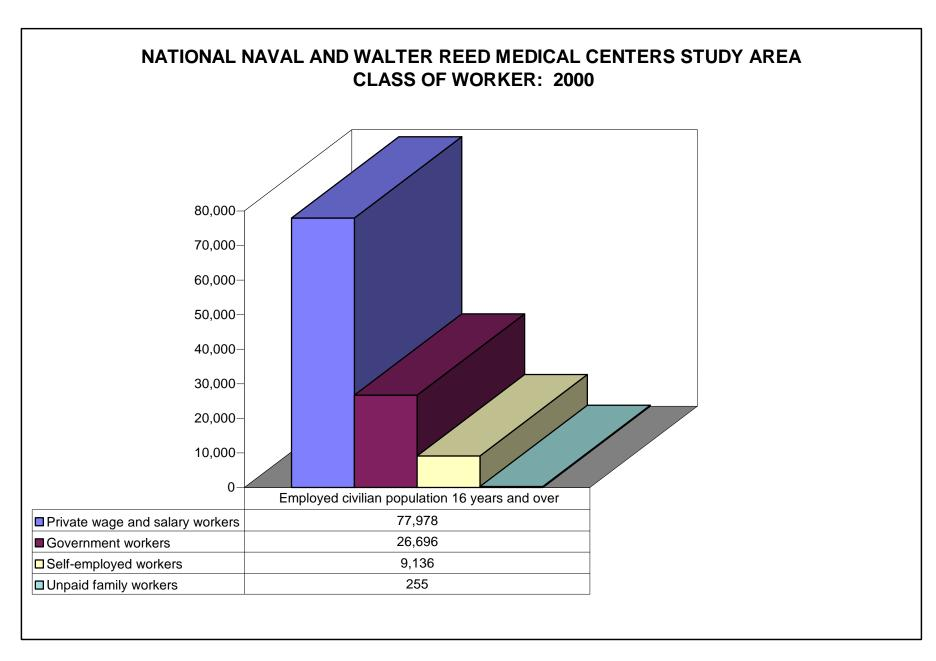


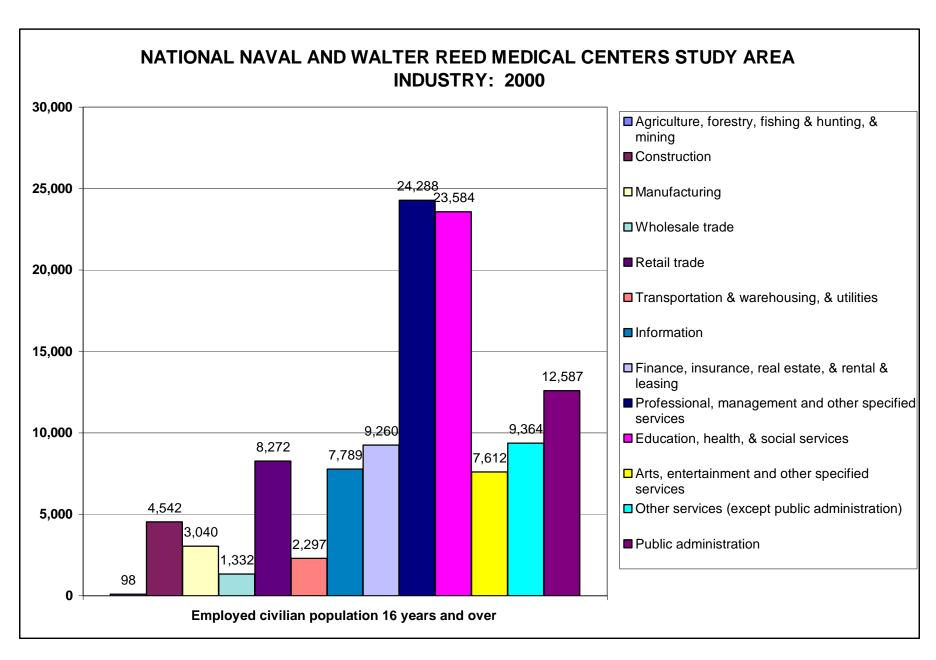


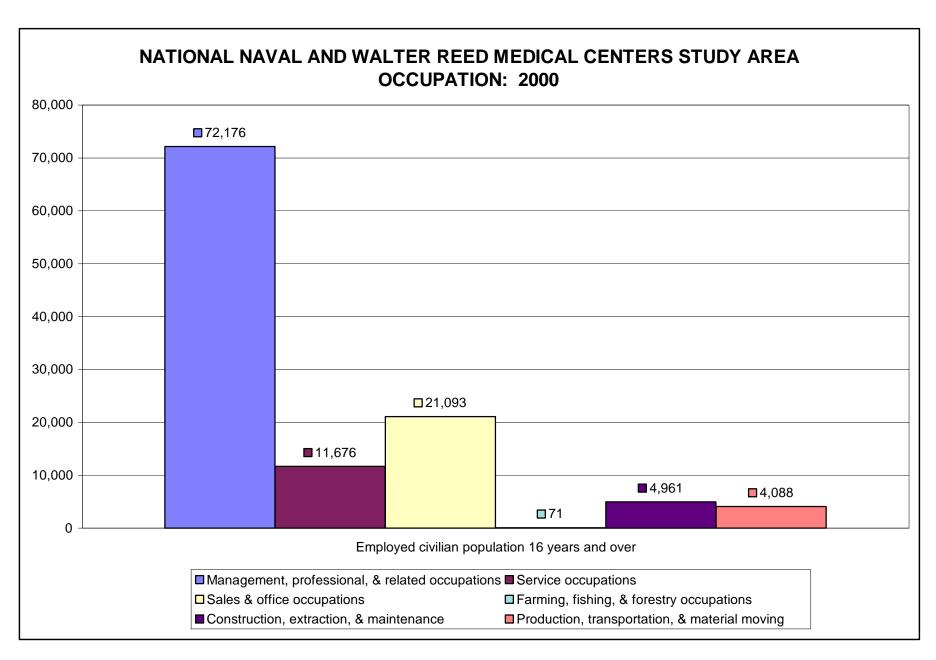


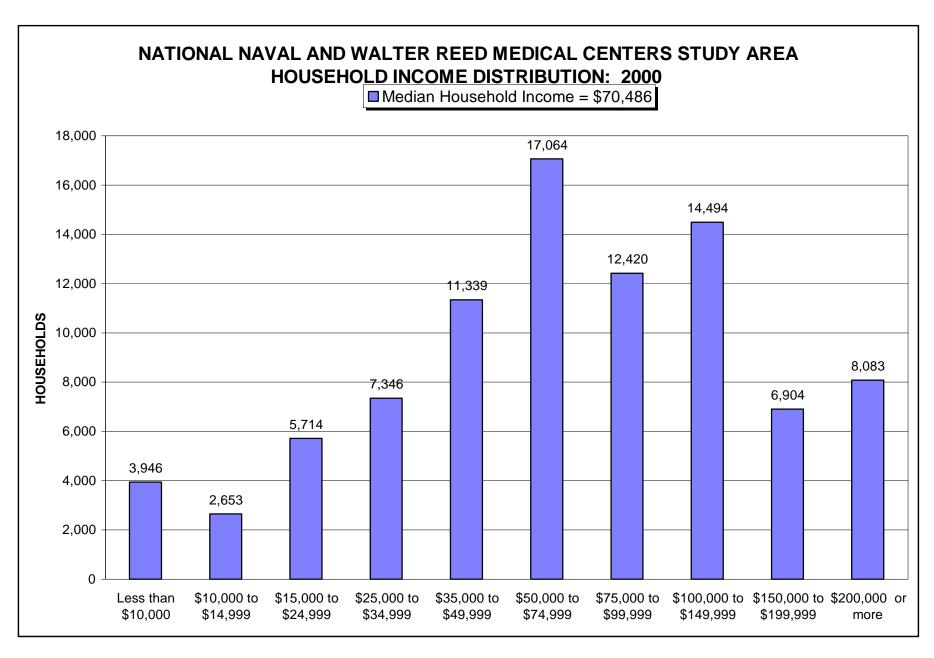


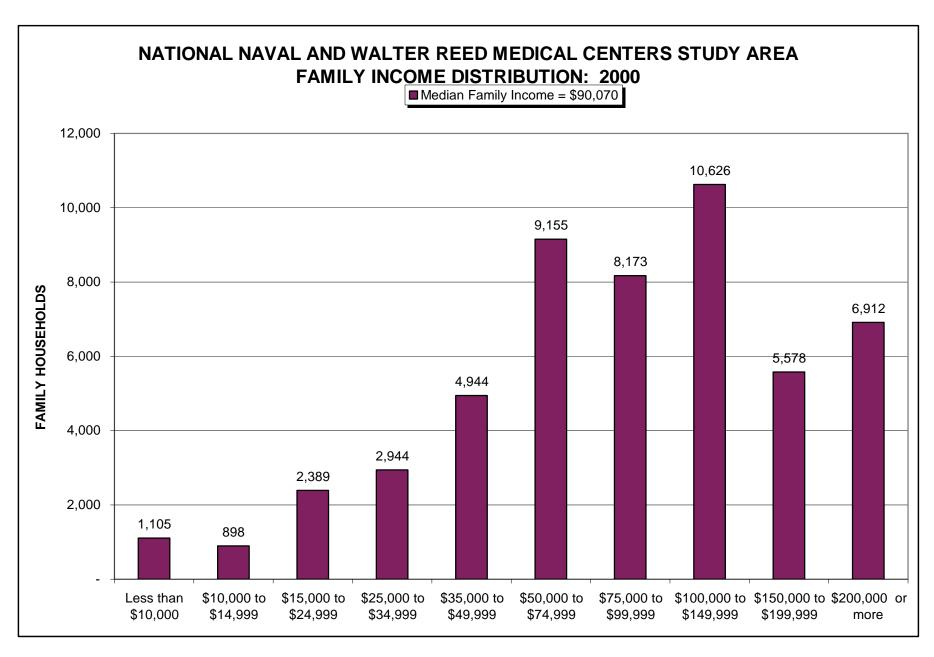


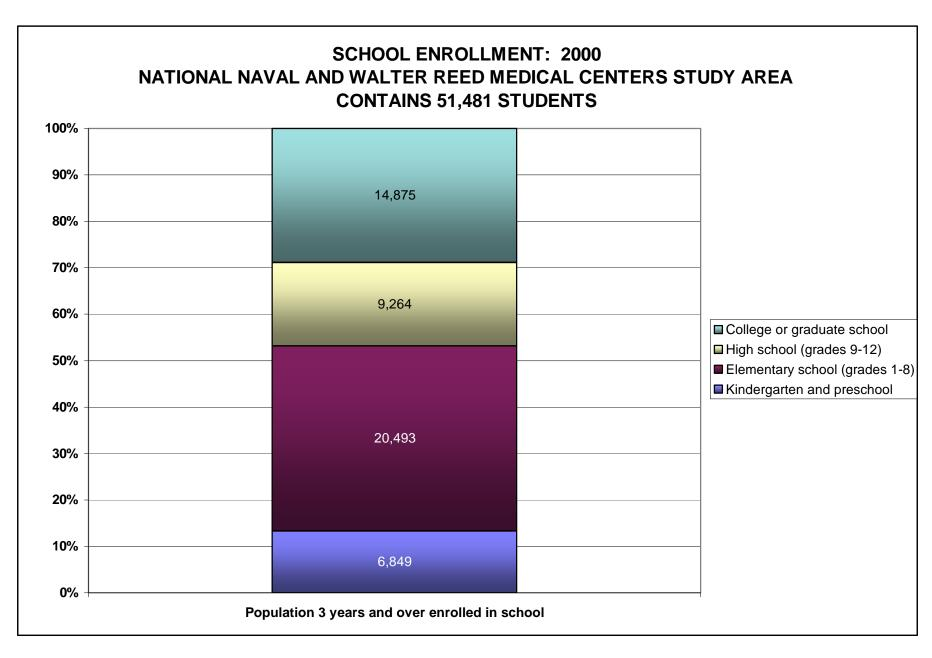


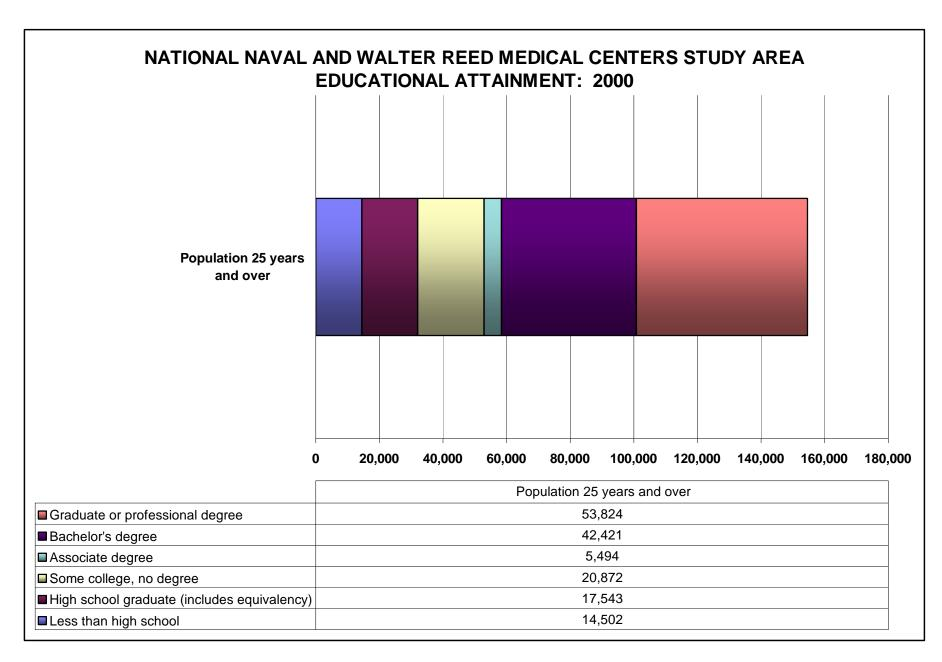


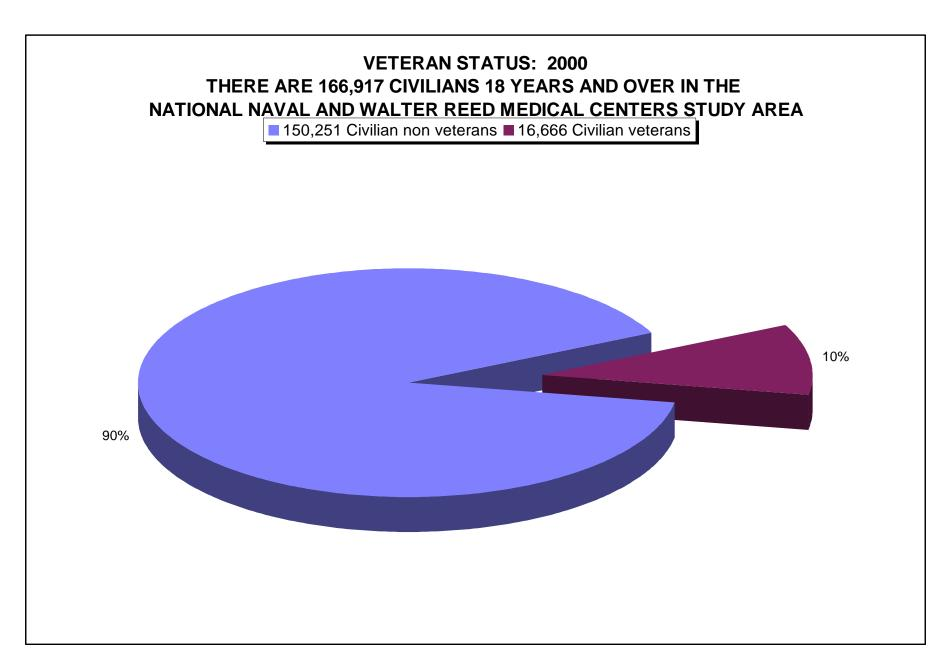


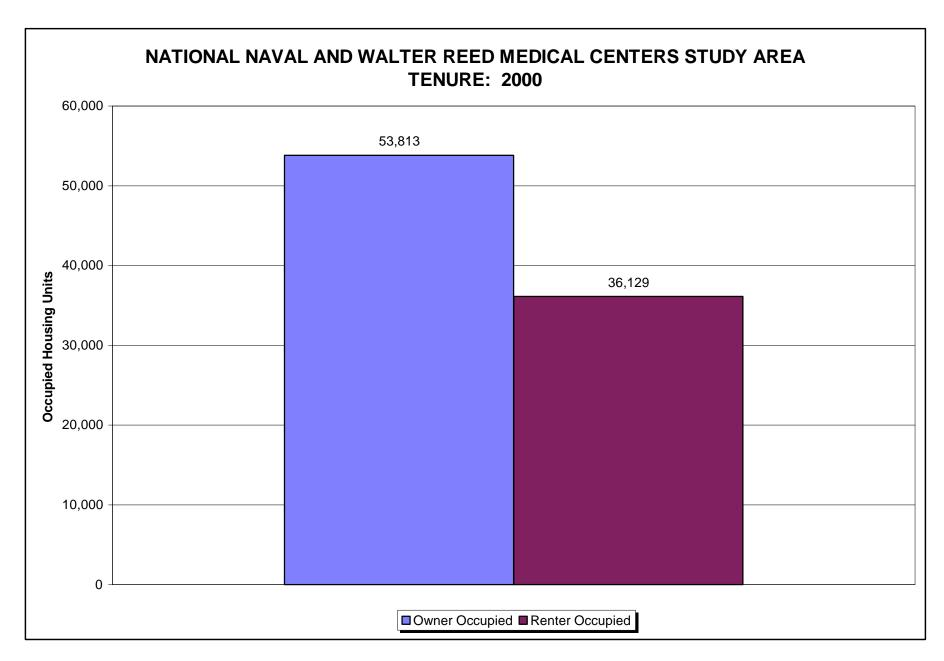


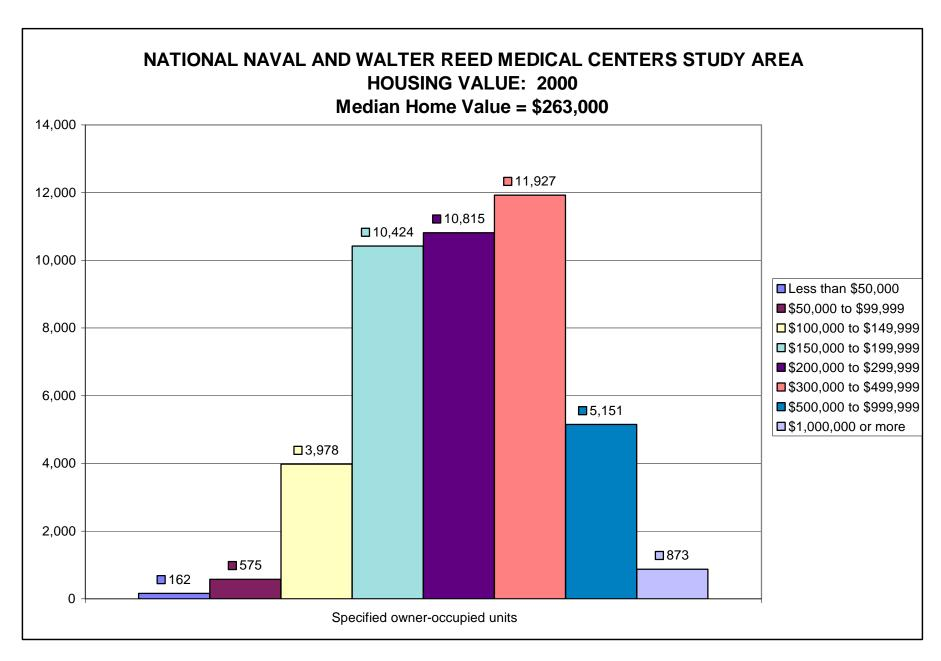


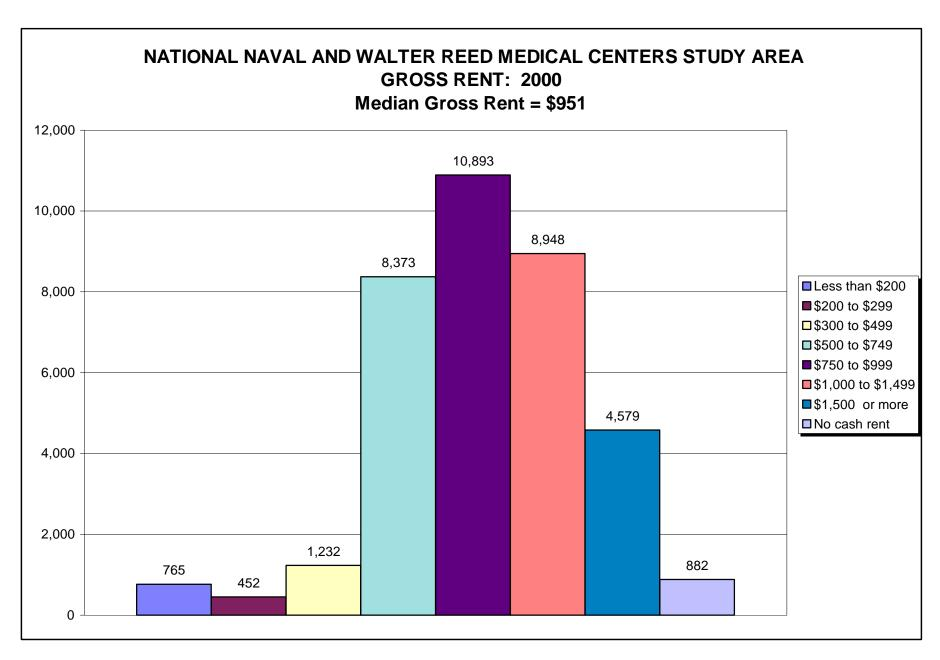


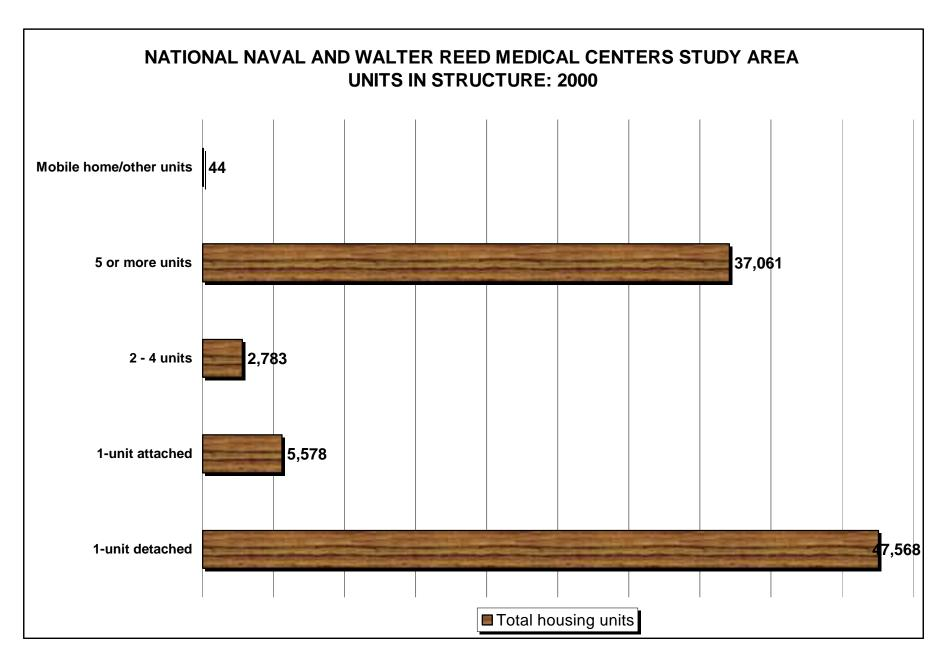


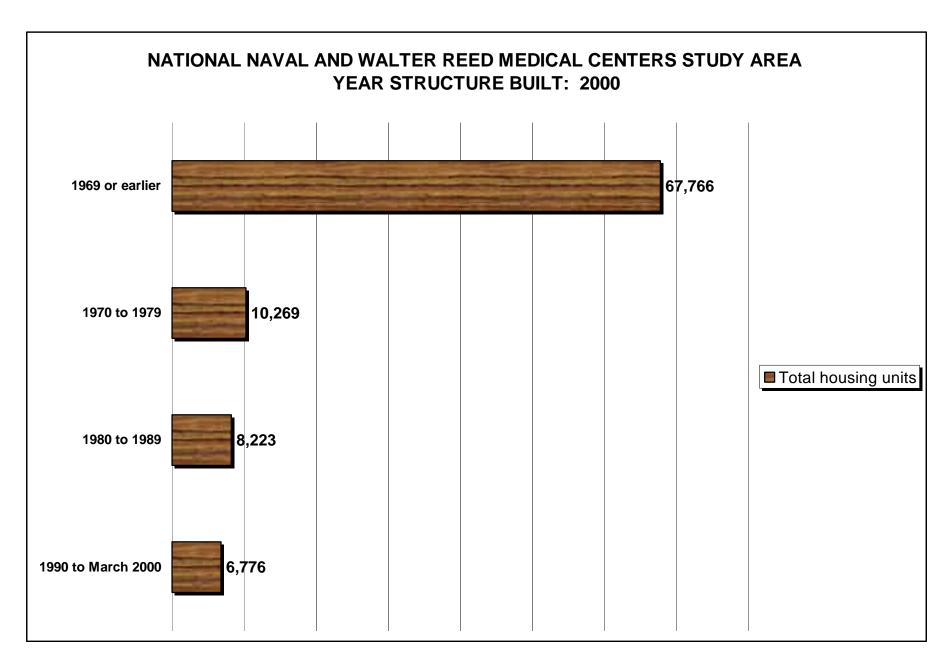










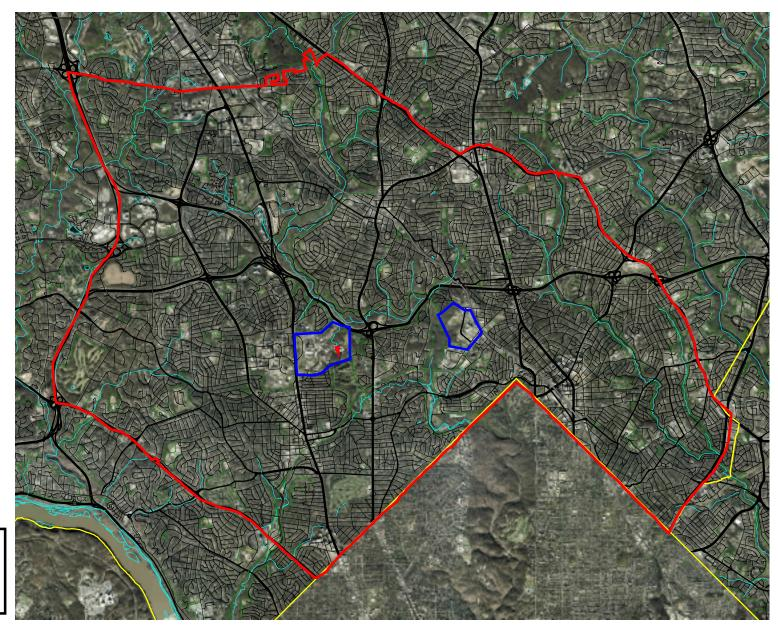


Prepared by the MD Department of Planning, Planning Data Services. Source: U. S. Department of Commerce, Bureau of the Census.

Characteristics of Persons Working in the

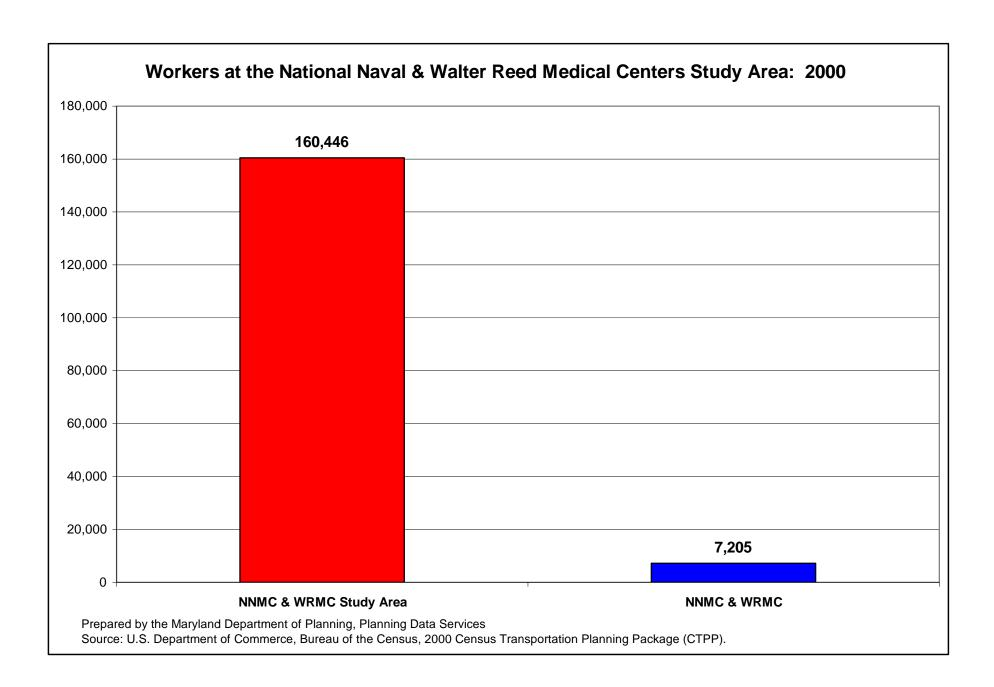
National Naval & Walter Reed Medical Centers Study Area

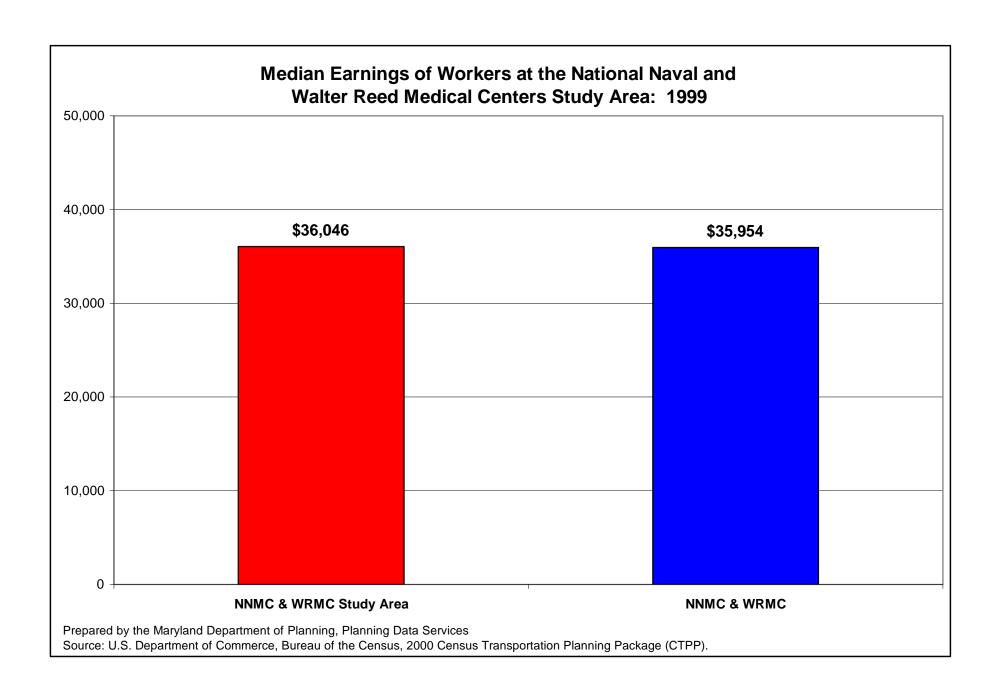
Reference Map - National Naval & Walter Reed Medical Centers Census 2000, Workers by Place of Work

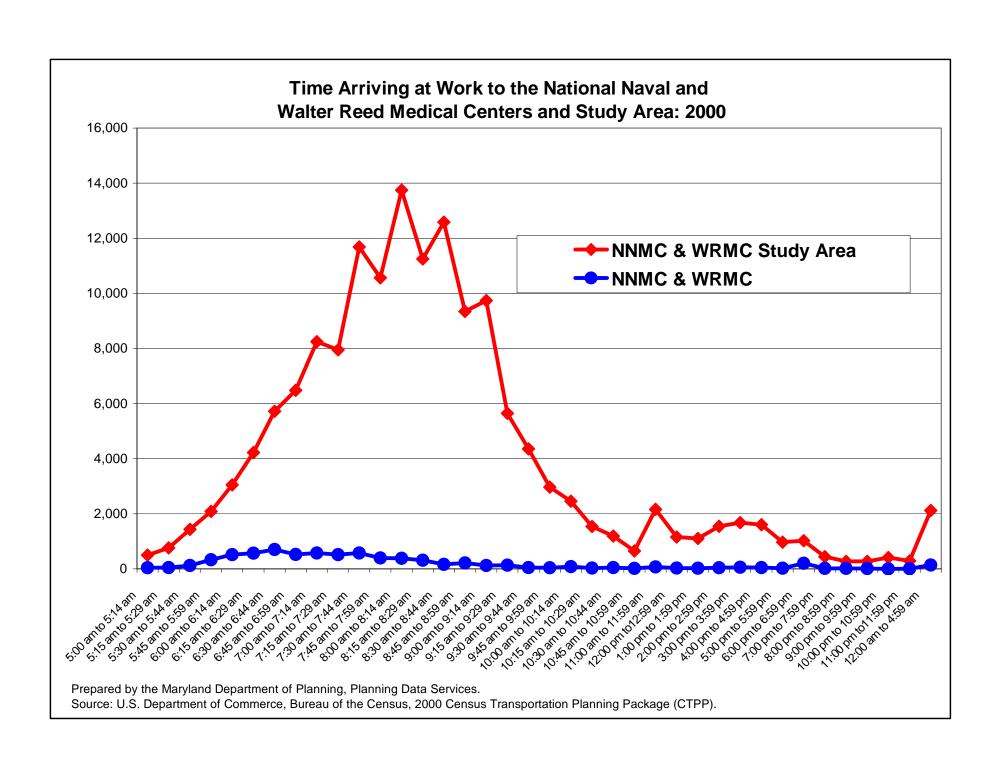


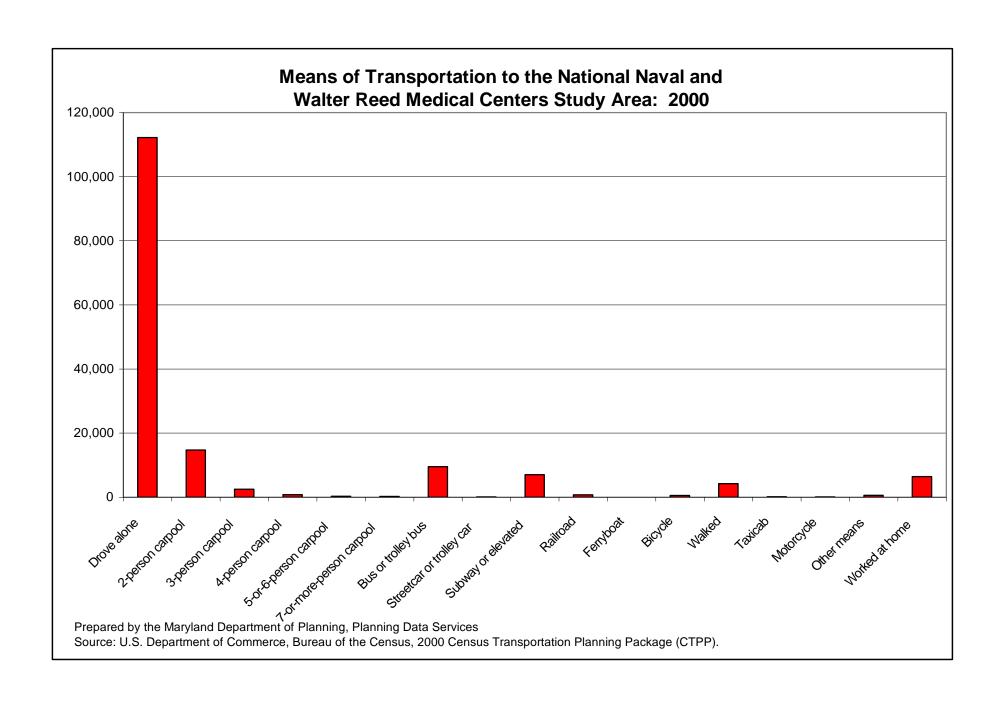


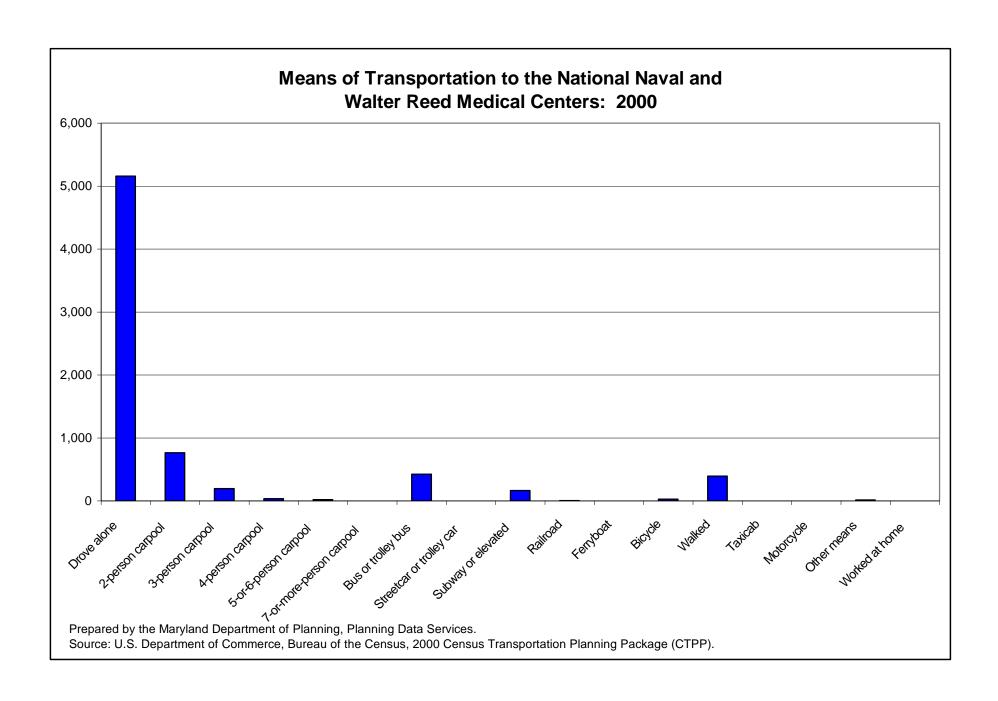


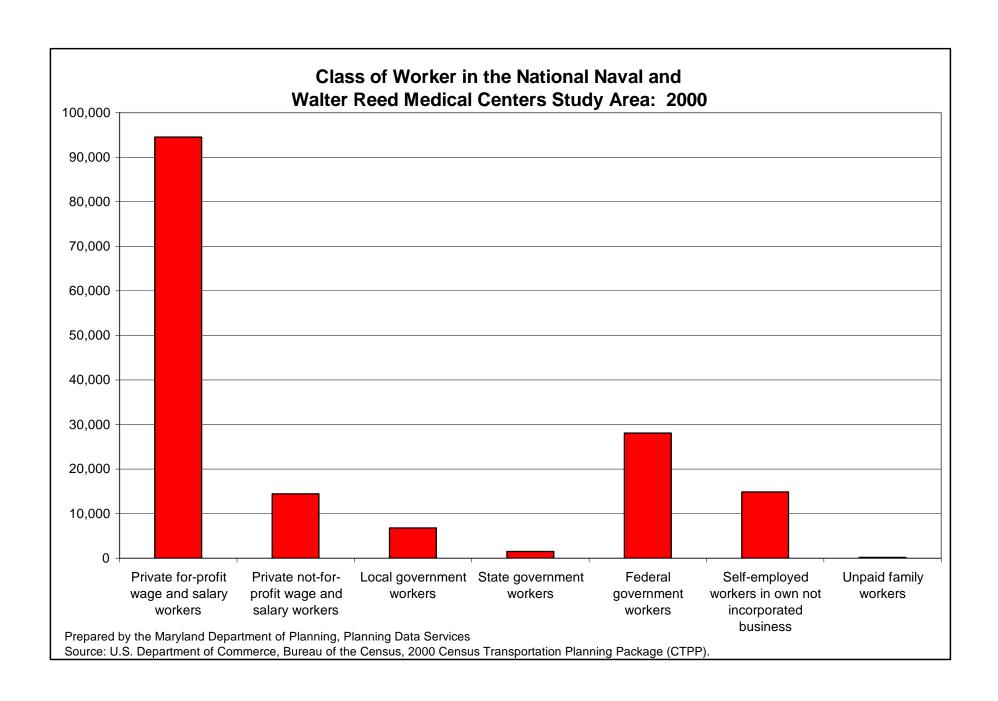


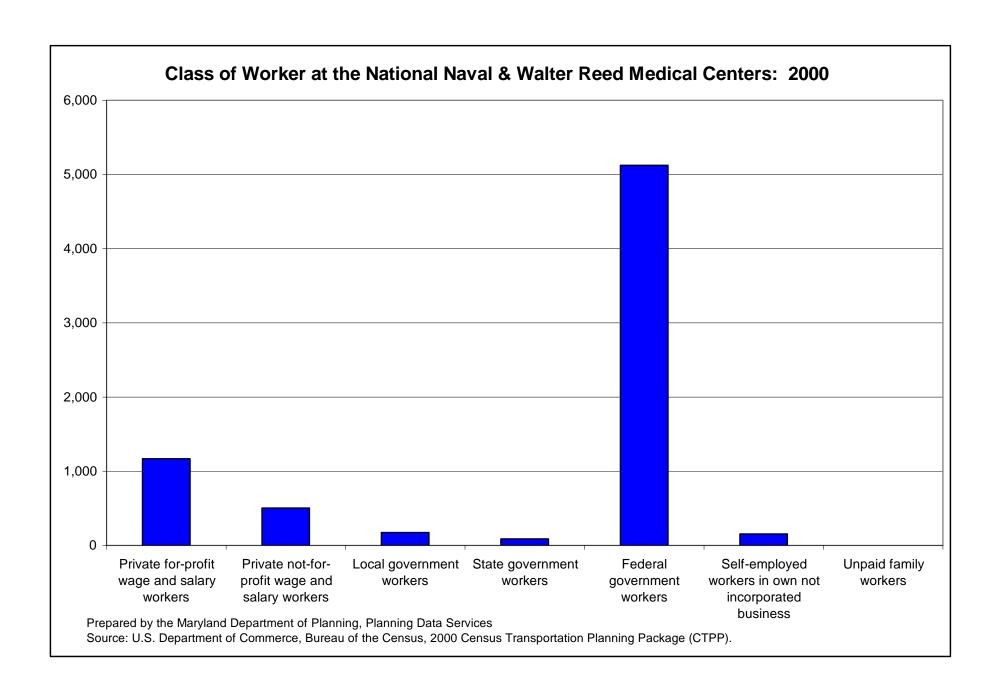


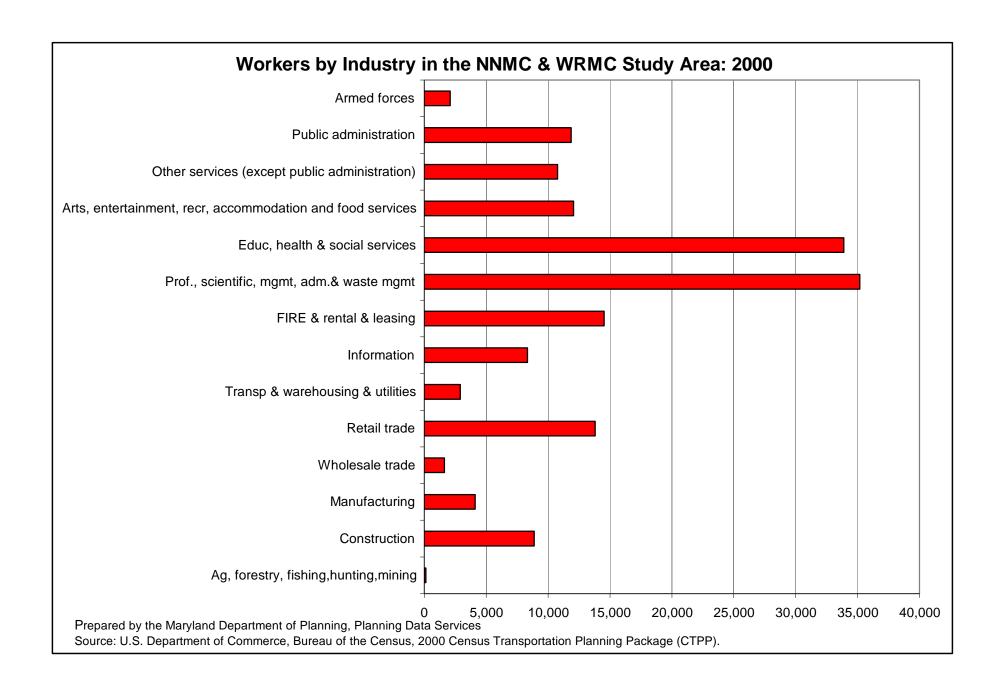


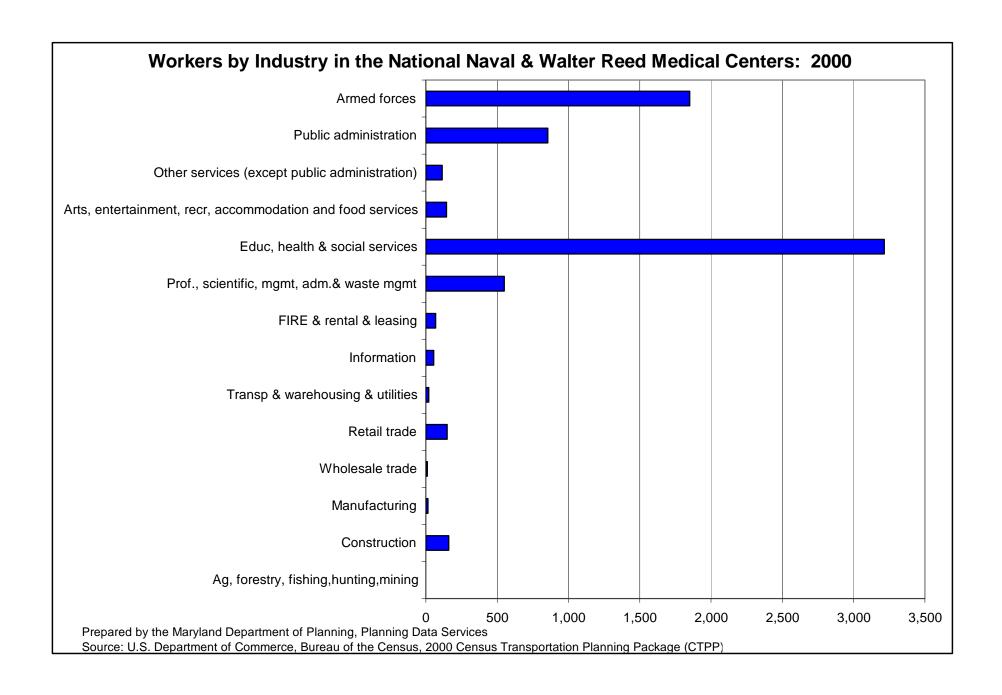


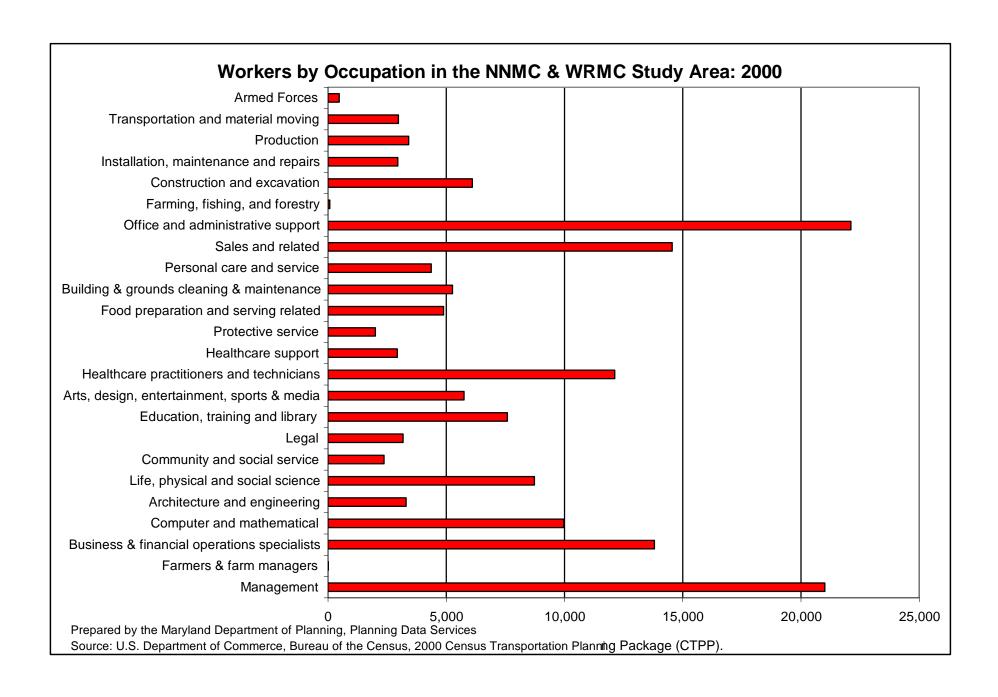


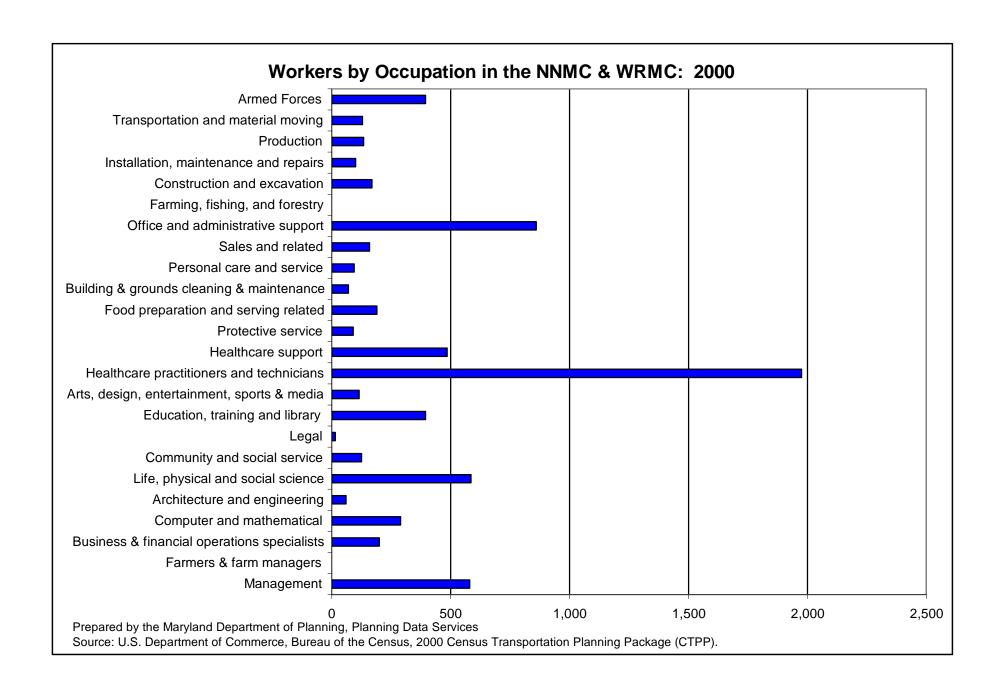








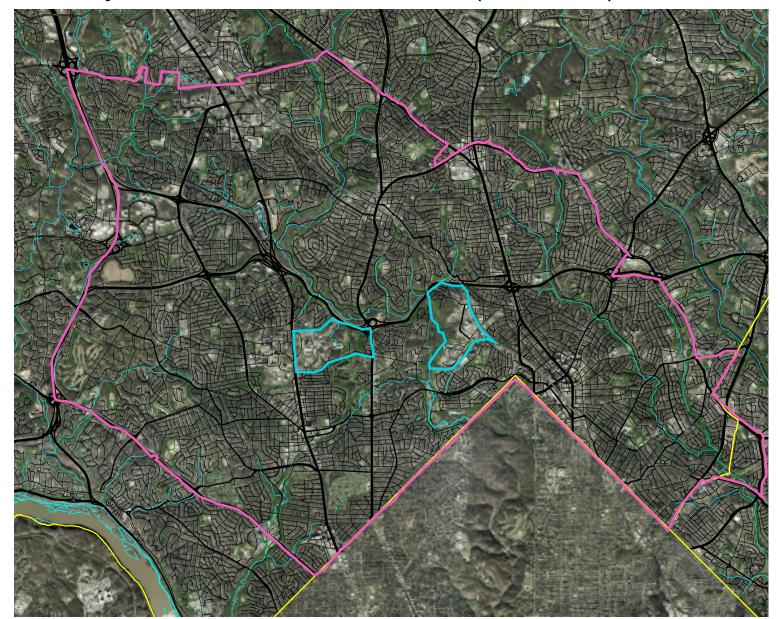




Projections of Persons, Households and Jobs in the

National Naval & Walter Reed Medical Centers Study Area

Reference Map - National Naval & Walter Reed Medical Centers Projections of Persons, Households & Jobs (Place of Work), 2000 - 2025



Study Area
Base Area



5 Miles

