

Supporting Maryland's Military Communities



Military installation Study Areas

Aberdeen Proving Grounds Andrews Air Force Base Army Research Lab, Adelphi Coast Guard Yard Fort Detrick Fort Meade Indian Head Naval Warfare Center Naval Surface Warfare Center, Carderock National Naval Medical Center* Patuxent Naval Air Station Walter Reed Medical Center*

> *combined into one study area because of locations

MDP Staff Contributors

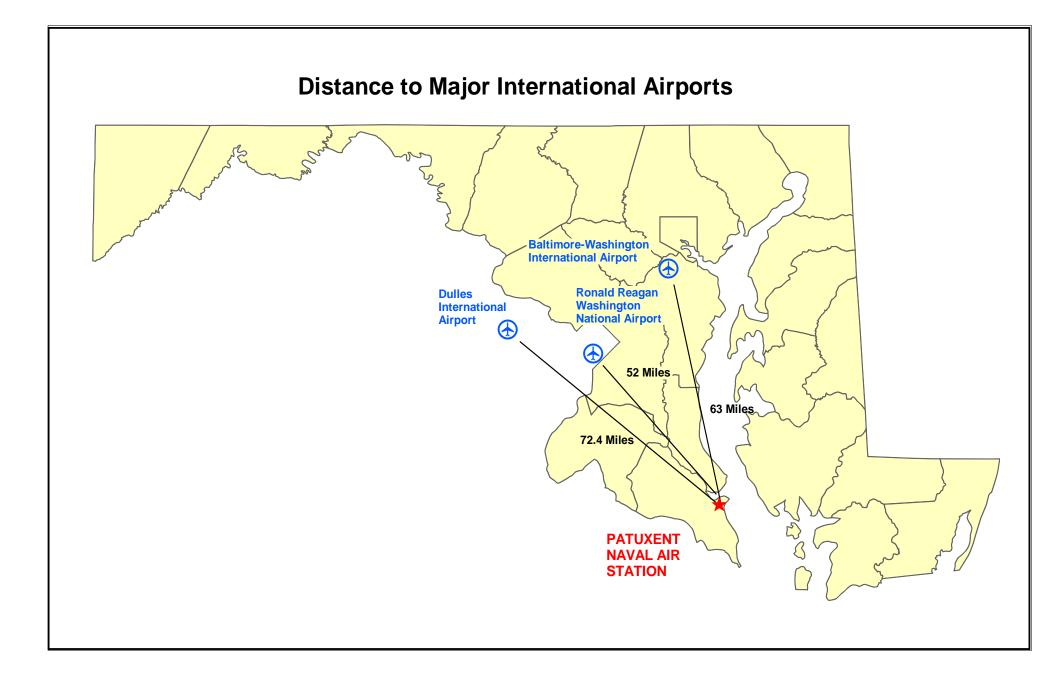
Aaron Tomarchio Mike Paone Mike Lettré Mark Goldstein Jesse Ash Jane Traynham Tom Nasuta Melissa Appler Amy Chen Karen Maisenhalder Kate Ellis Mark Praetorius

Maryland Department of Planning

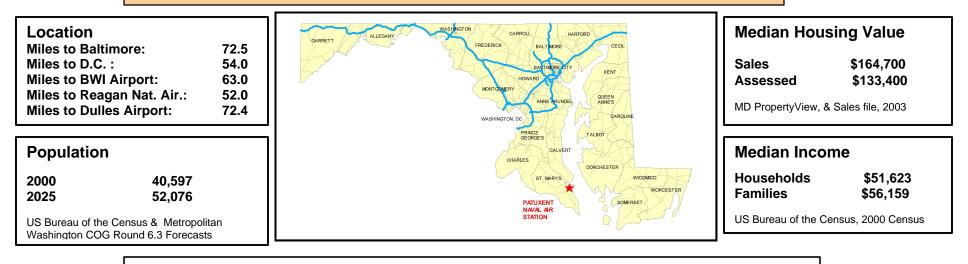
301 West Preston Street, Suite 1101 Baltimore, Maryland 21201 410-767-4500 Toll free: 1-877-767-6272 TTY Users: Maryland Relay www.mdp.state.md.us

Patuxent Naval Air Station Study Area





Patuxent Naval Air Station Study Area



Patuxent River Naval Air Station is located in St. Mary's County and is situated within the County's Lexington Park Development District. This area is served by public water and sewer. The surrounding land uses closest to the base include a mix of predominantly office and commercial, as well as some residential uses outside of the base Air Installation Compatible Use Zone. The State of Maryland's Smart Growth Act recognizes the base as an Employment Center and the base meets the requirements for Priority Funding Area designation.

Employment <u>Class of Worker (by place of work - 2000)</u>	
Total	11,999
Private Wage & Salary	6,077
Local government workers	609
State government workers	319
Federal government workers	4,082
Self employed & unpaid family worker	907

US Bureau of the Census, Census Transportation Planning Package, 2000

Workers by Industry (by place of work - 2000)	
Total	11,999
Public administration	3,063
Prof., scientific, mgmt, adm.& waste mgmt	1,859
Educ, health & social services	1,657
Arts, entertain., recr, accommodation & food serv.	1,000
Construction	934
Retail trade	885
Armed forces	810
Other	1,777
US Bureau of the Census, Census Transportation Planning Package, 2000	

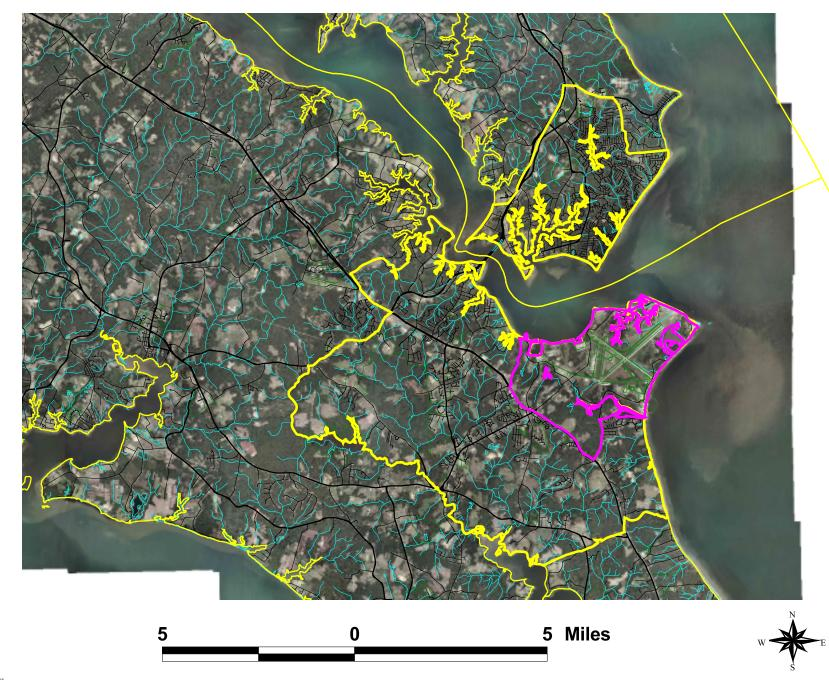
Prepared by Maryland Department of Planning, Planning Data Services, May 2004

Overview Maps, Housing and Schools:

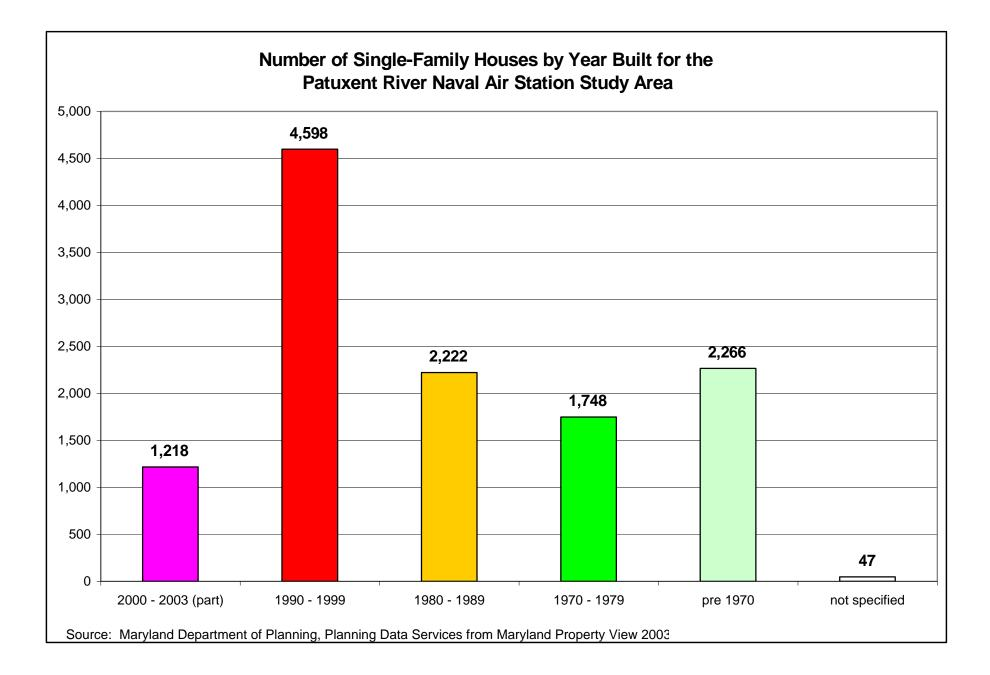
Aerial Imagery Year Built for Residential Single Family Units Housing Charts 2002 Land Use Priority Funding Area Generalized Zoning Sewer Service School Locations School Chart

> For the Patuxent Naval Air Station Study Area

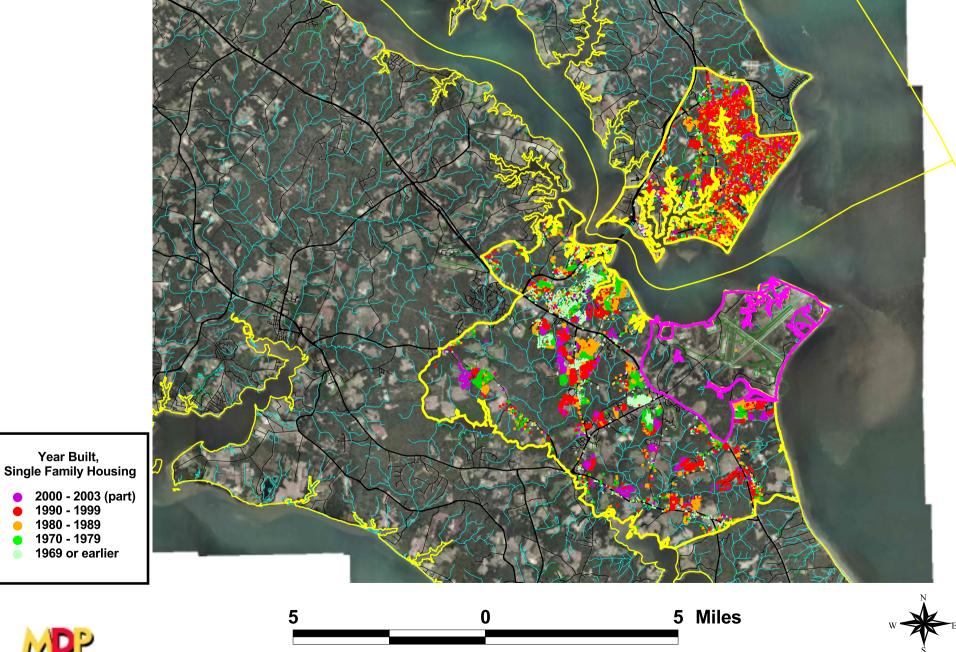
Patuxent Naval Air Station - Aerial Image 2002



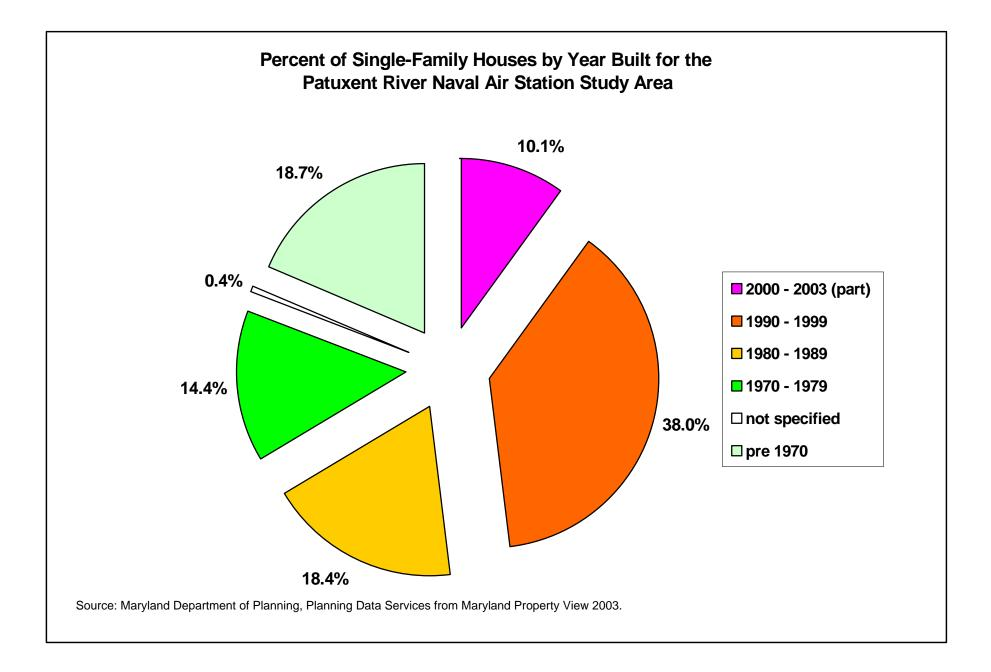


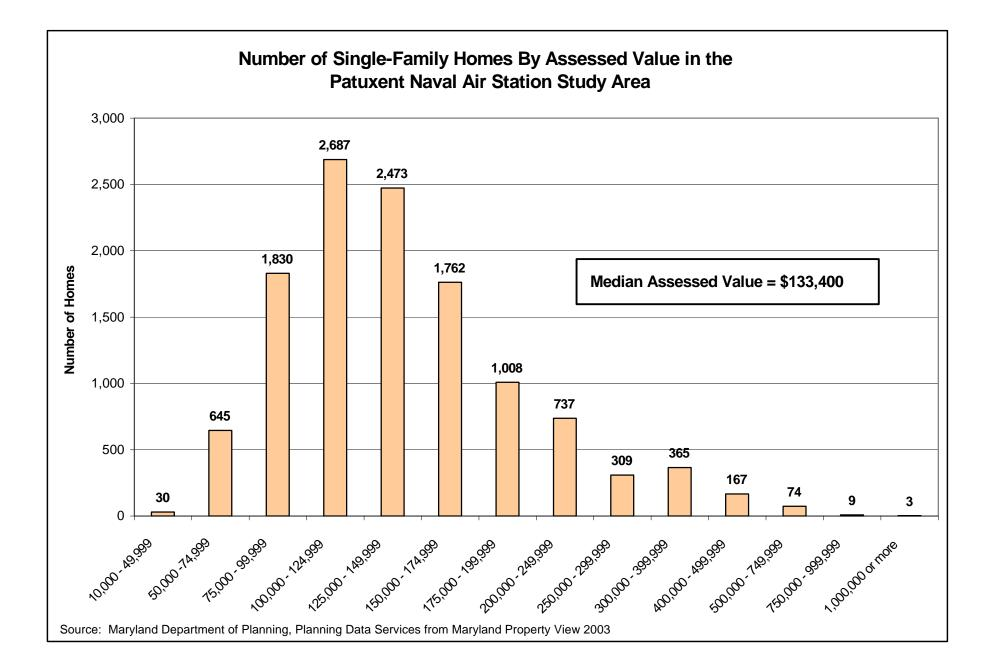


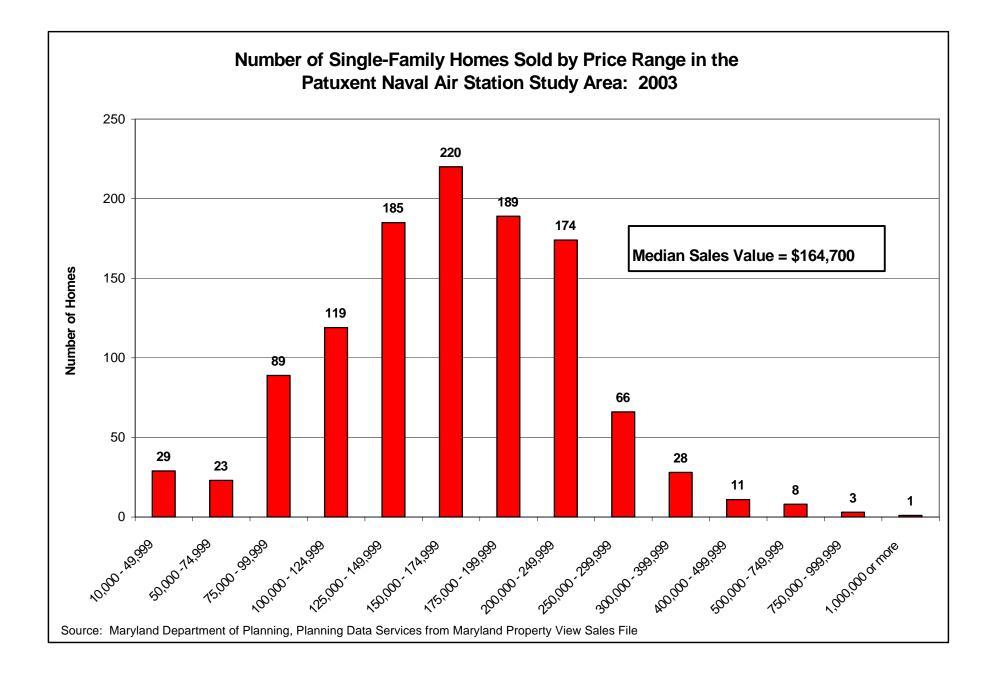
Patuxent Naval Air Station - Year Built, Single Family Housing, 2002 Aerial Image



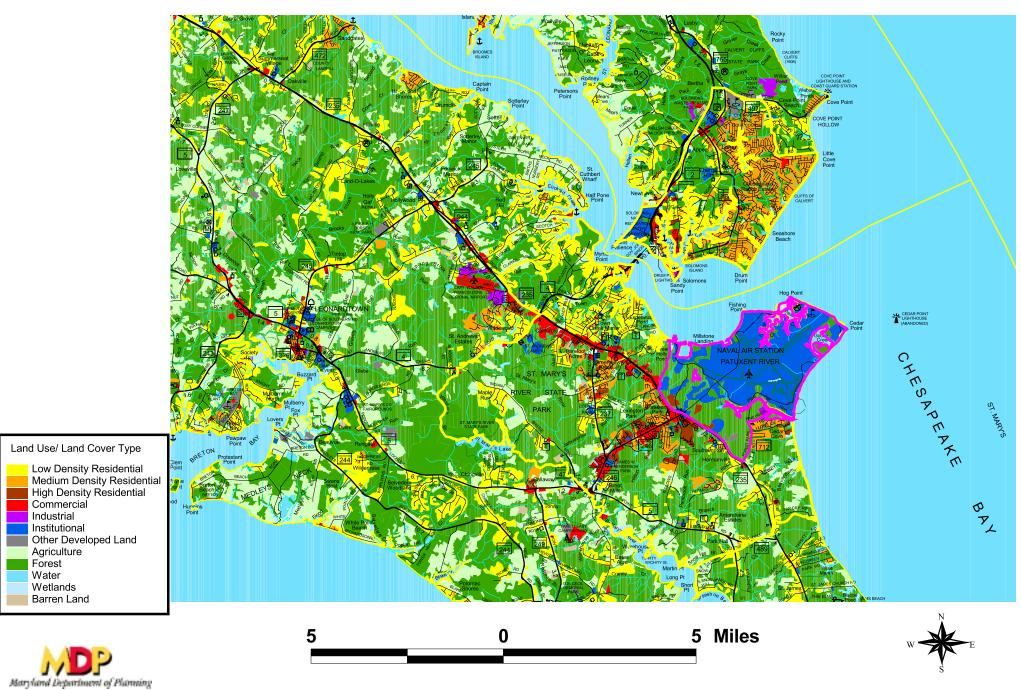
Maryland Department of Planning



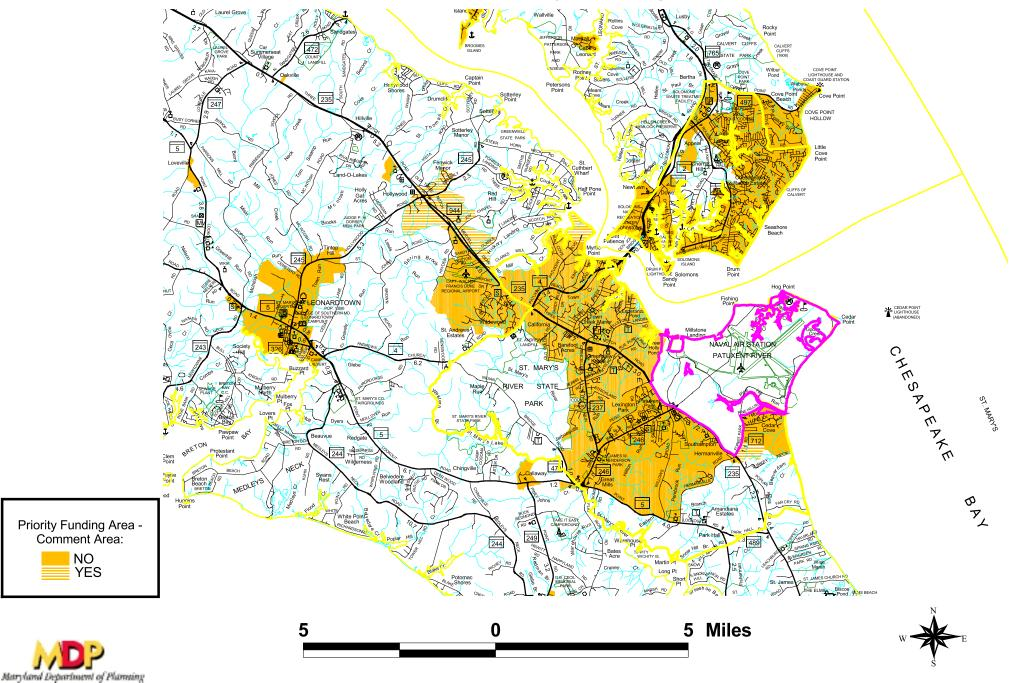




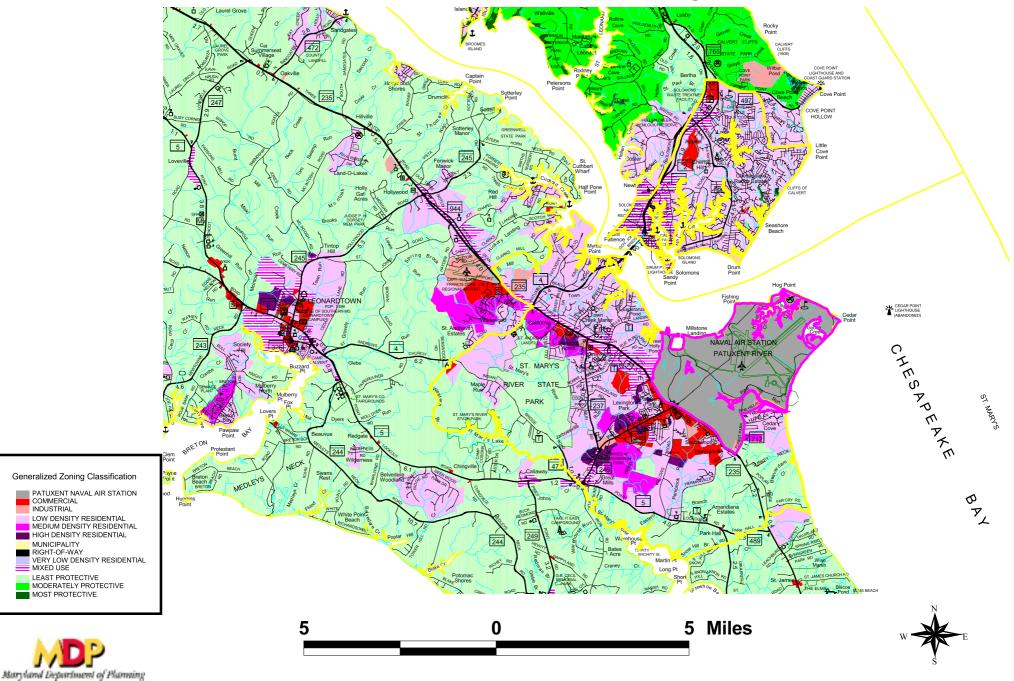
Patuxent Naval Air Station - 2002 Land Use/ Land Cover



Patuxent Naval Air Station - Priority Funding Area



Patuxent Naval Air Station - Generalized Zoning

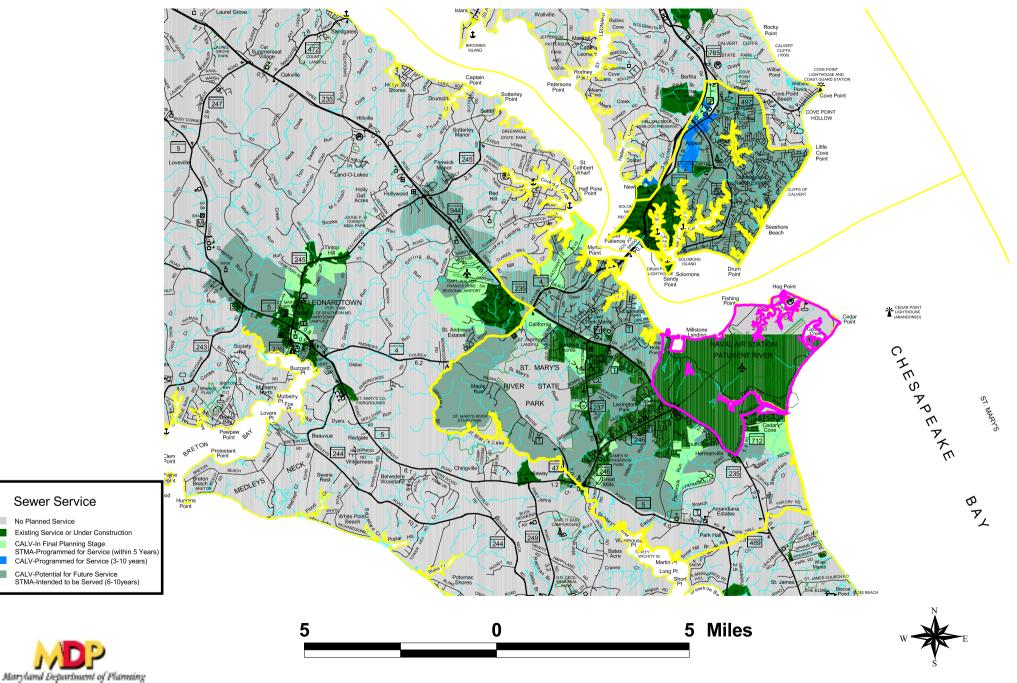


Patuxent Naval Air Station - Sewer Service

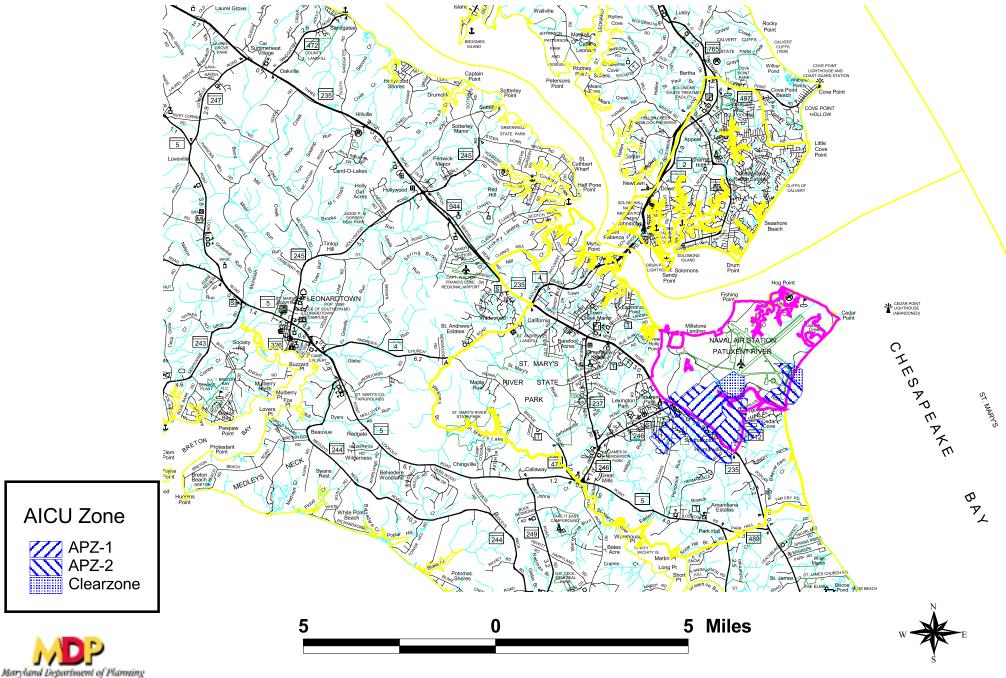
Sewer Service

CALV-In Final Planning Stage

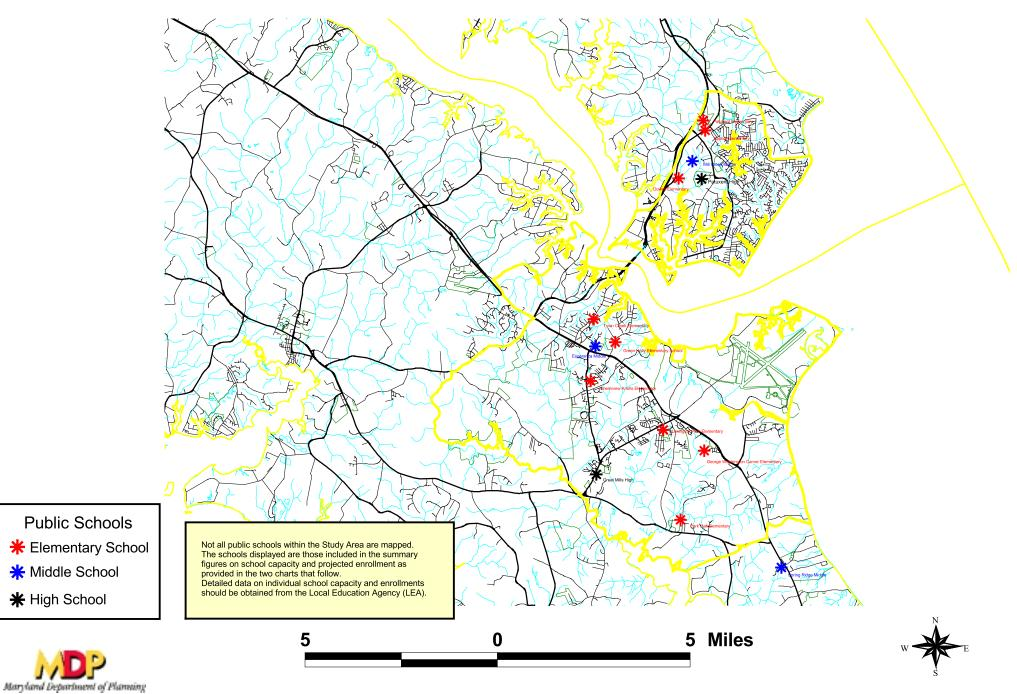
No Planned Service

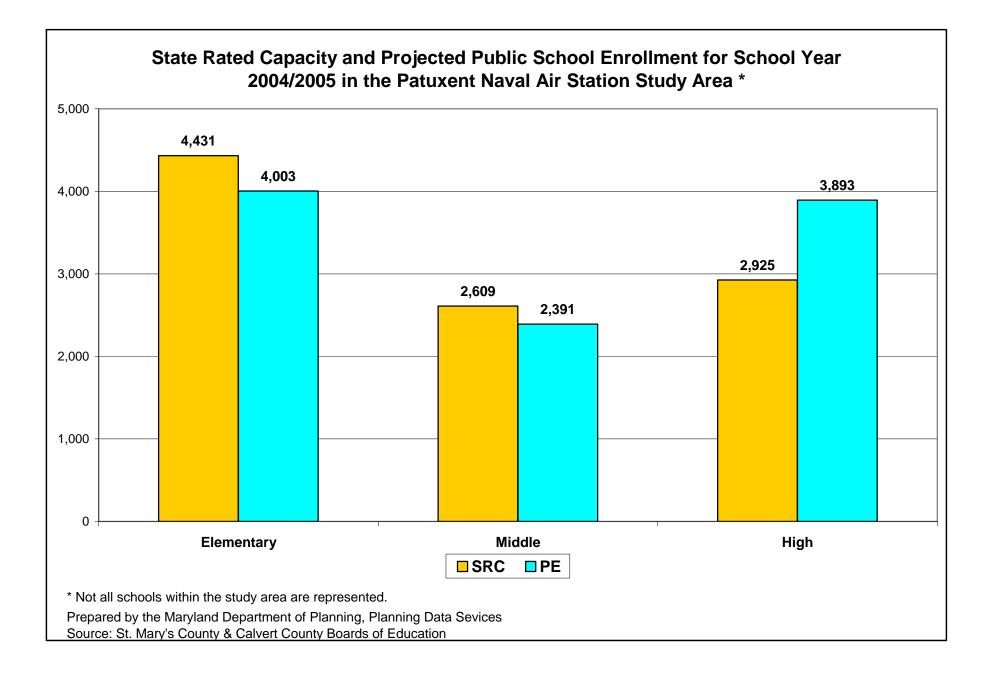


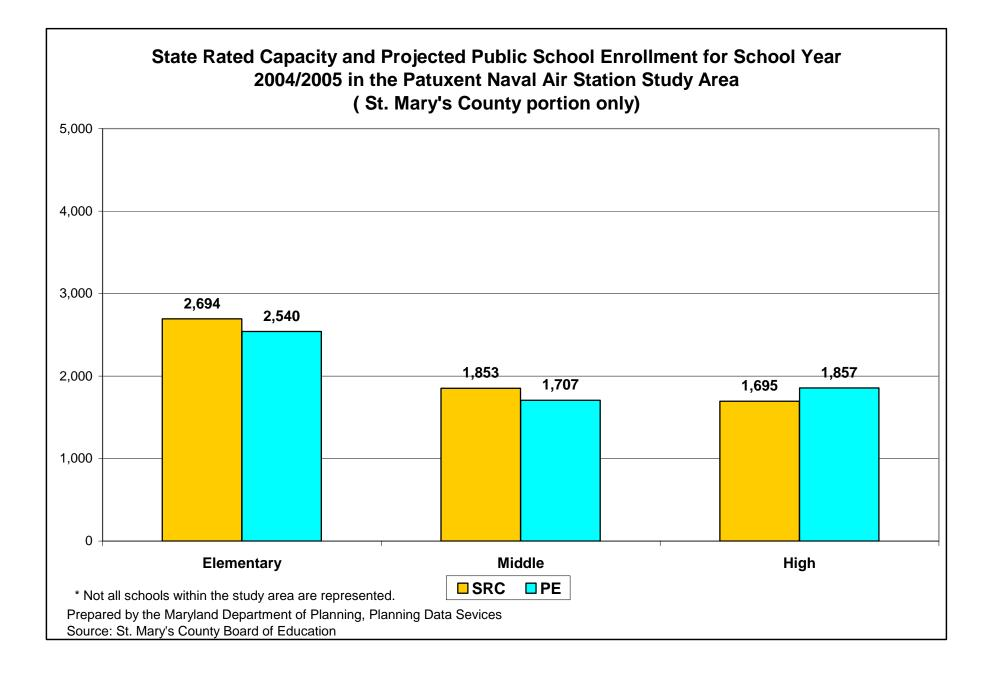
Patuxent Naval Air Station - AICU Zone

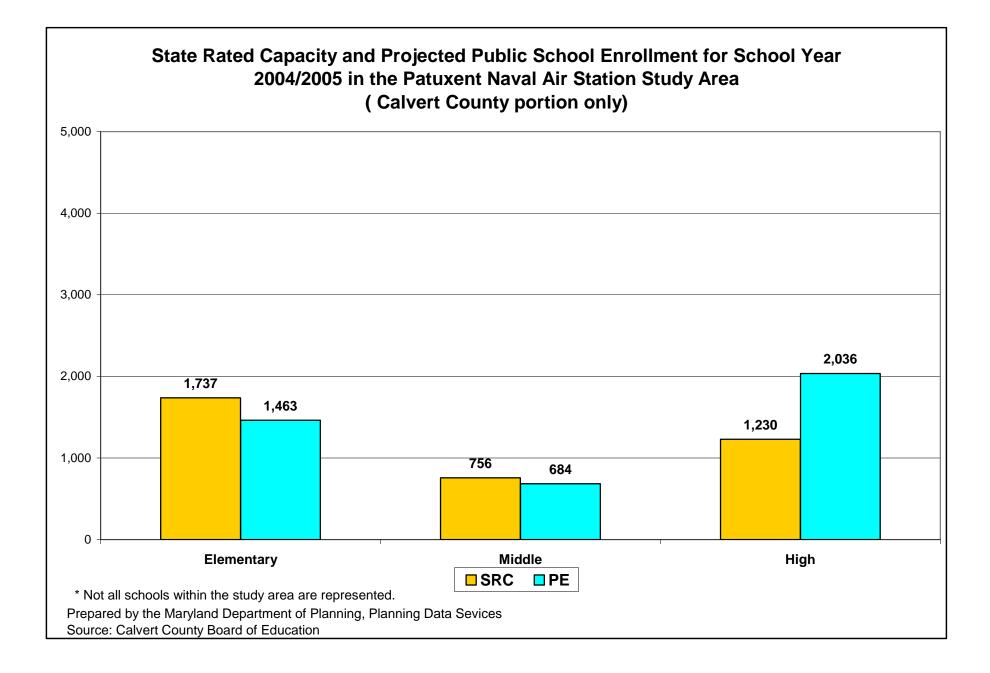


Patuxent Naval Air Station - Public Schools










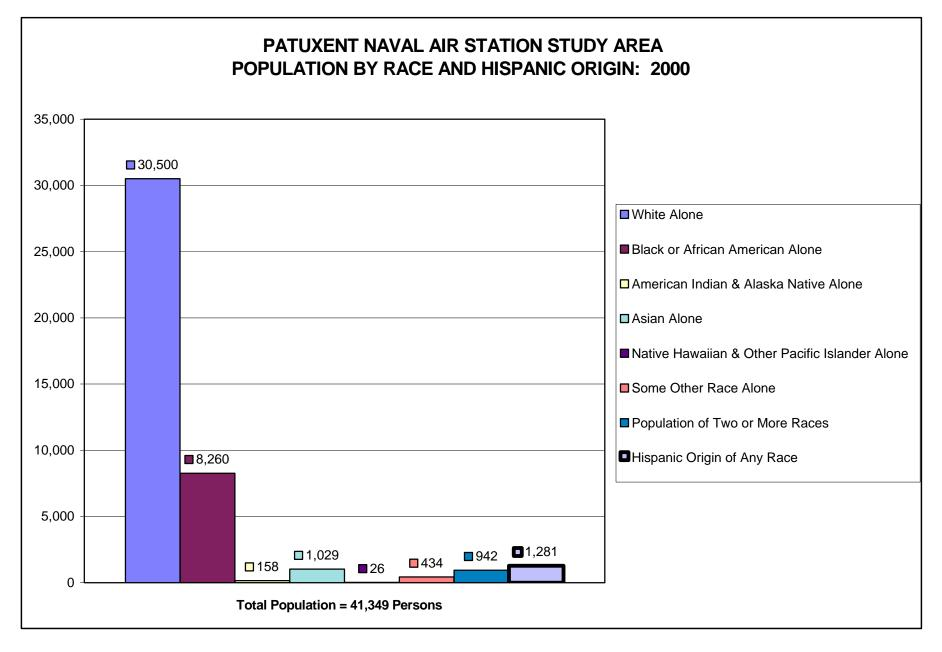
Demographic Characteristics of Persons Living in the

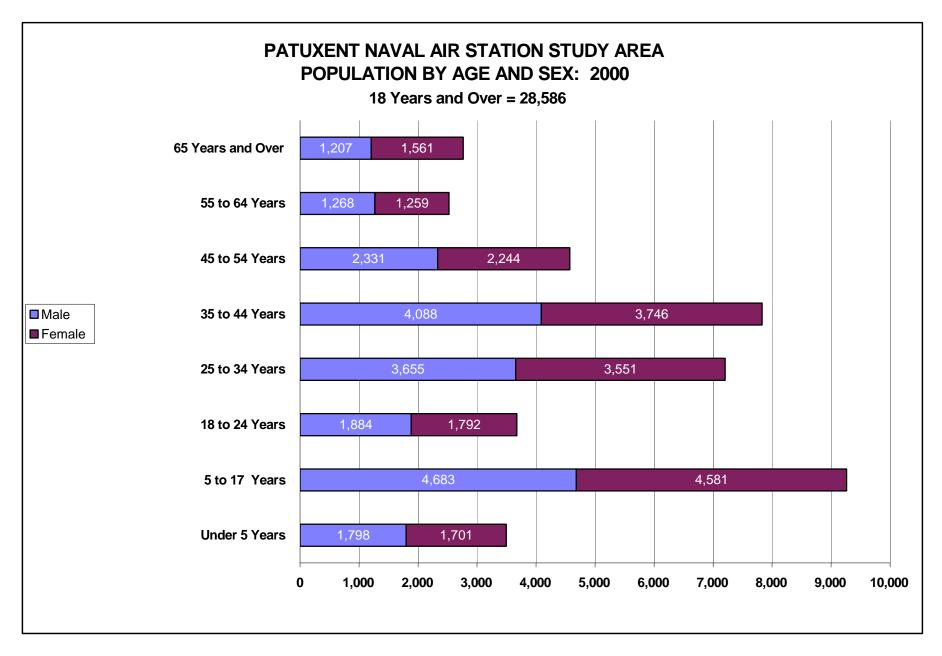
Patuxent Naval Air Station Study Area

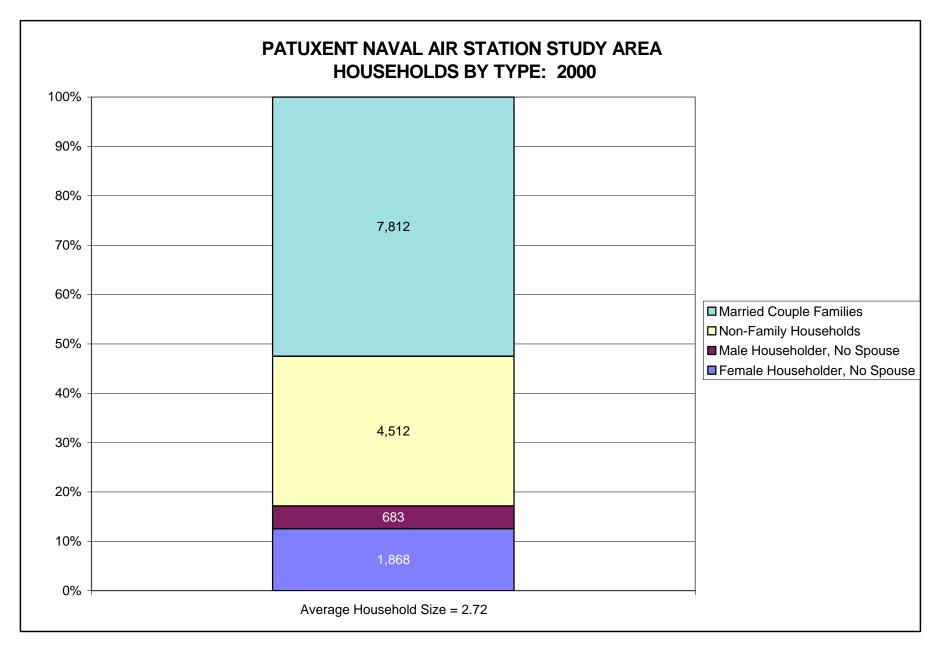
5 5 Miles 0

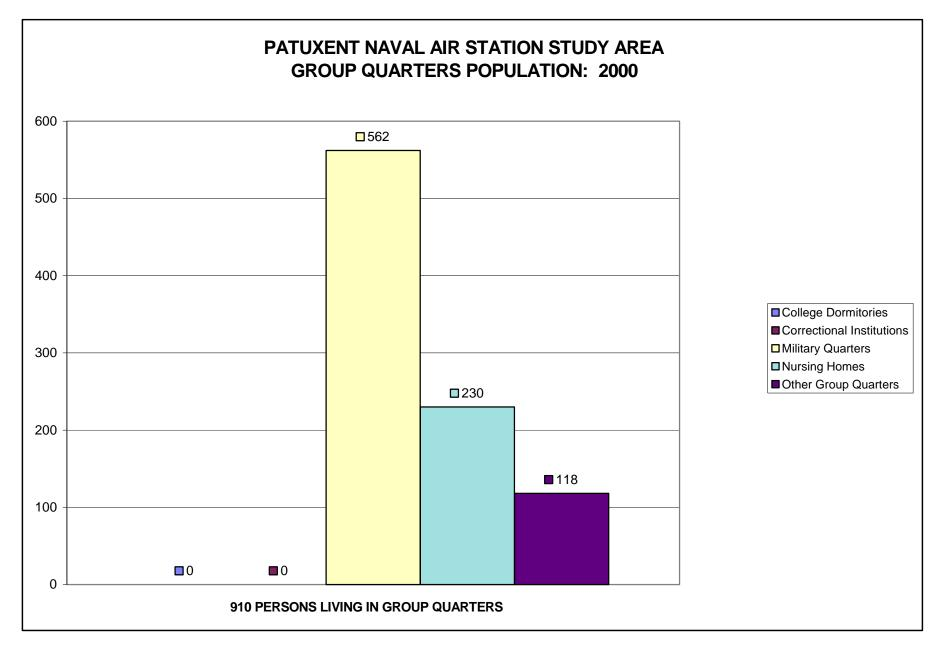
Reference Map - Patuxent Naval Air Station Census 2000 - Demograhic Characteristics by Place of Residence

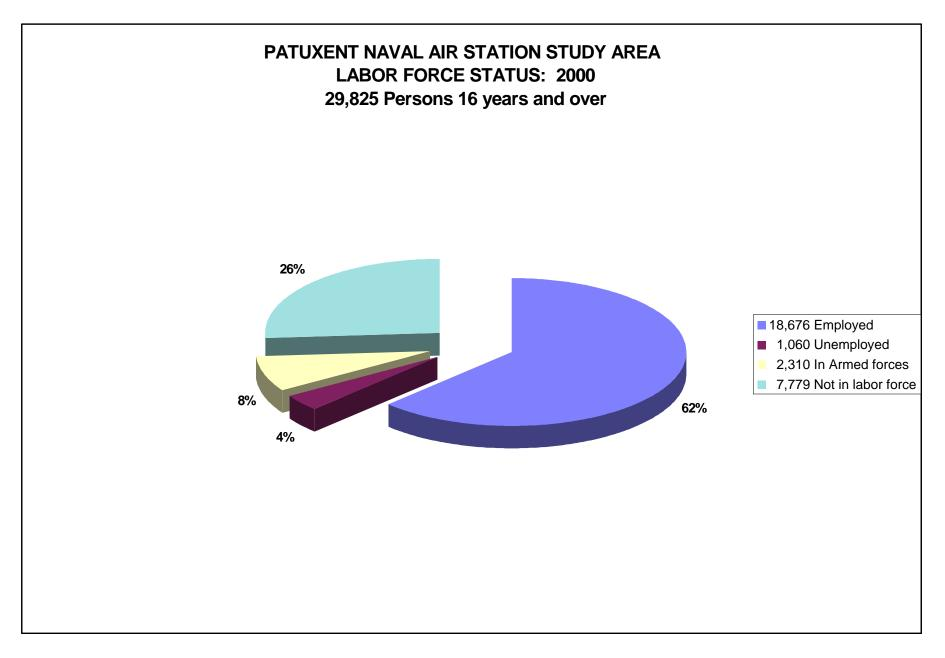


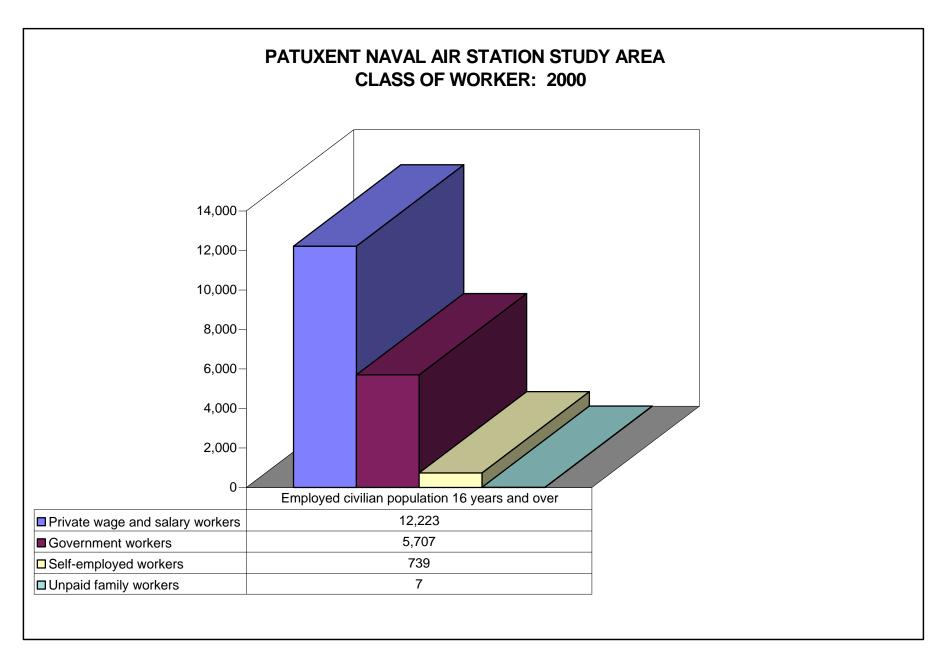


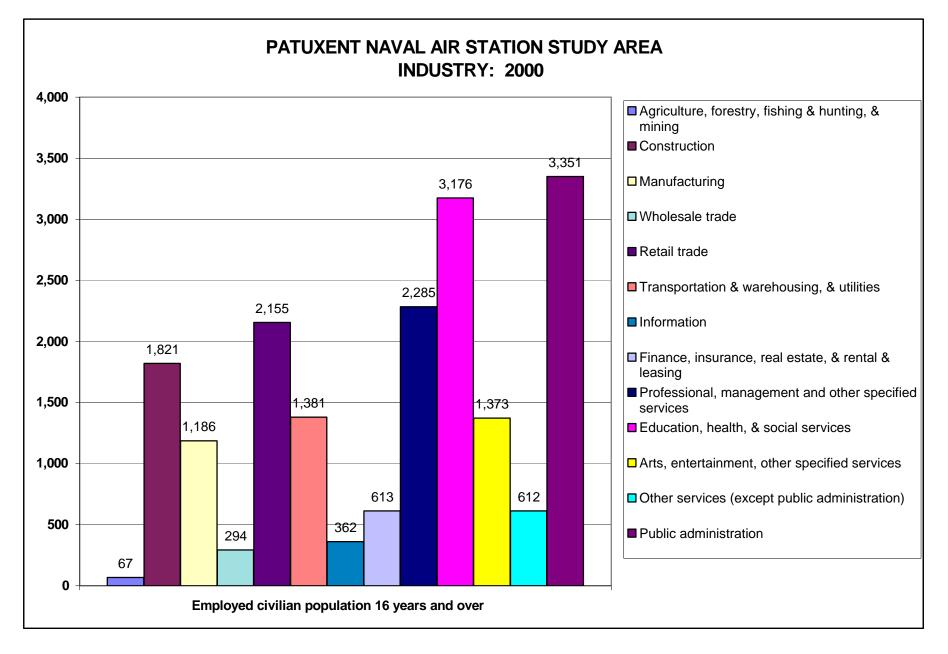


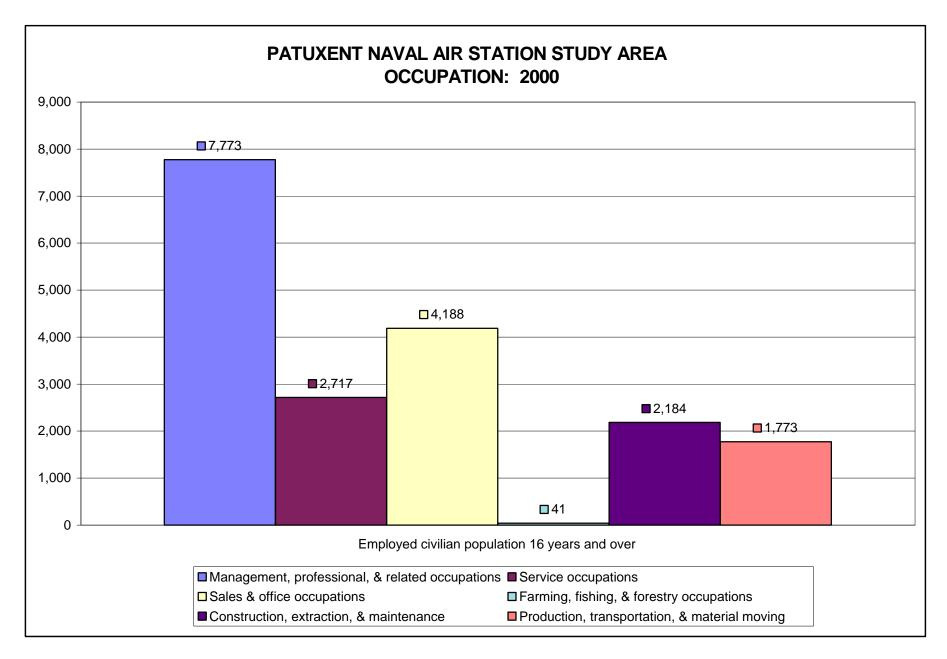


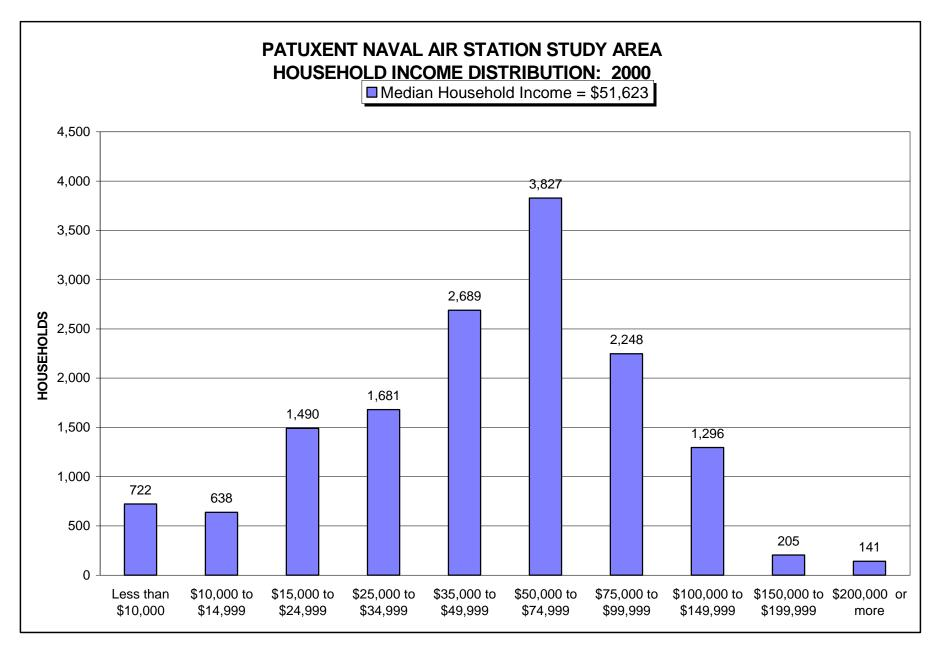


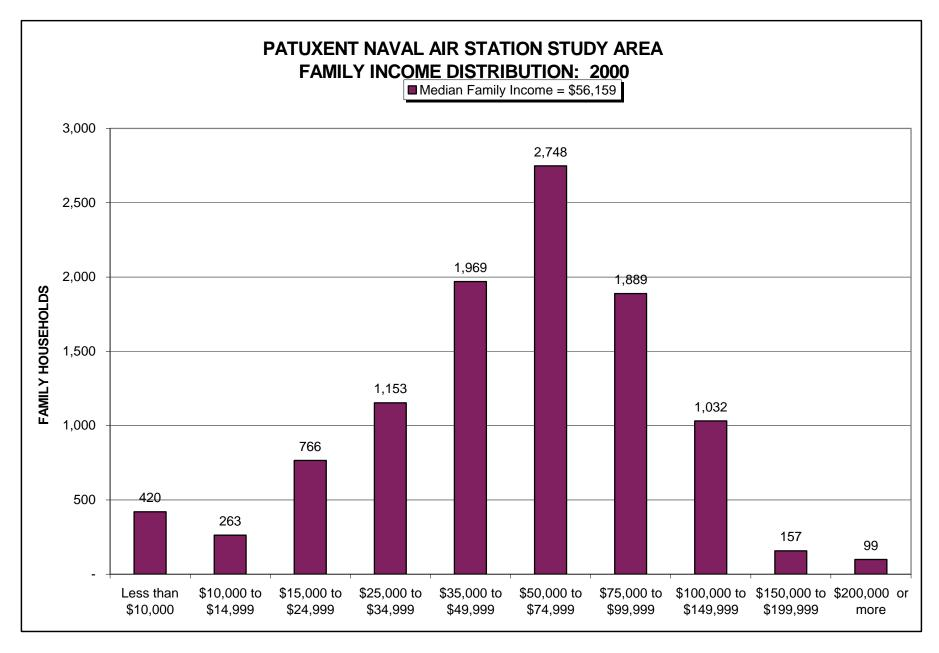


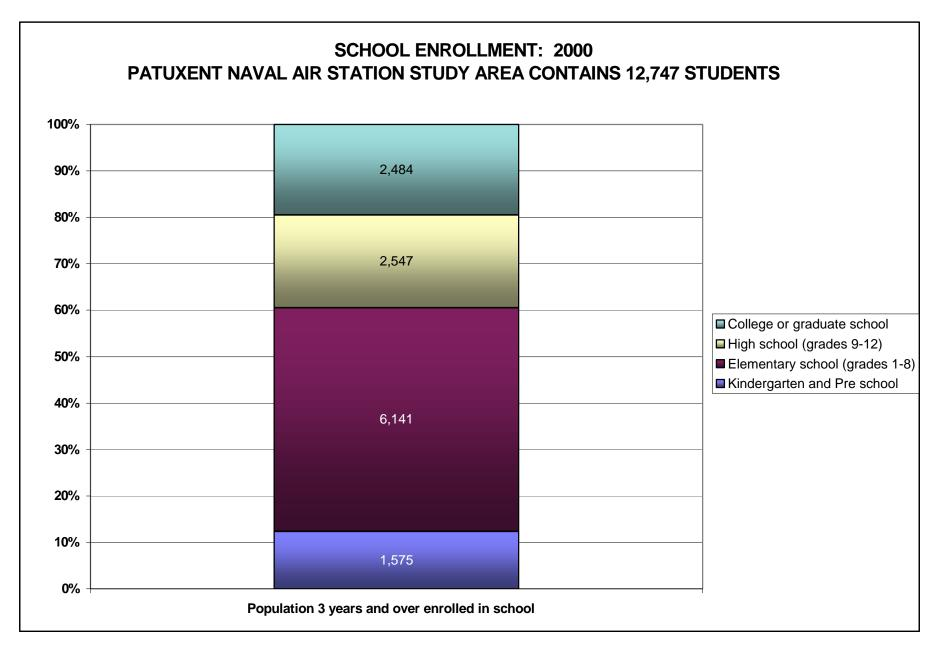


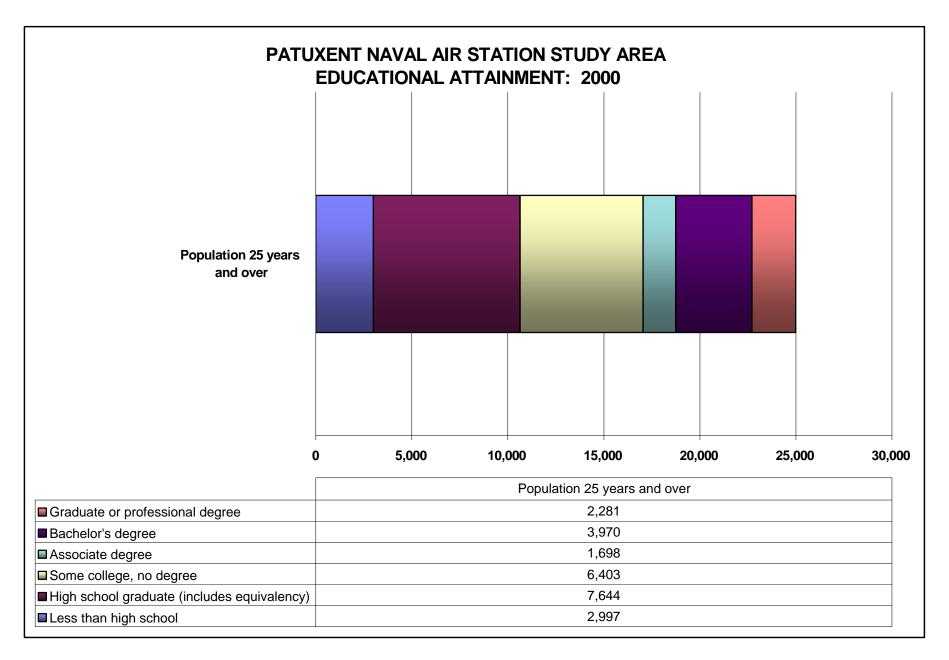


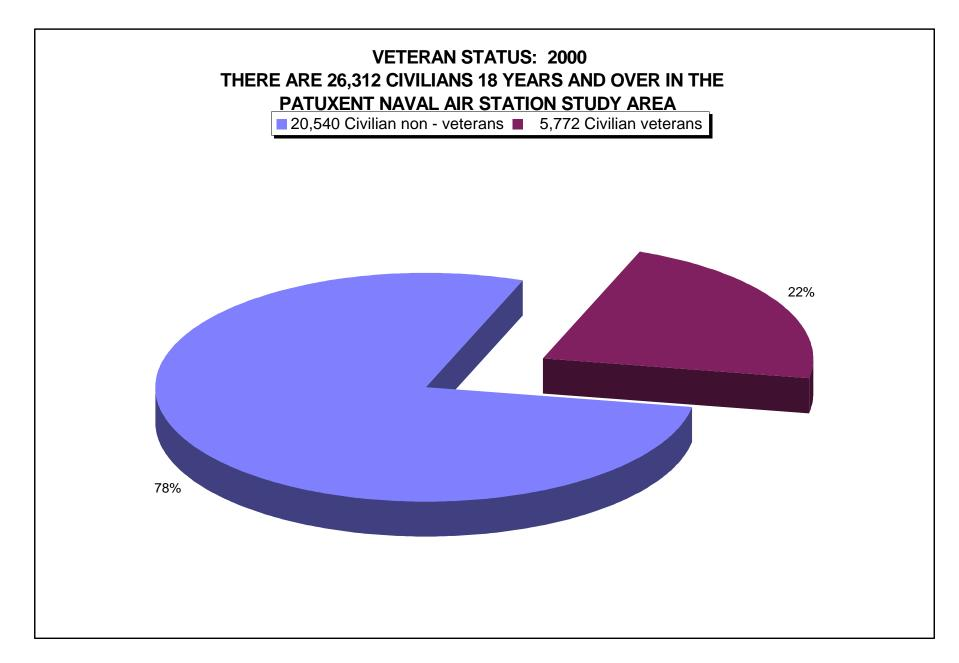


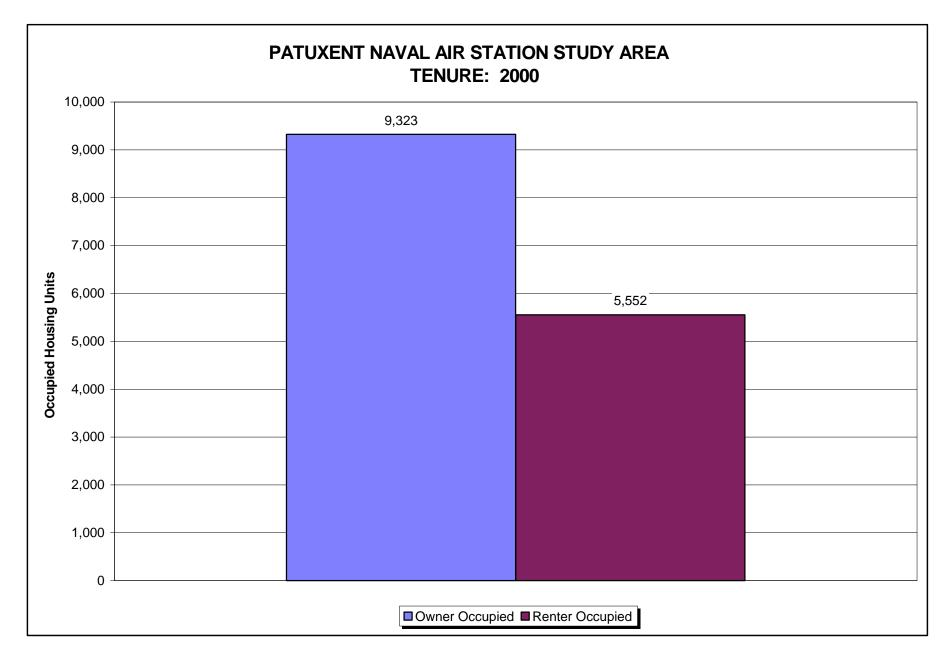


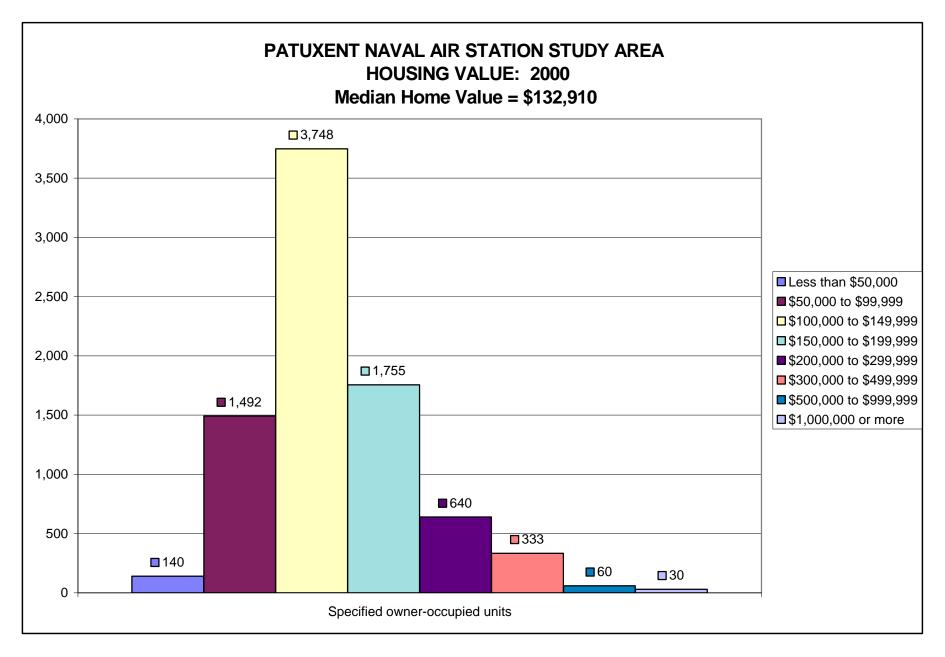




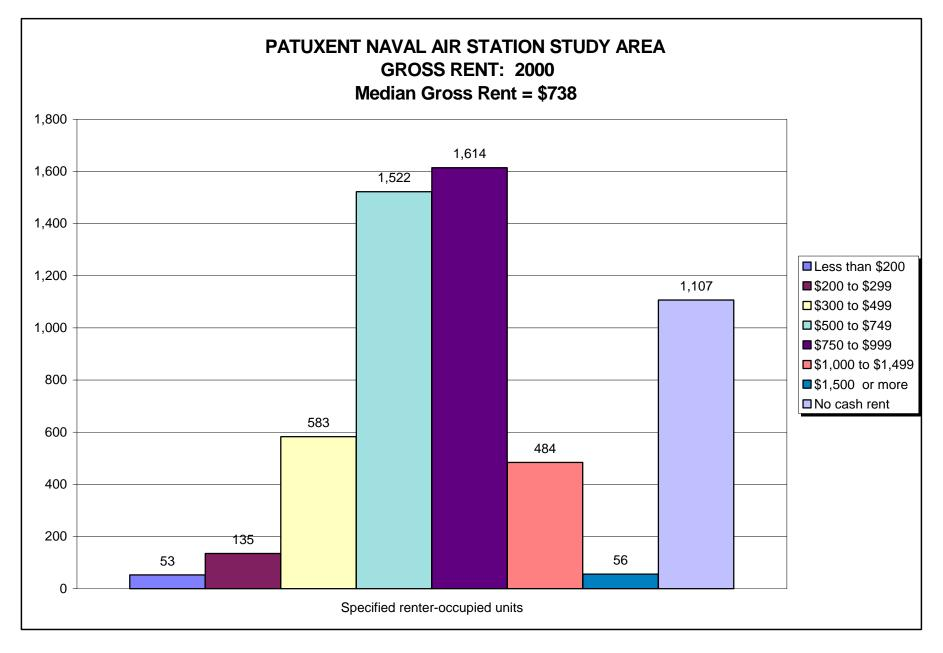




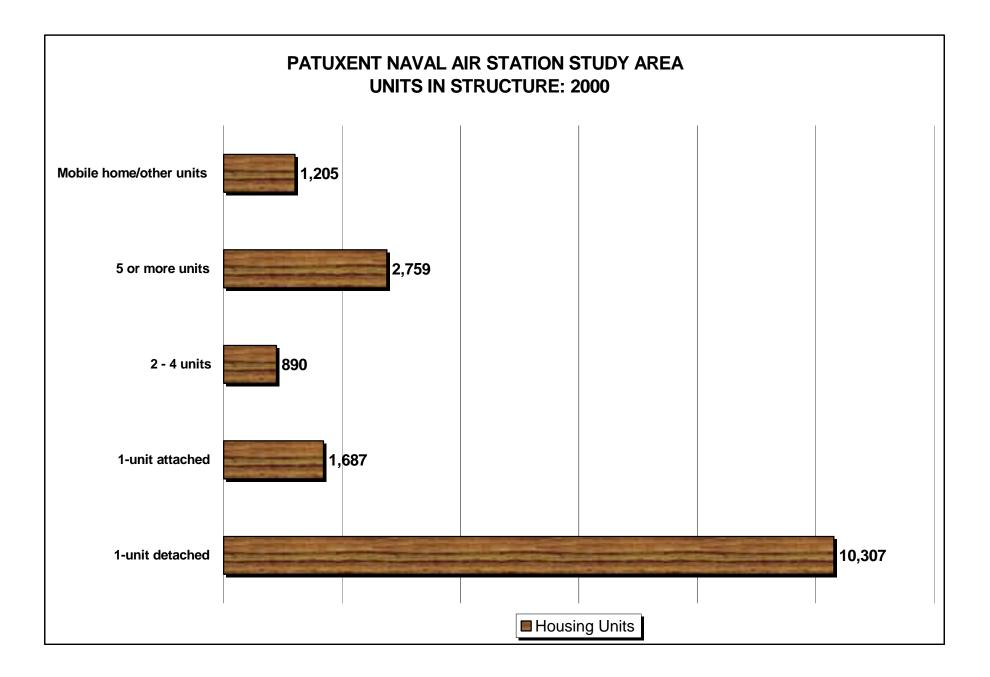


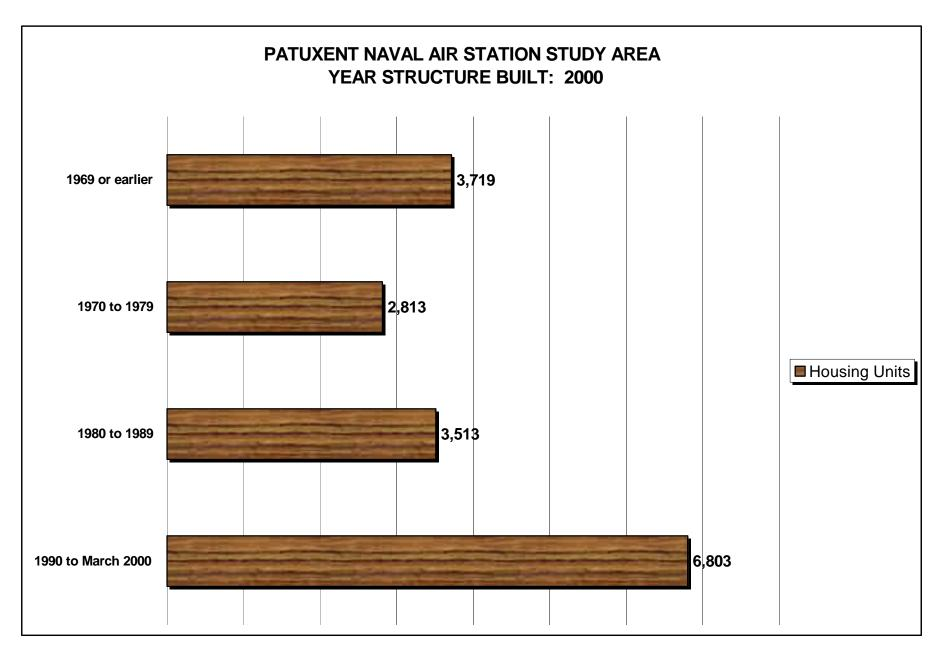


Prepared by the MD Department of Planning, Planning Data Services. Source: U. S. Department of Commerce, Bureau of the Census.



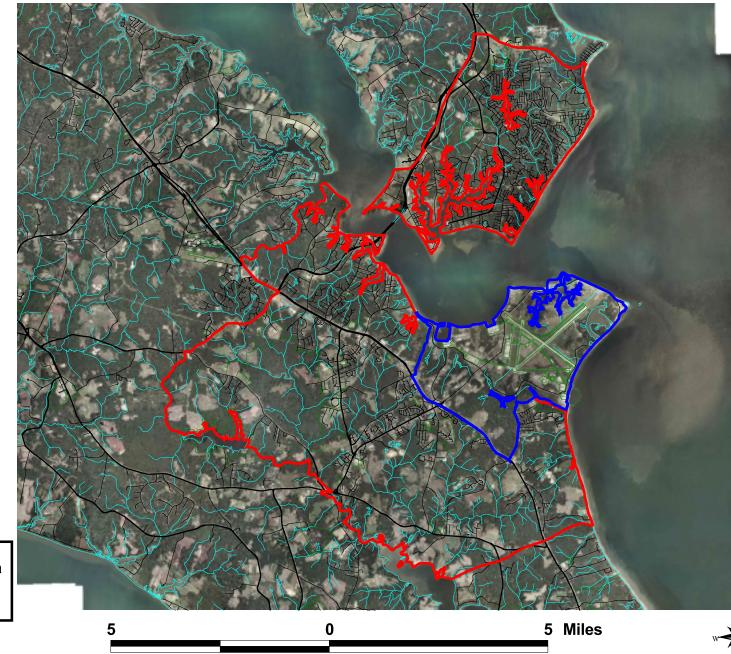
Prepared by the MD Department of Planning, Planning Data Services. Source: U. S. Department of Commerce, Bureau of the Census.





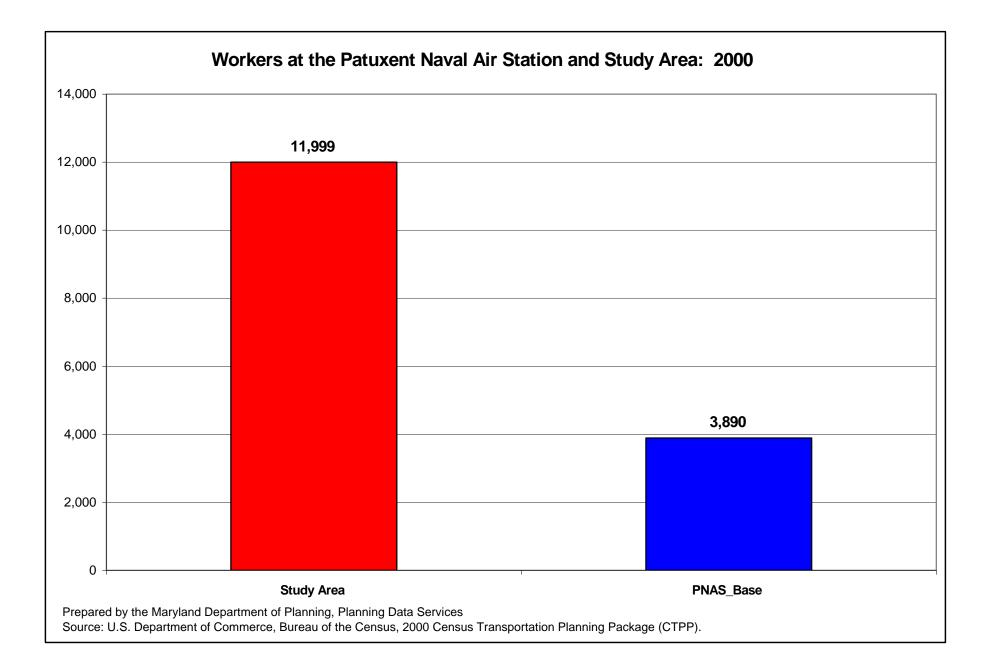
Prepared by the MD Department of Planning, Planning Data Services. Source: U. S. Department of Commerce, Bureau of the Census. Characteristics of Persons Working in the

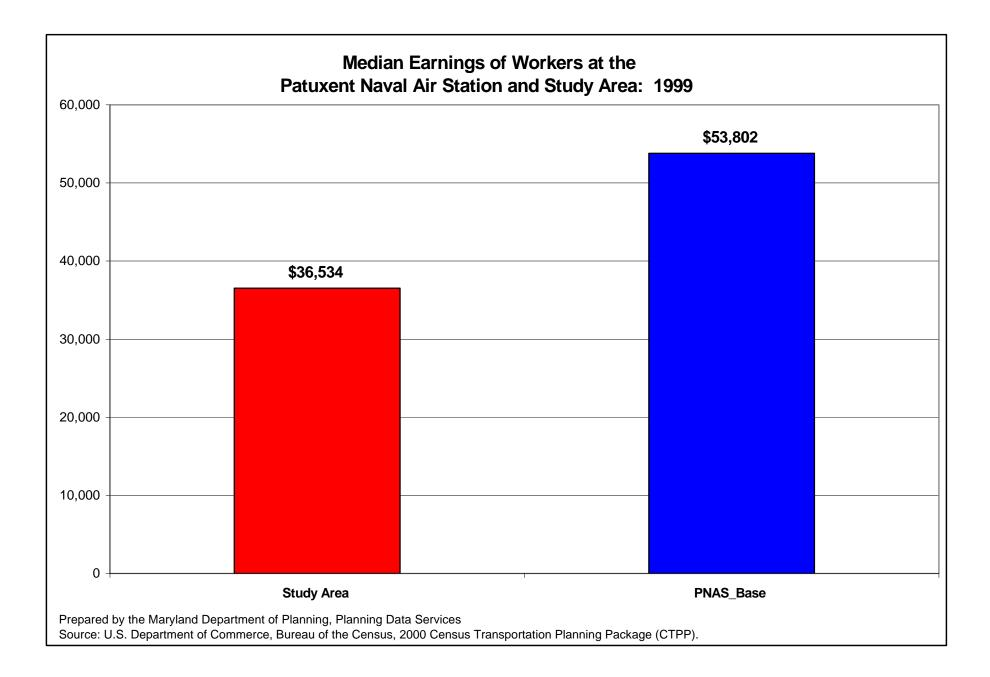
Patuxent Naval Air Station Study Area

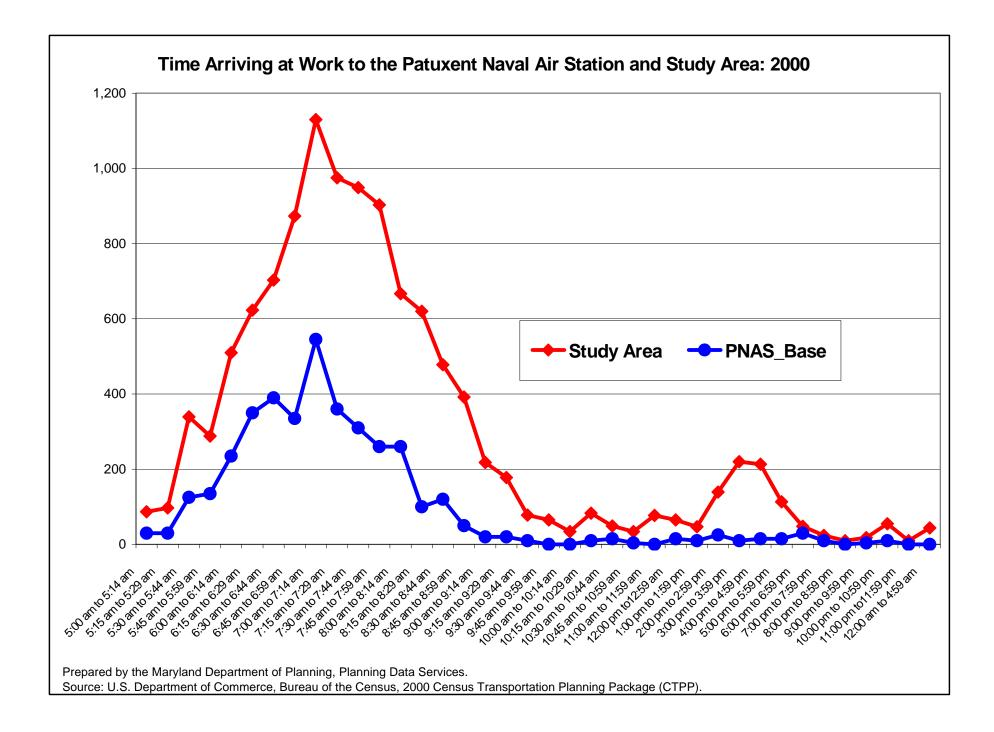


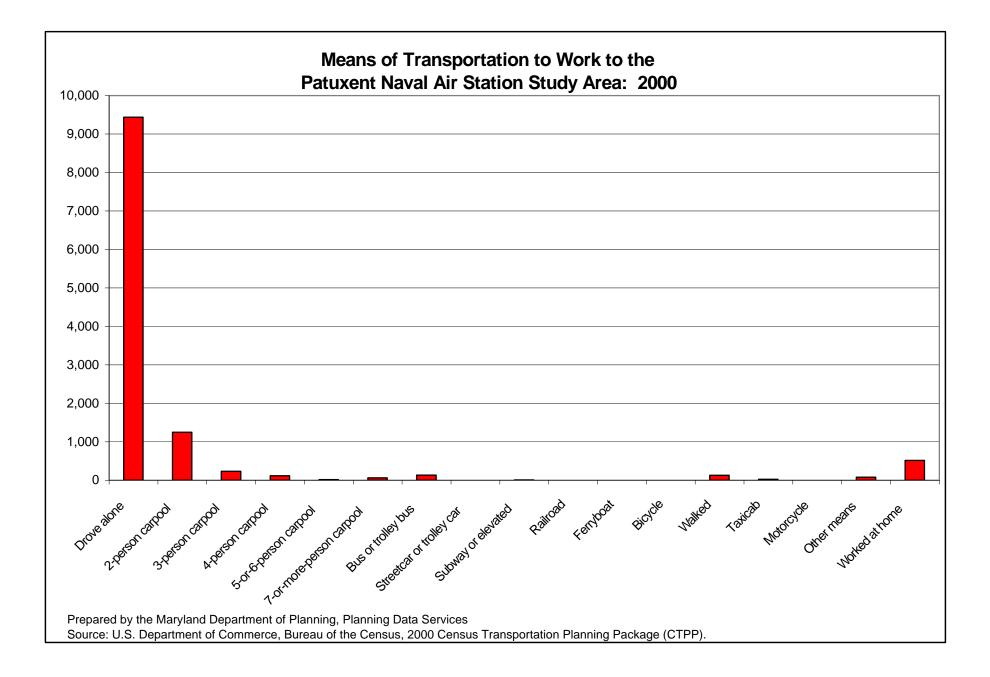
Reference Map - Patuxent Naval Air Station Census 2000, Workers by Place of Work

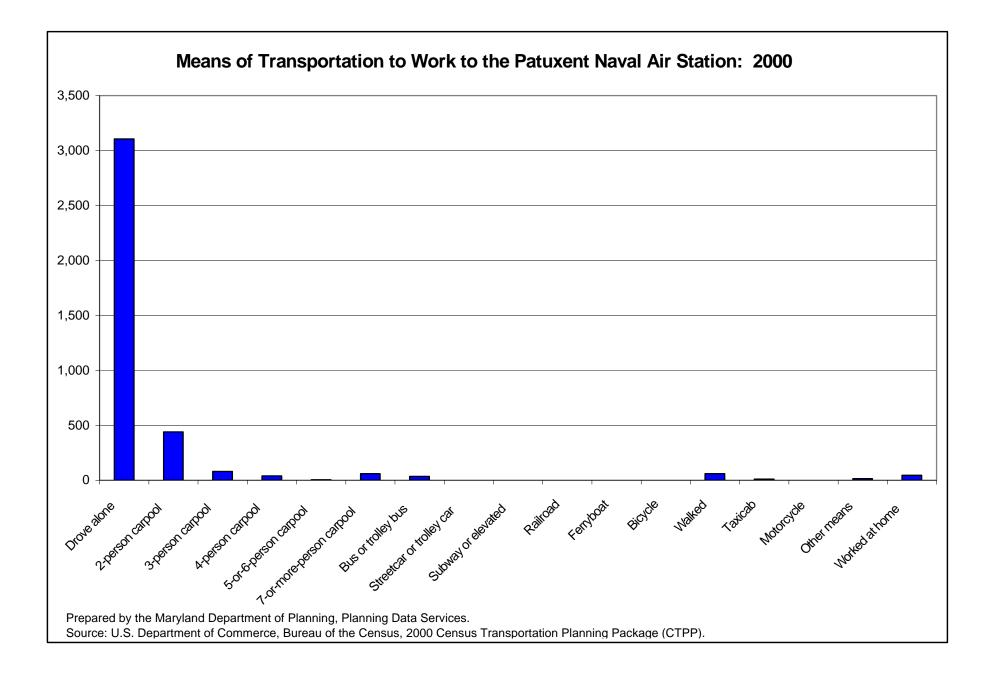


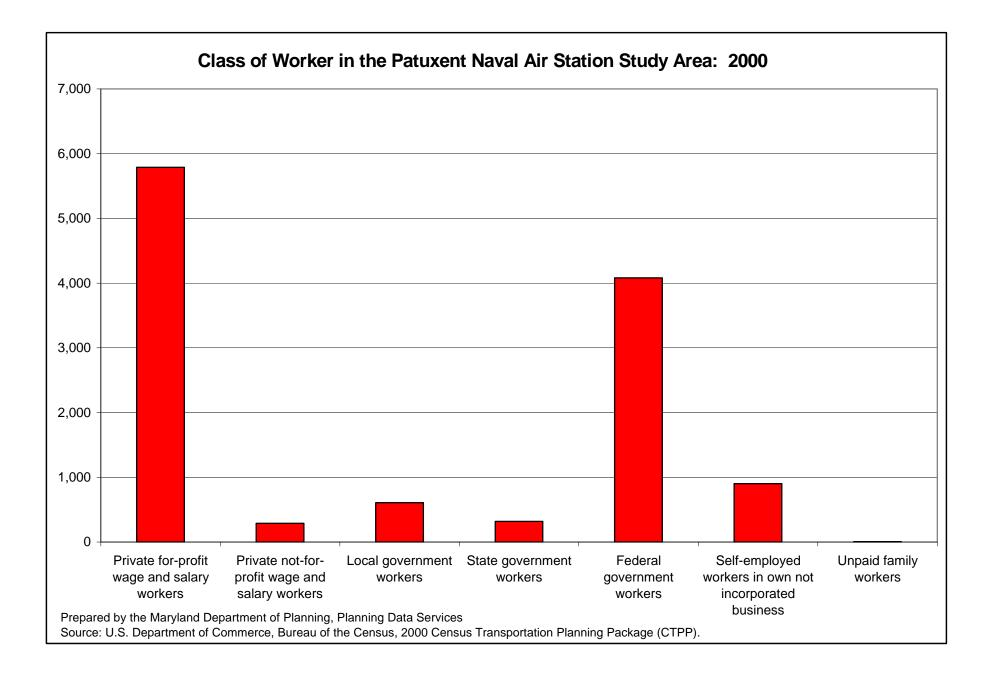


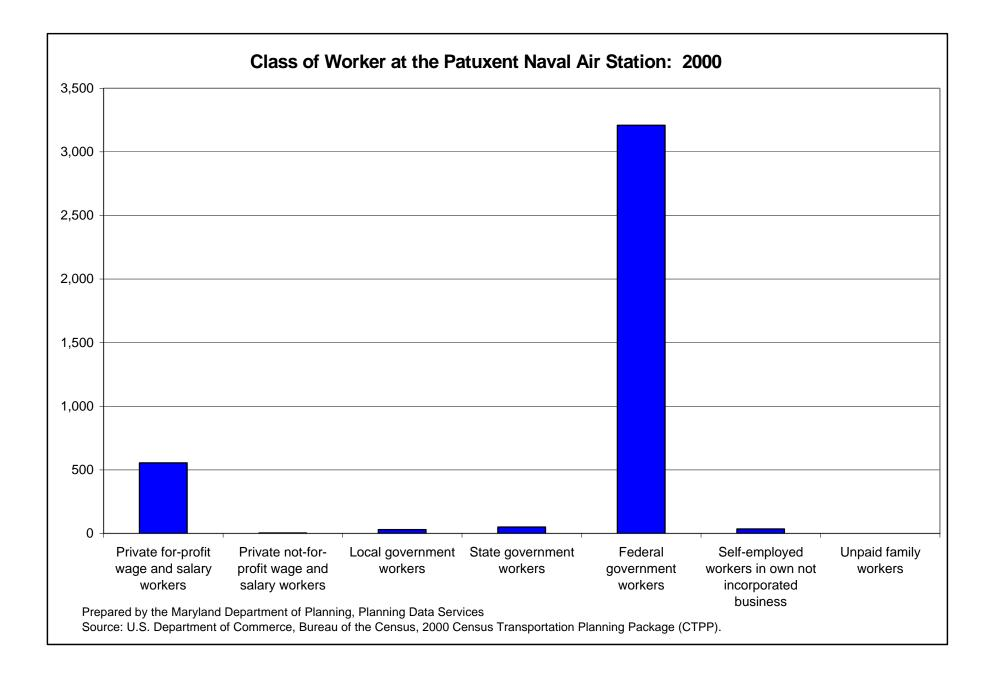


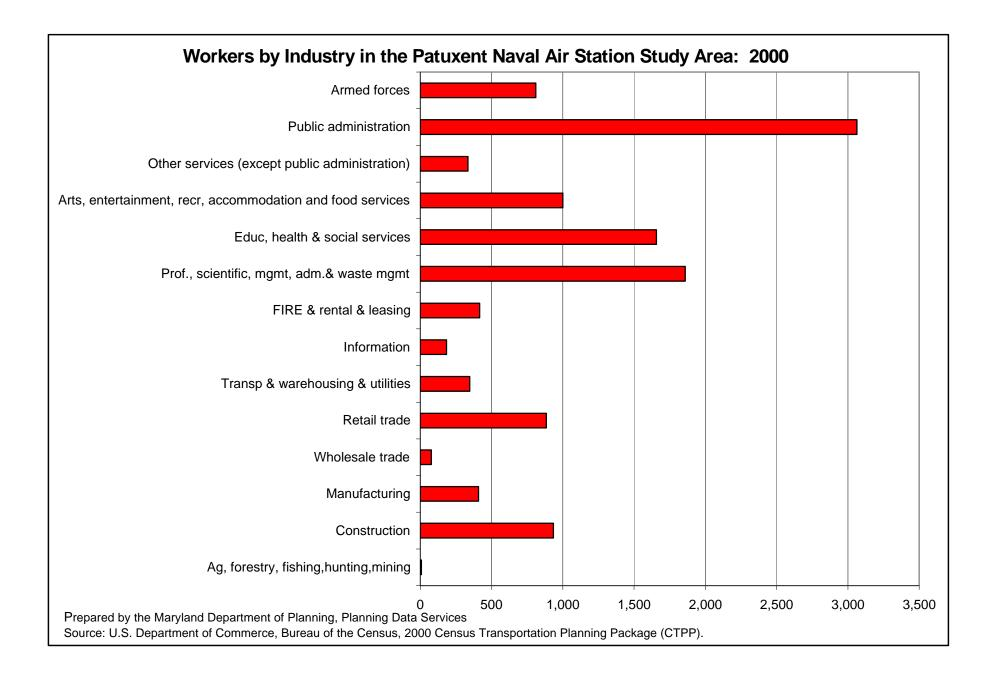


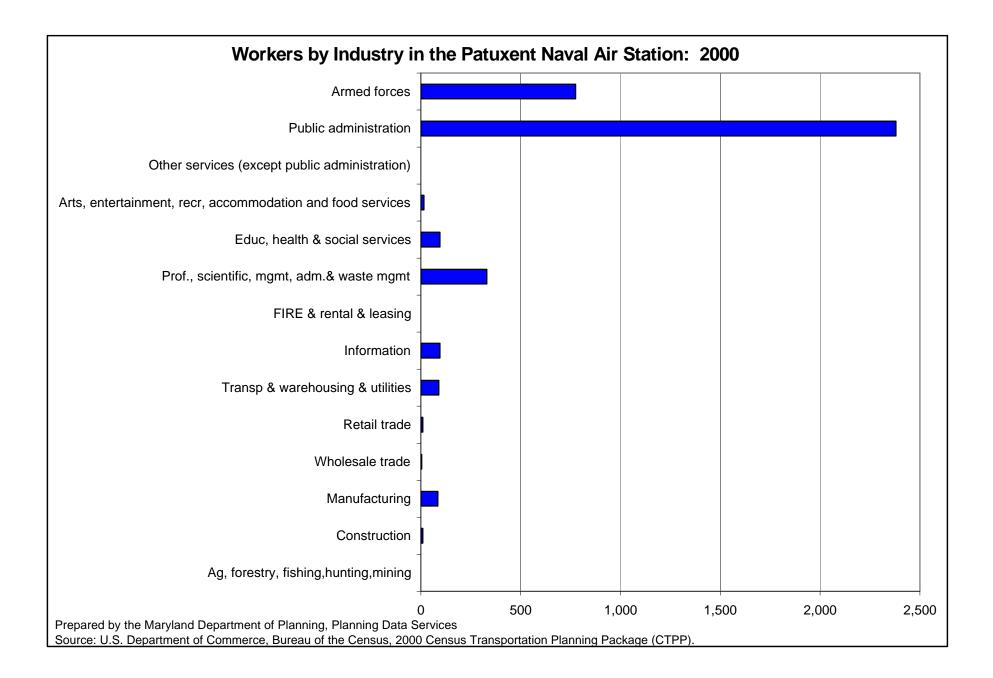


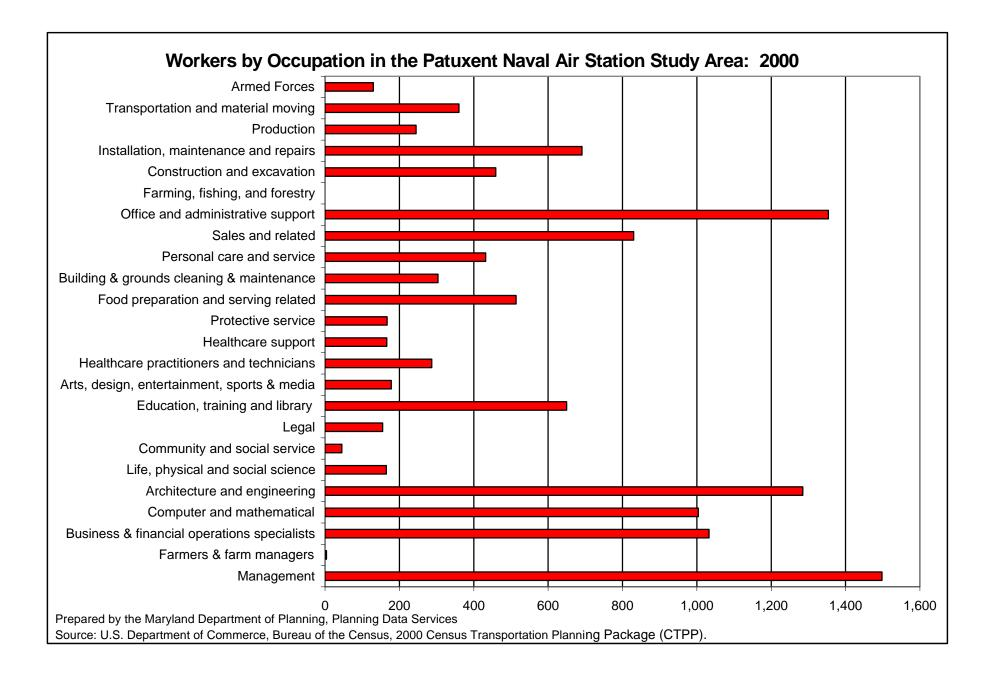


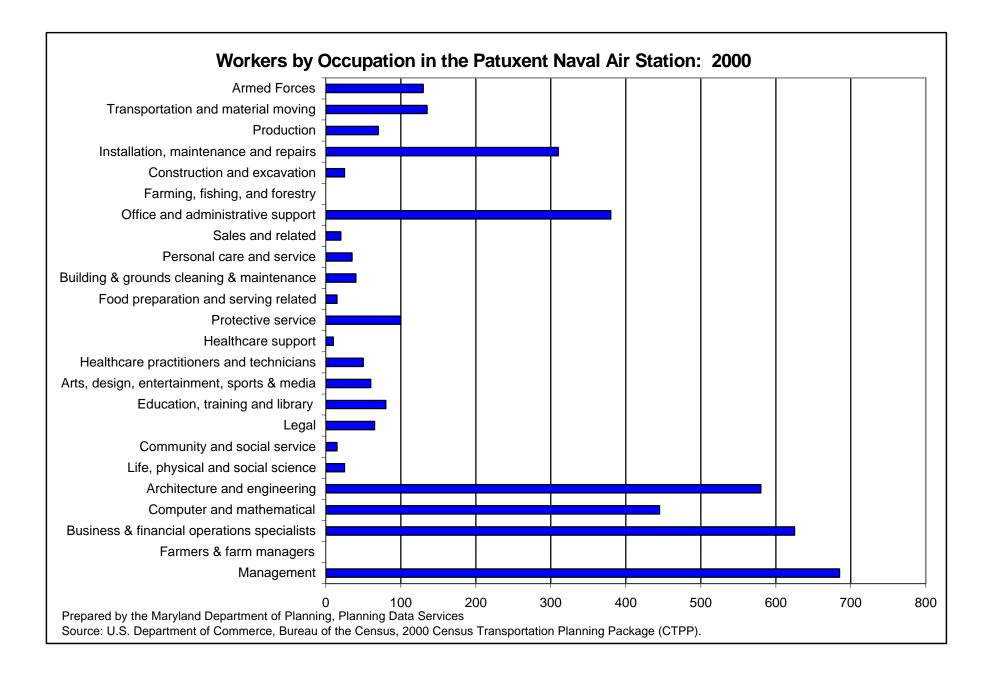












Projections of Persons, Households and Jobs in the

Patuxent Naval Air Station Study Area

Reference Map - Patuxent Naval Air Station Projections of Persons, Households & Jobs (Place of Work), 2000 - 2025

