

MILITARY INSTALLATION AREA PROFILES

Supporting Maryland's Military Communities



Military installation Study Areas

Aberdeen Proving Grounds
Andrews Air Force Base
Army Research Lab, Adelphi
Coast Guard Yard
Fort Detrick
Fort Meade
Indian Head Naval Warfare Center
Naval Surface Warfare Center, Carderock
National Naval Medical Center*
Patuxent Naval Air Station

*combined into one study area because of locations

Walter Reed Medical Center*

MDP Staff Contributors

Aaron Tomarchio
Mike Paone
Mike Lettré
Mark Goldstein
Jesse Ash
Jane Traynham
Tom Nasuta
Melissa Appler
Amy Chen
Karen Maisenhalder

Kate Ellis

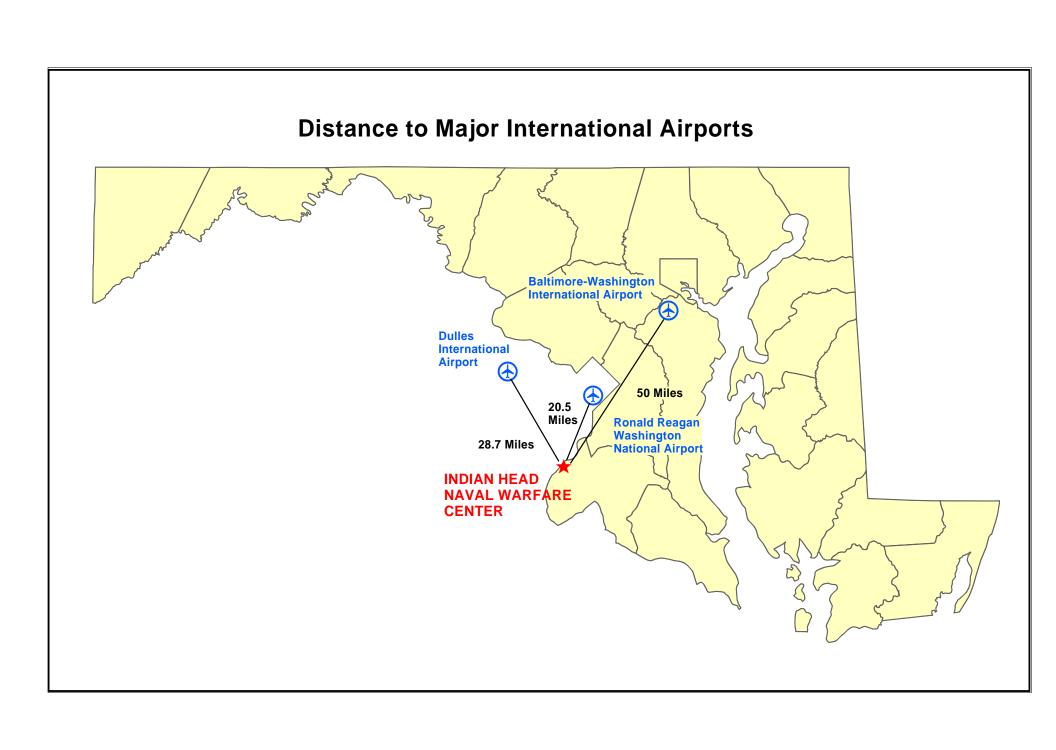
Mark Praetorius



Baltimore, Maryland 21201
410-767-4500 Toll free: 1-877-767-6272 TTY Users: Maryland Relay
www.mdp.state.md.us

Indian Head Naval Warfare Center Study Area





Indian Head Naval Warfare Center Study Area

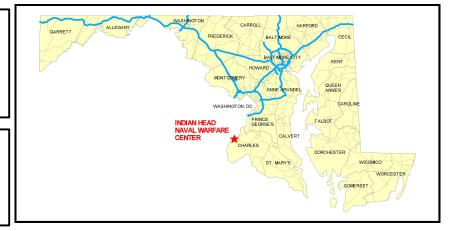
Location

Miles to Baltimore: 58.0
Miles to D.C.: 22.8
Miles to BWI Airport: 50.0
Miles to Reagan Nat.Air.: 20.5
Miles to Dulles Airport: 28.7

Population

2000 12,234 2025 14,887

US Bureau of the Census & Metropolitan Washington COG Round 6.3 Forecasts



Median Housing Value

Sales \$167,000 Assessed \$119,560

MD PropertyView, & Sales file, 2003

Median Income

Households \$52,733 Families \$59,040

US Bureau of the Census, 2000 Census

The Indian Head Naval Warfare Center borders the Town of Indian Head along it's north side and is surrounded by the Potomac River and the Mattawoman Creek along the other sides. The Town has recently updated its Comprehensive Plan and Zoning Ordinance in a manner that will encourage redevelopment opportunities that can support the base mission. New zoning standards promote innovative design and mix of housing, commercial and professional office uses that are consistent with the needs of the base and it's employees. The surrounding lands are serviced by public water and sewer and significant redevelopment opportunities exist.

Employment

Class of Worker (by place of work - 2000)

Total	4,070
Private wage and salary workers	1,259
Local government workers	439
State government workers	74
Federal government workers	1,979
Self-employed workers & unpd family	300

US Bureau of the Census, Census Transportation Planning Package, 2000

Workers by Industry (by place of work - 2000)

Total	4,070
Public administration	1,835
Educ, health &social services	529
Prof., scientific, mgmt, adm, & waste mgmt	485
Retail trade	339
Other services (exc public admin)	209
Construction	184
Armed forces	140
Other	340

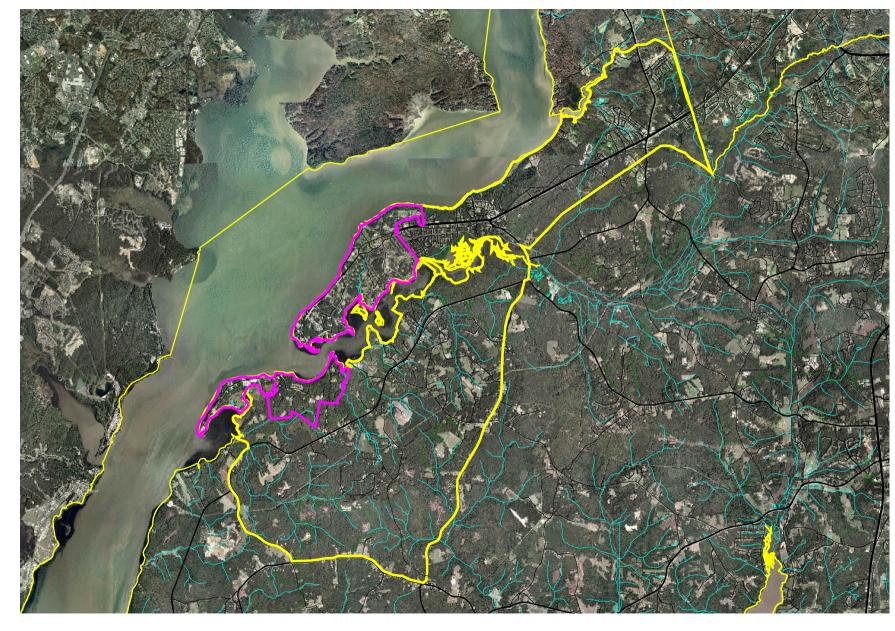
US Bureau of the Census, Census Transportation Planning Package, 2000

Overview Maps, Housing and Schools:

Aerial Imagery
Year Built for Residential Single Family Units
Housing Charts
2002 Land Use
Priority Funding Area
Generalized Zoning
Sewer Service
School Locations
School Chart

For the Indian Head Naval Warfare Center Study Area

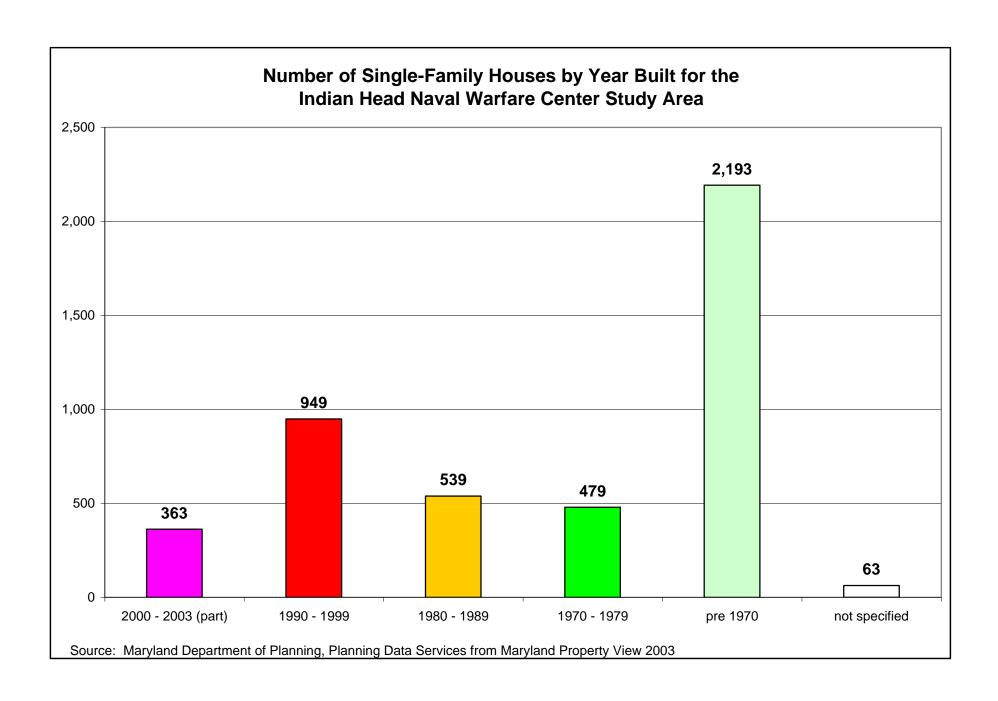
Indian Head Naval Warfare Center - Aerial Image 2002



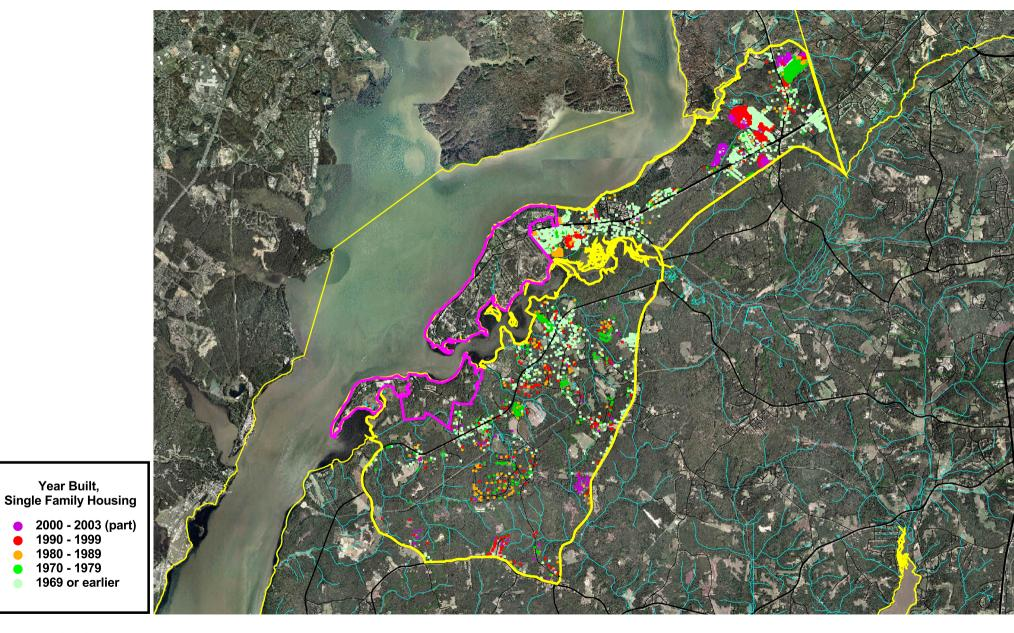








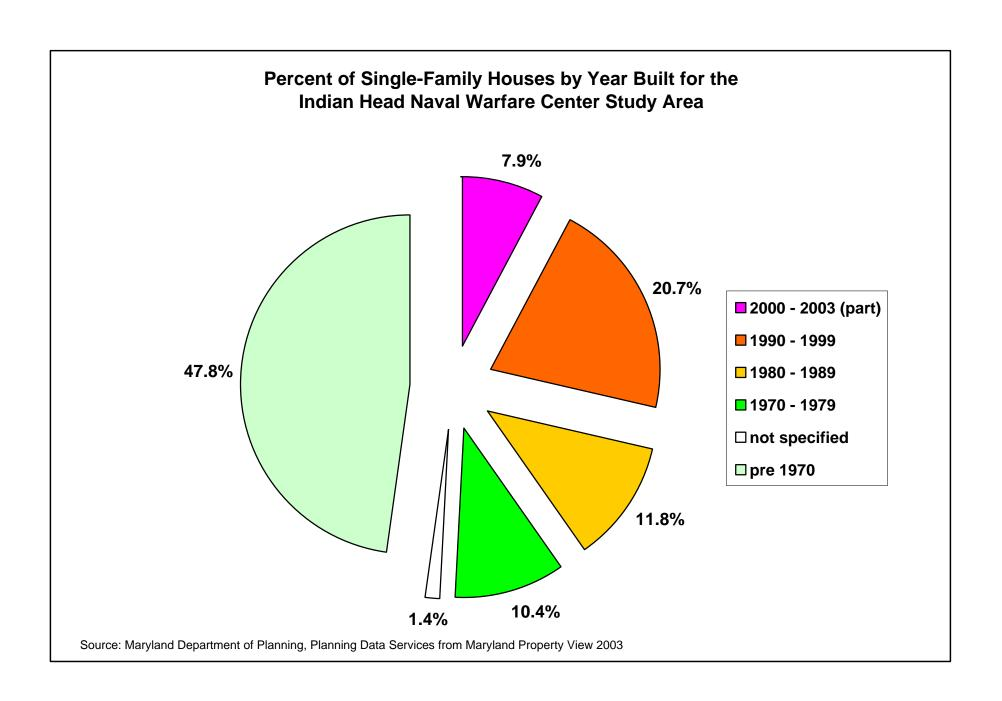
Indian Head Naval Warfare Center - Year Built, Single Family Housing, 2002 Aerial Image

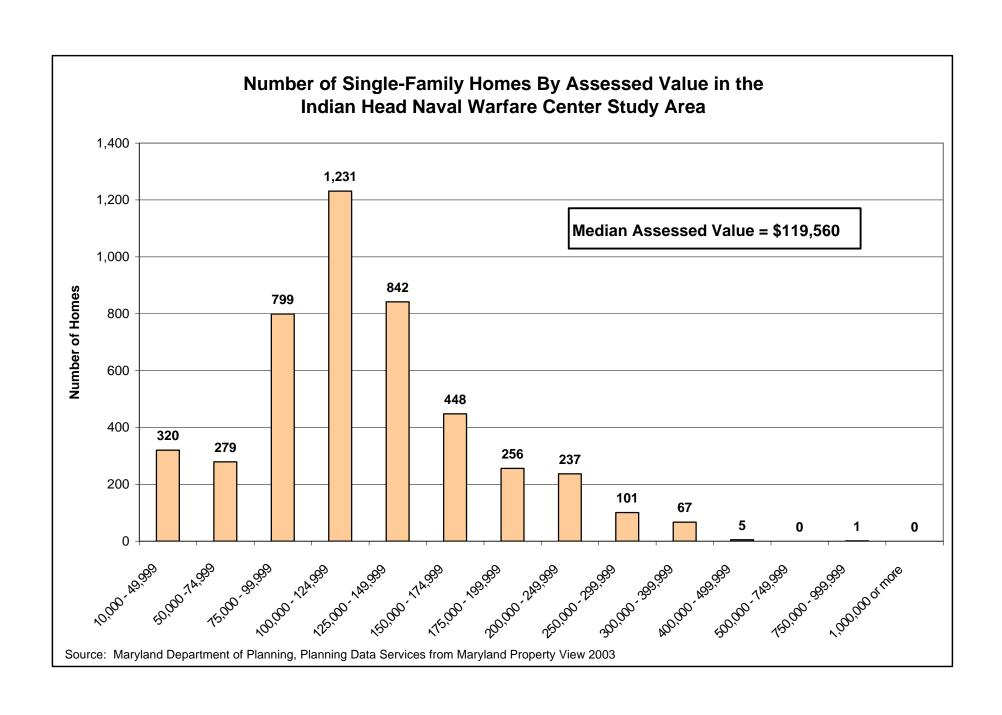


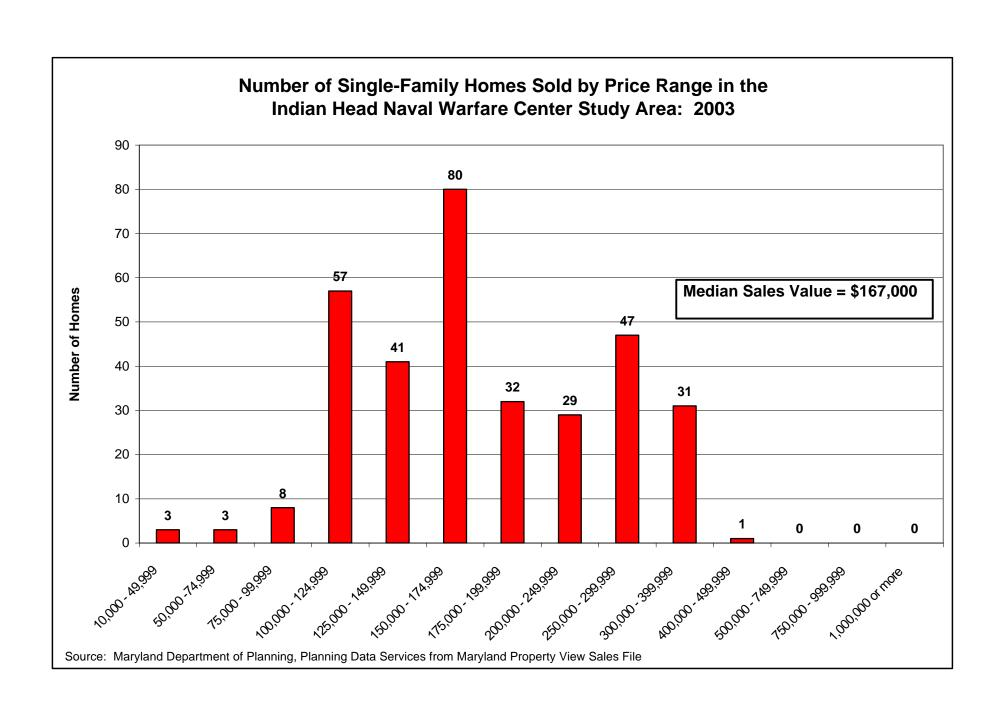


5 0 5 Miles

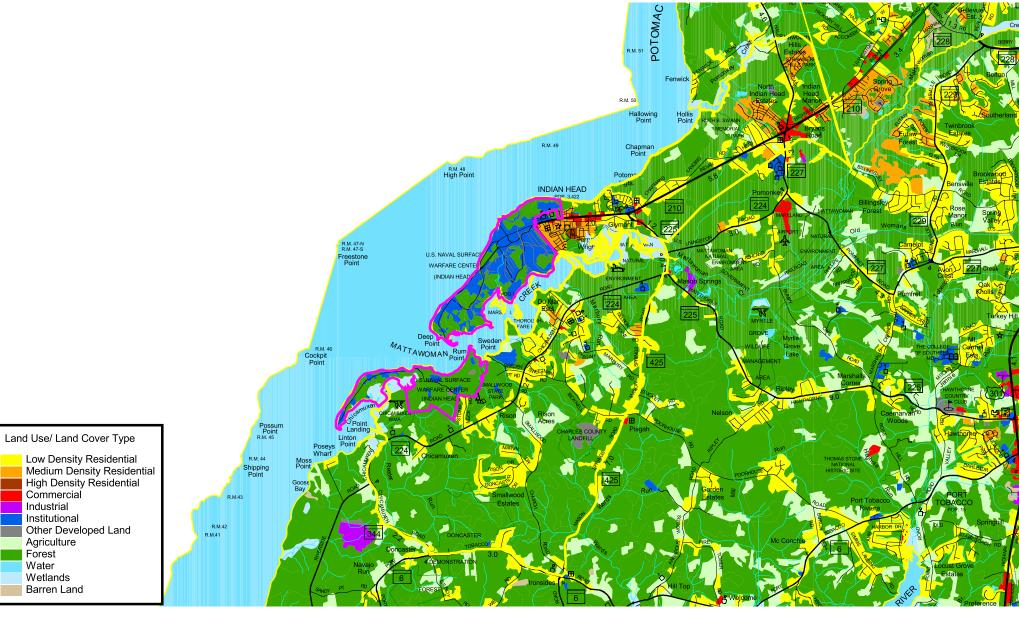








Indian Head Naval Warfare Center - 2002 Land Use/ Land Cover

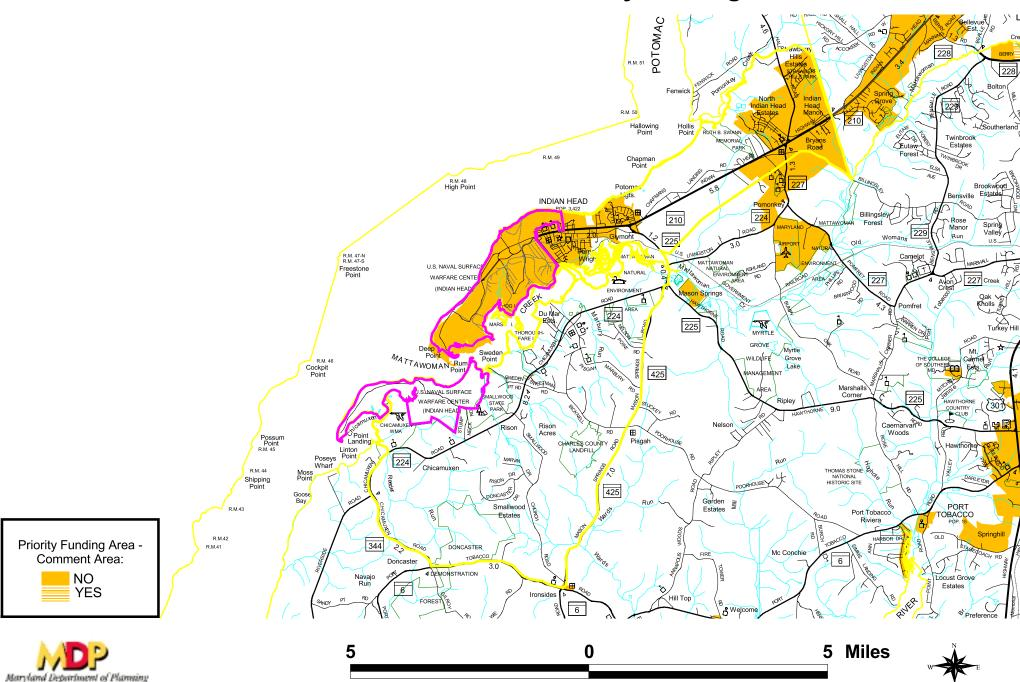




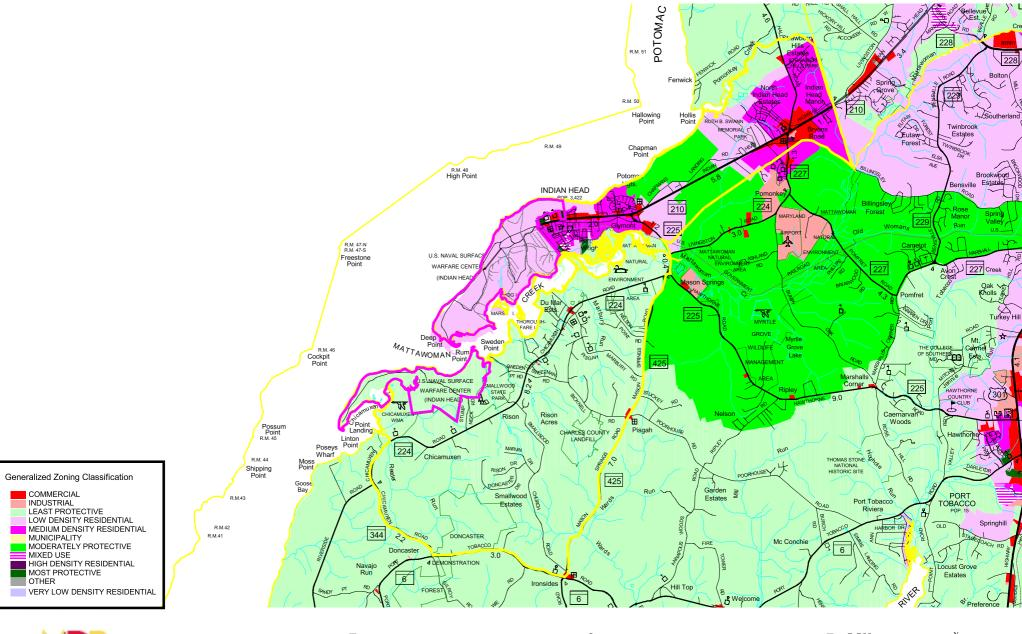




Indian Head Naval Warfare Center - Priority Funding Area



Indian Head Naval Warfare Center - Generalized Zoning

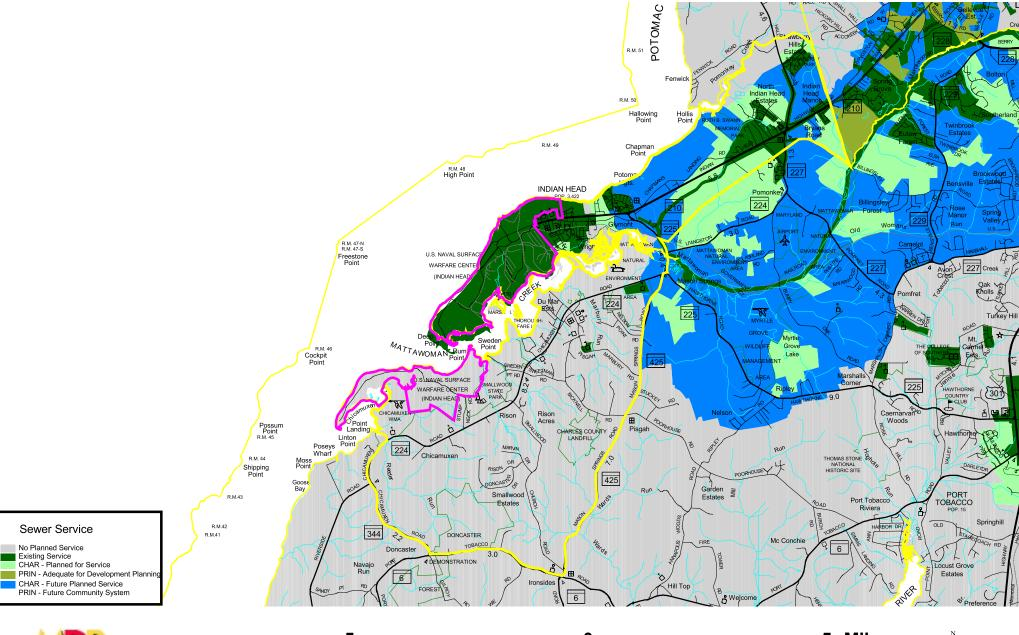




5 0 5 Miles



Indian Head Naval Warfare Center - Sewer Service

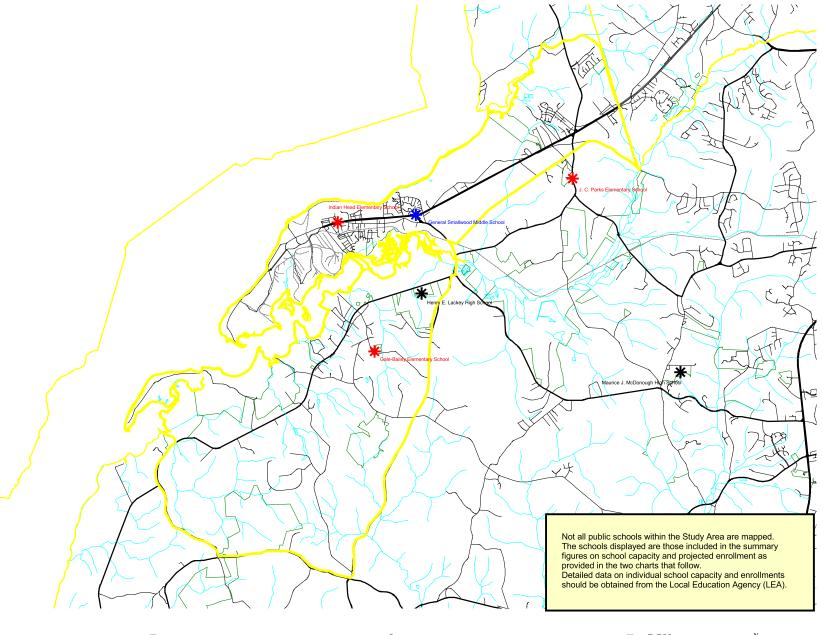




5 0 5 Miles



Indian Head Naval Warfare Center - Public Schools





Public Schools

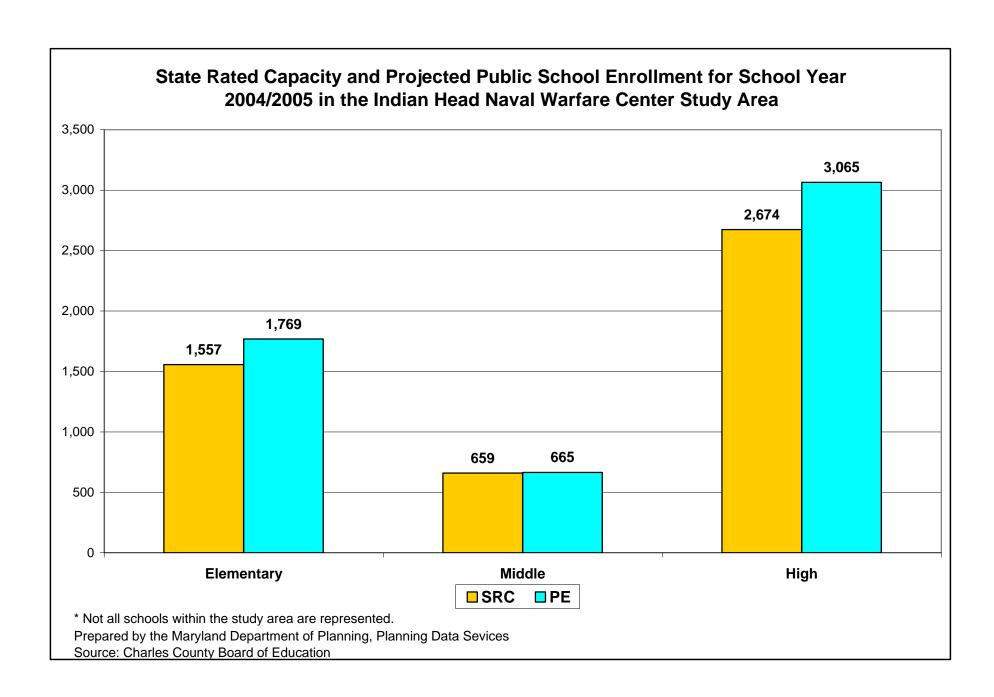
* Elementary School

***** Middle School

* High School

0 5 Miles

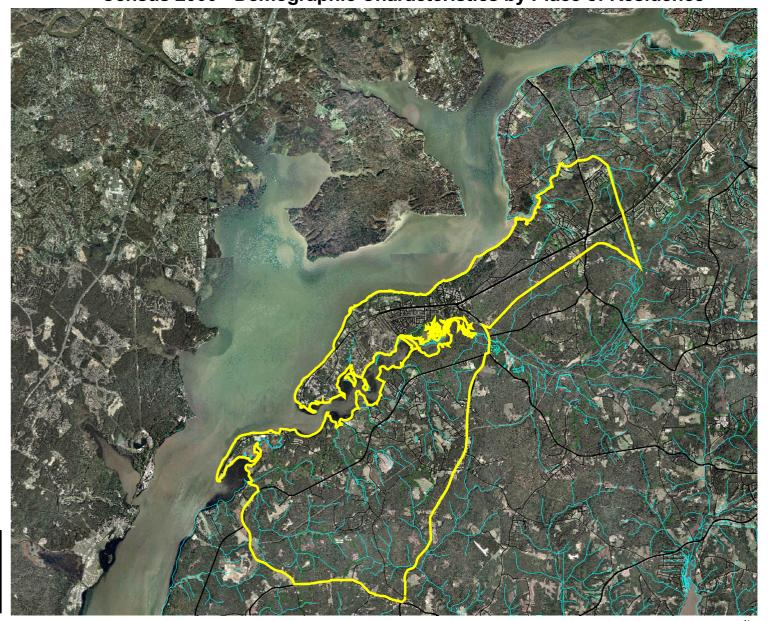




Demographic Characteristics of Persons Living in the

Indian Head Naval Warfare Center Study Area

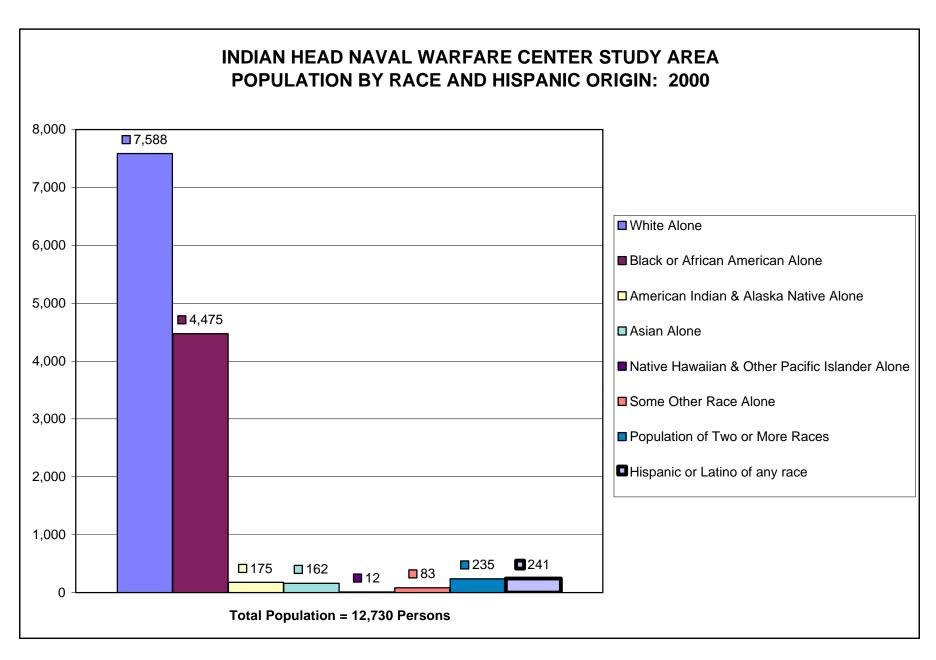
Reference Map - Indian Head Naval Warfare Center Census 2000 - Demographic Characteristics by Place of Residence

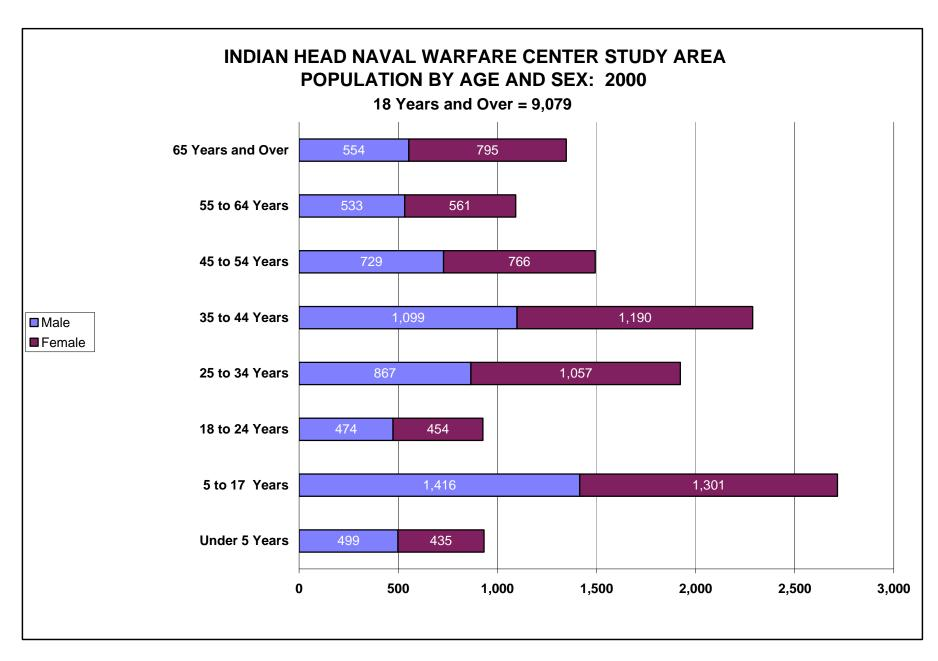


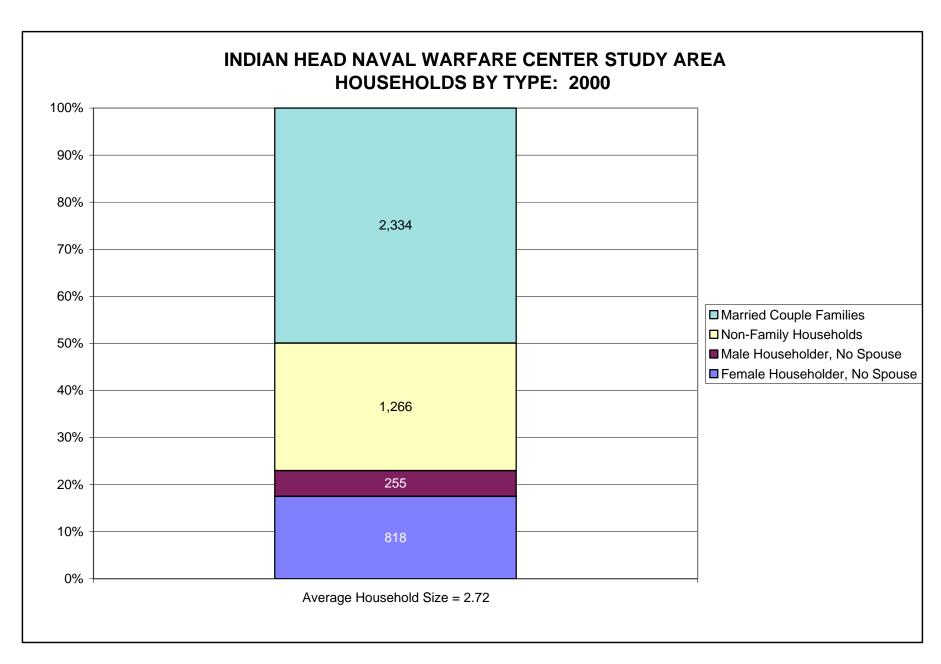
Study Area

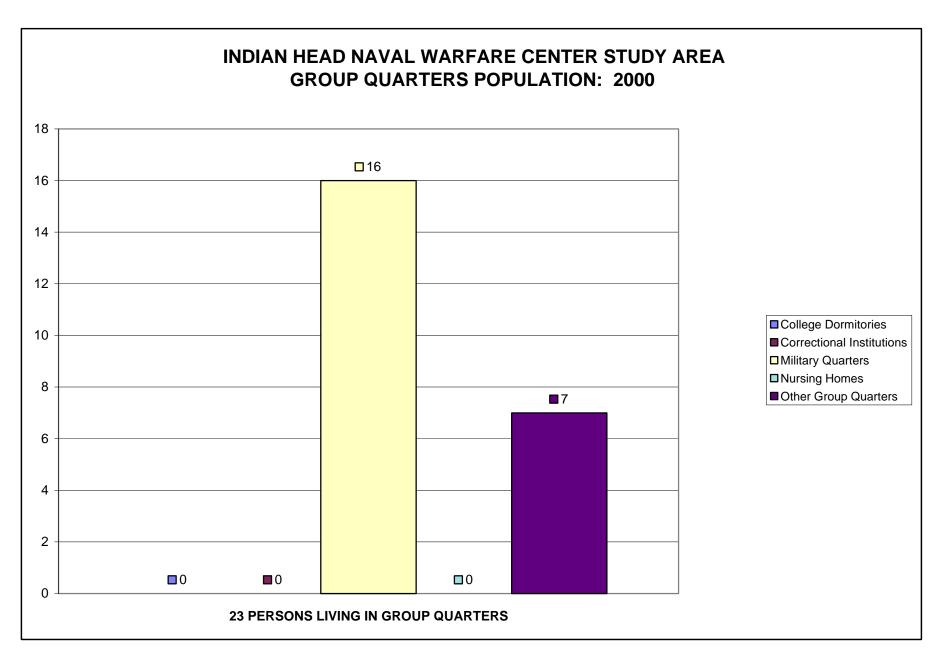
5 0 5 Miles

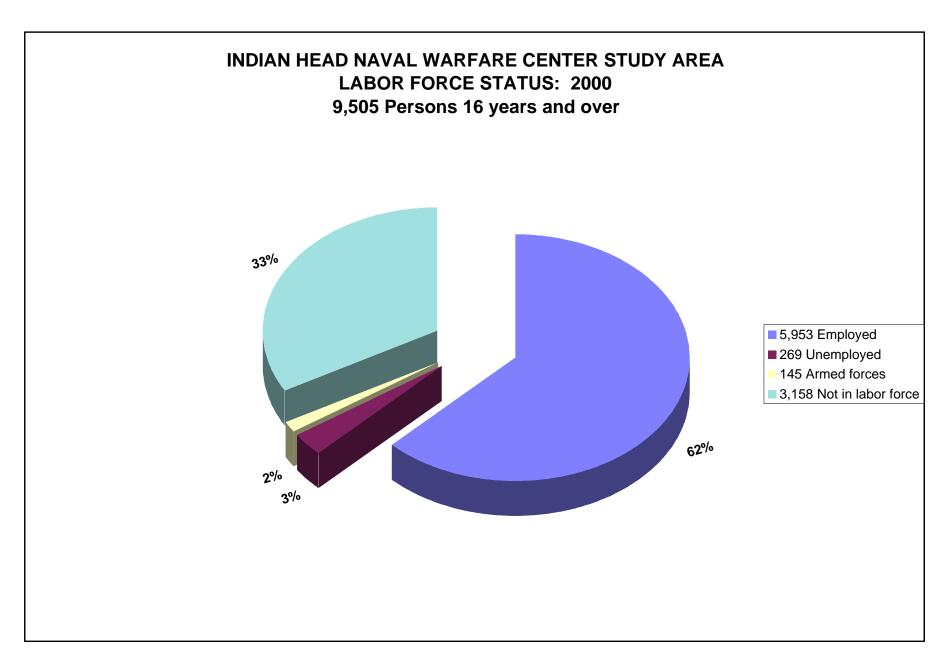


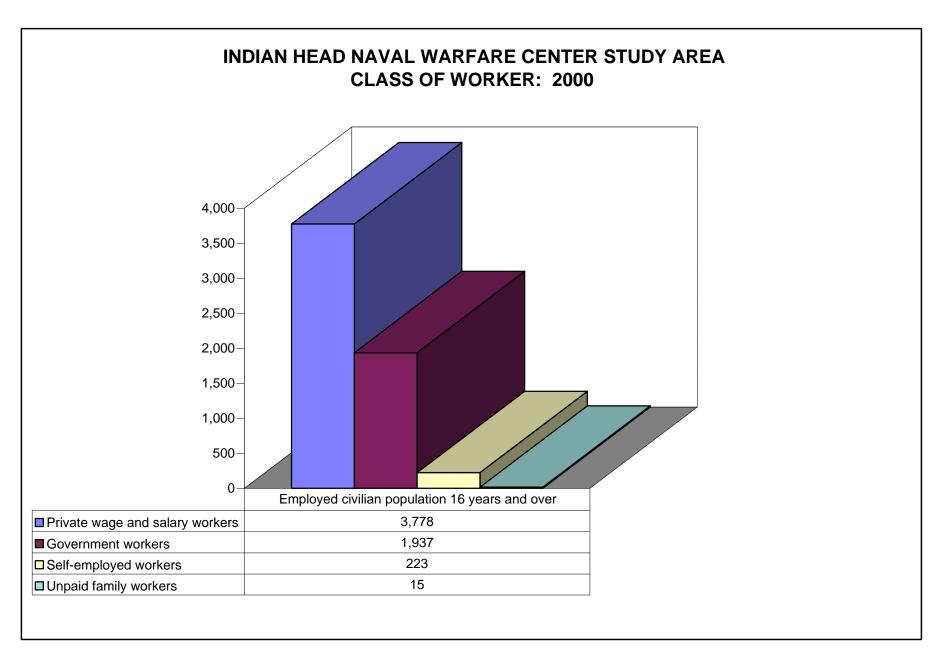


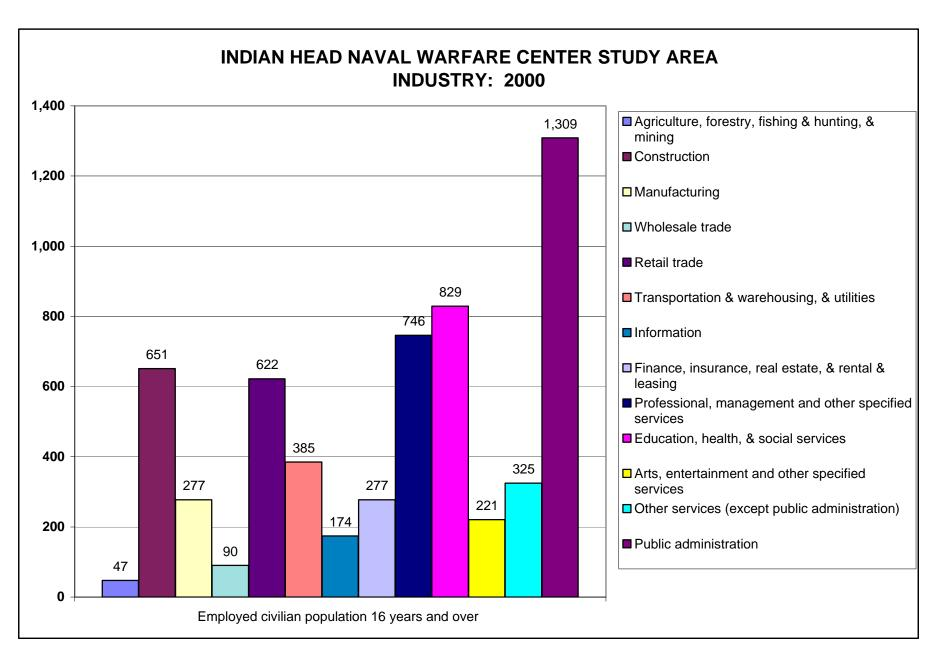


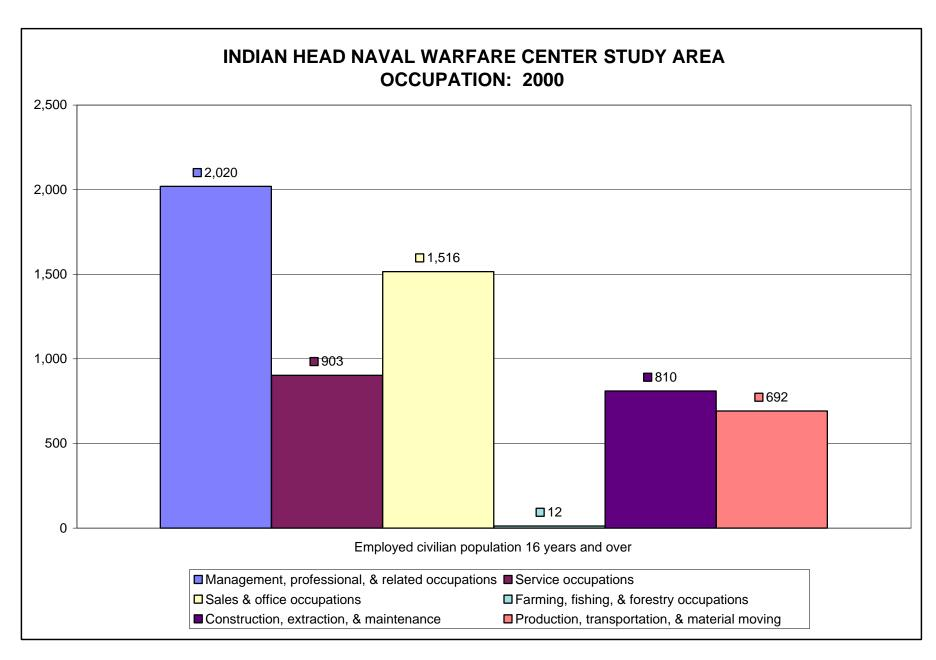


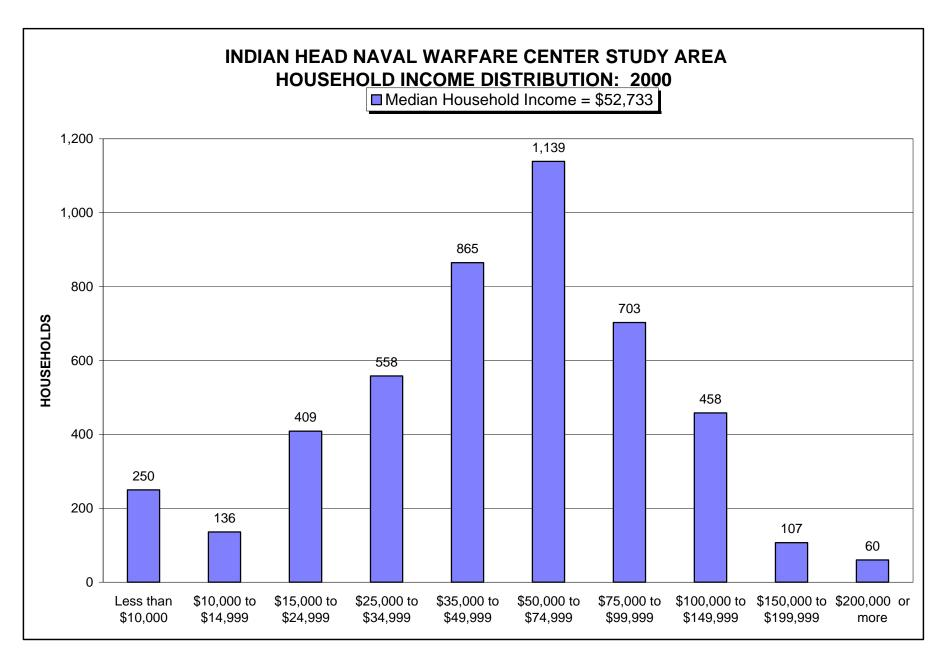


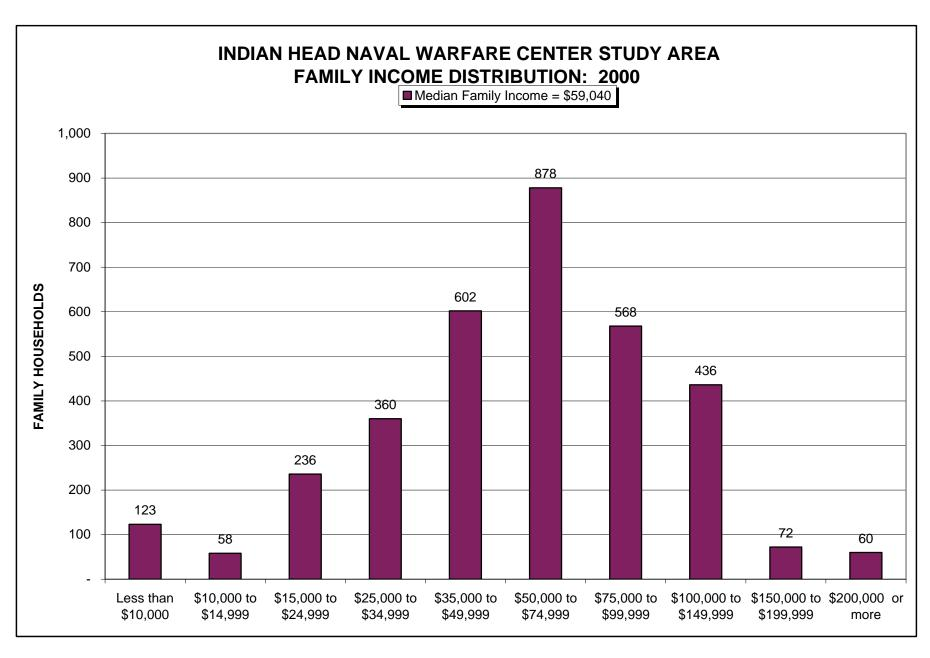


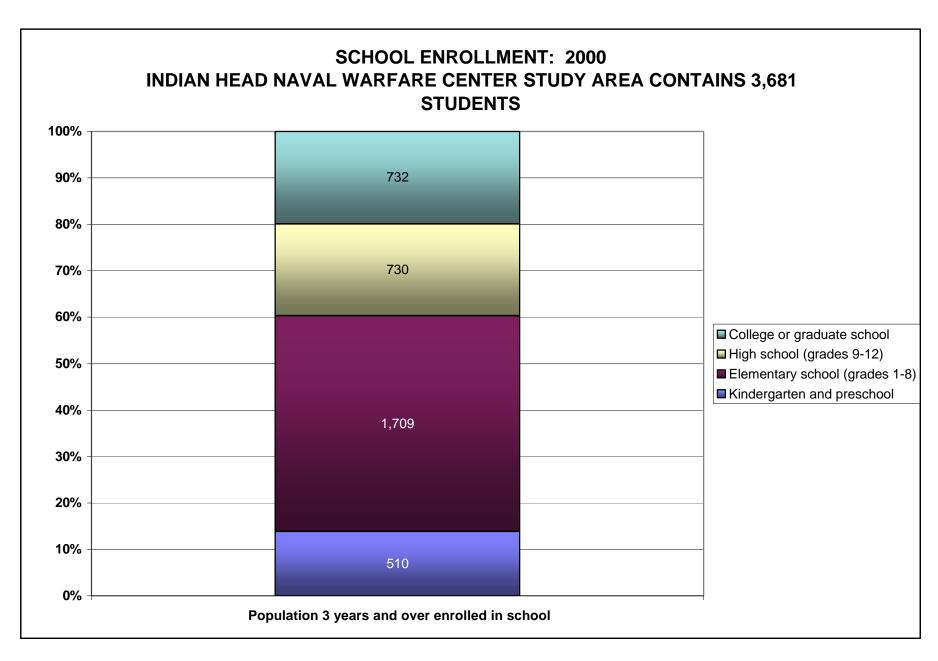


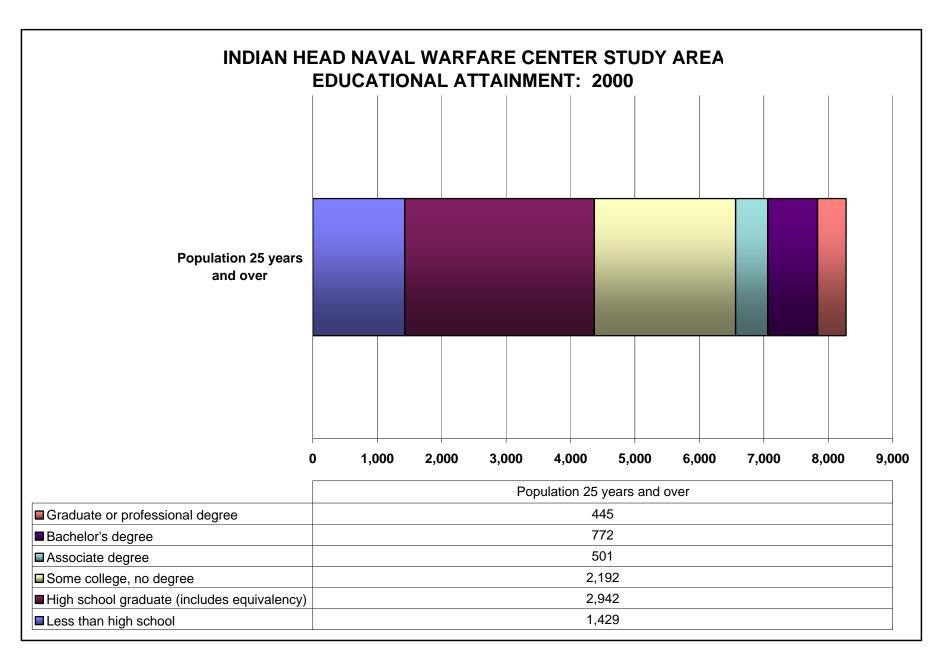


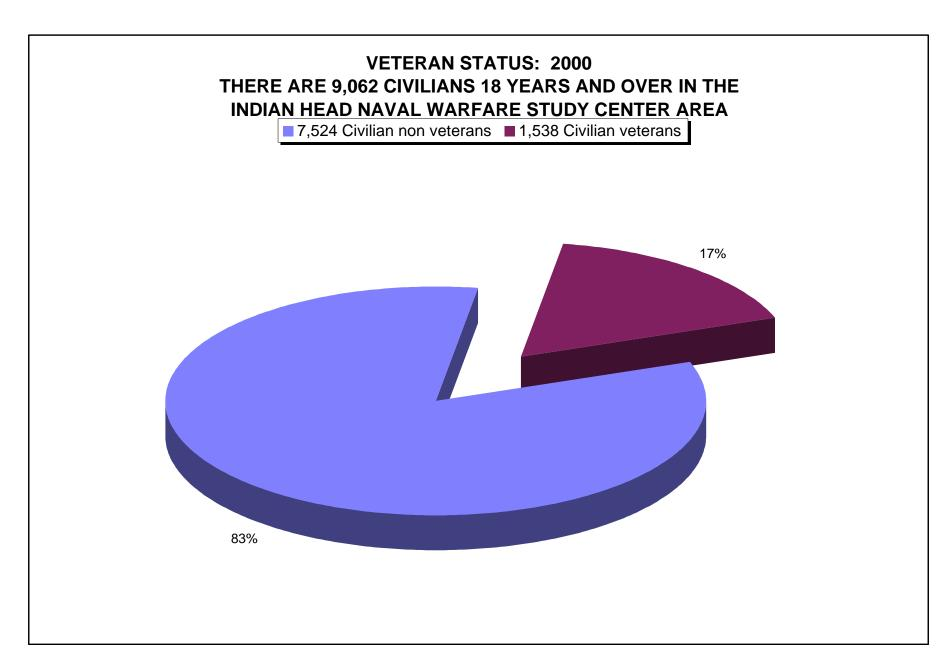


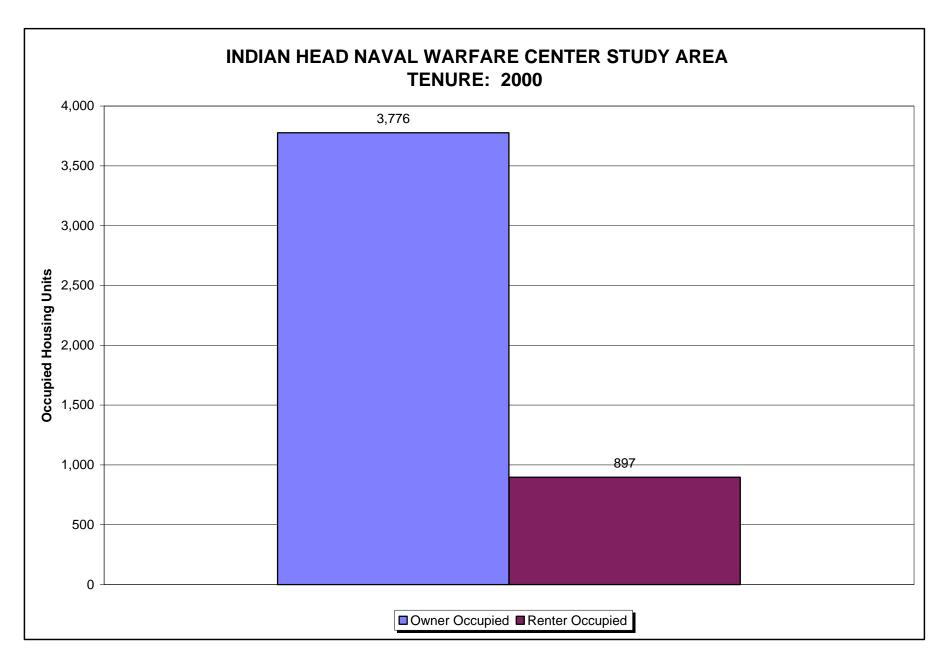


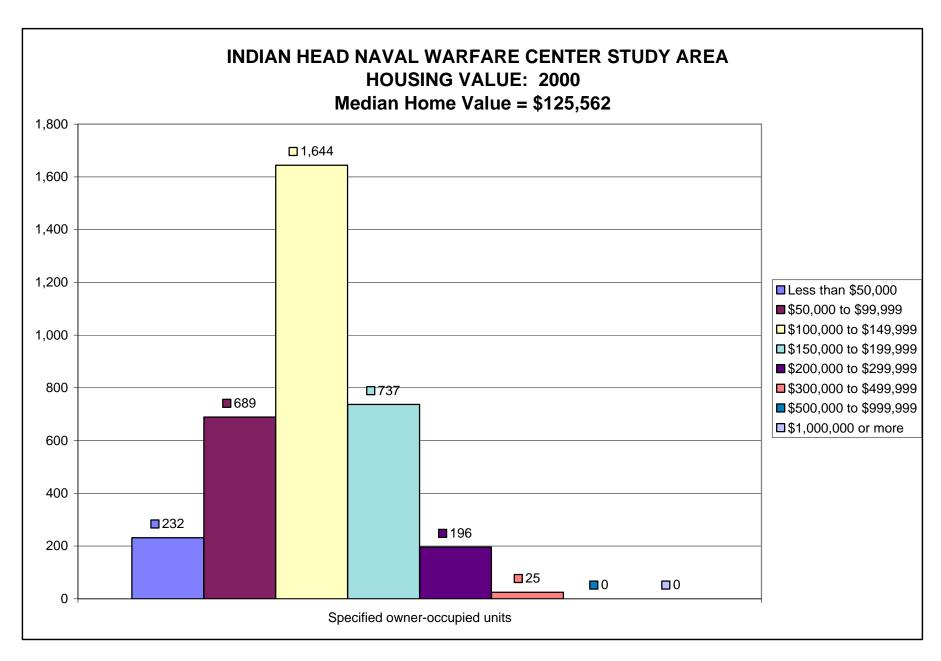


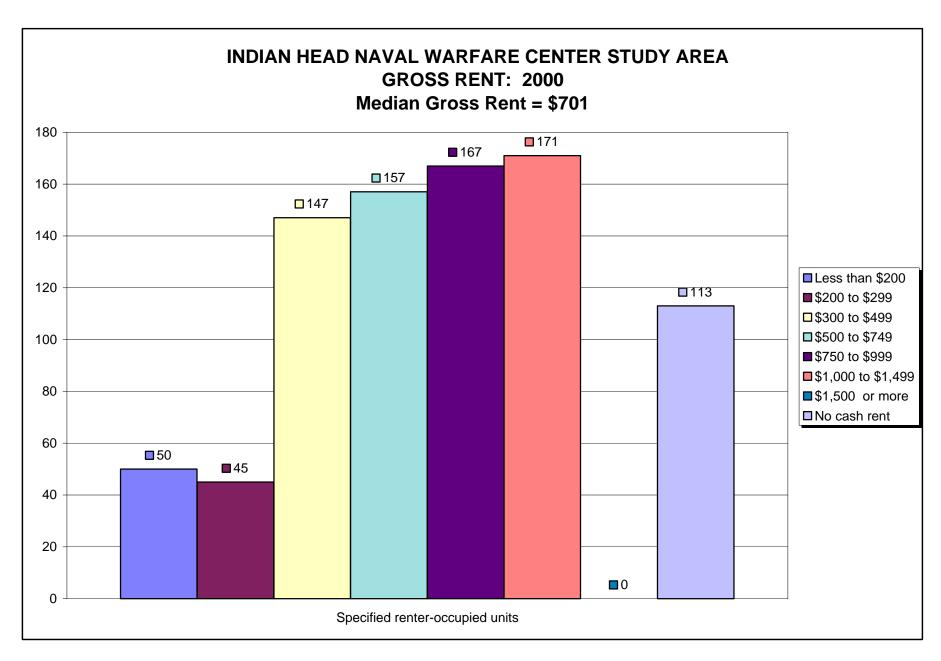


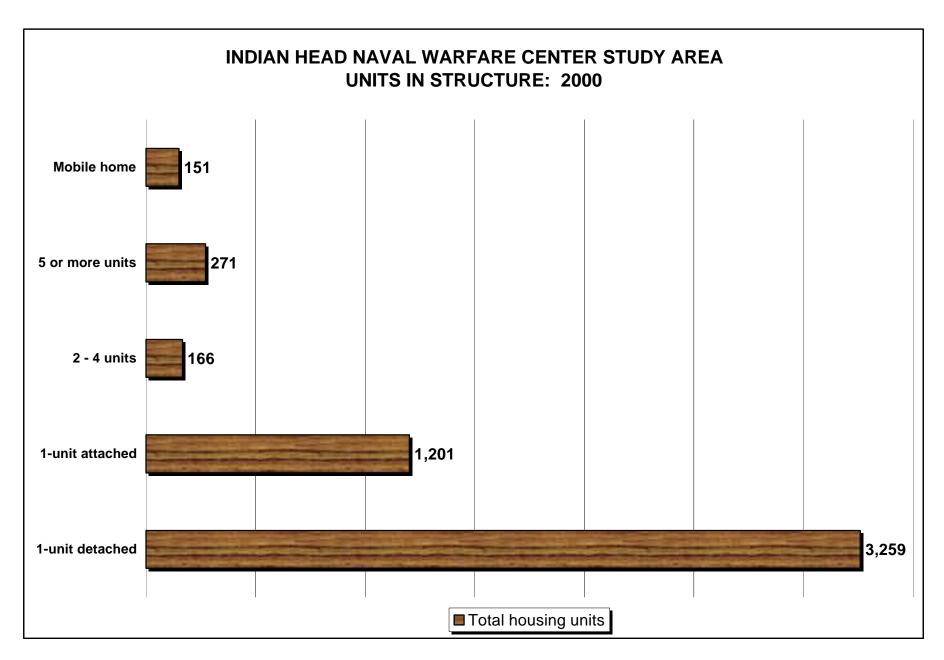


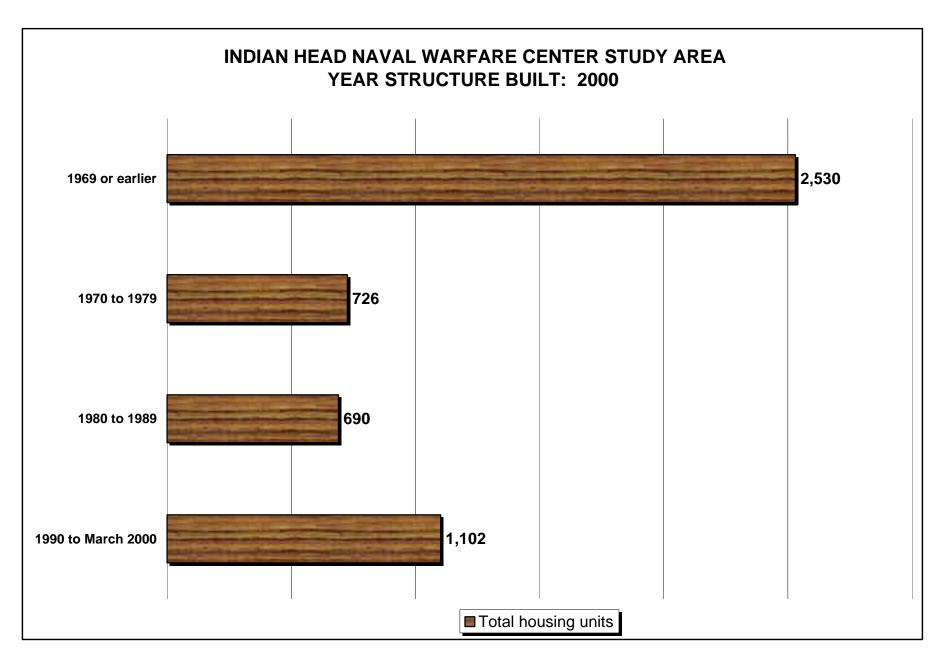










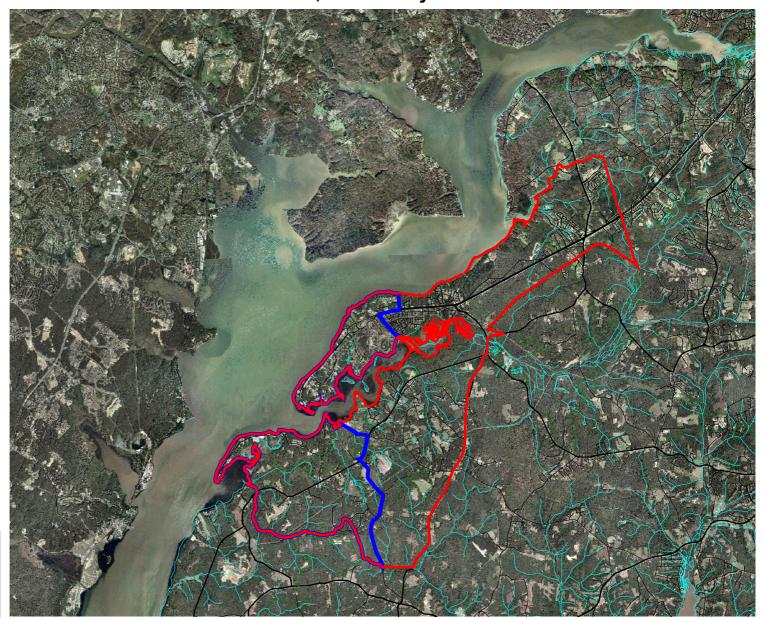


Prepared by the MD Department of Planning, Planning Data Services. Source: U. S. Department of Commerce, Bureau of the Census.

Characteristics of Persons Working in the

Indian Head Naval Warfare Center Study Area

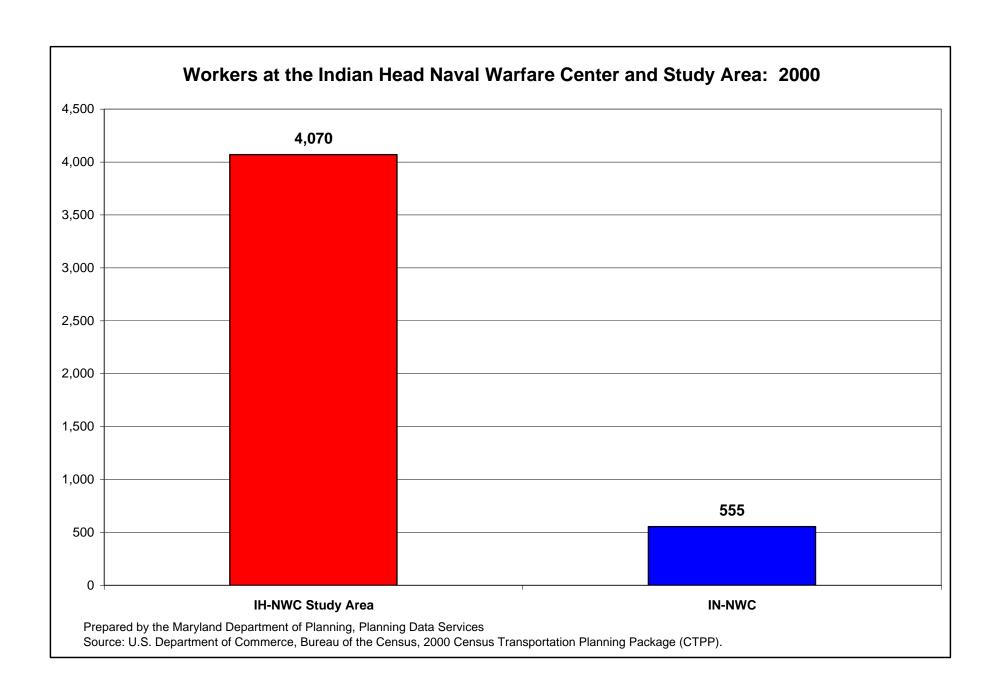
Reference Map - Indian Head Naval Warfare Center Census 2000, Workers by Place of Work

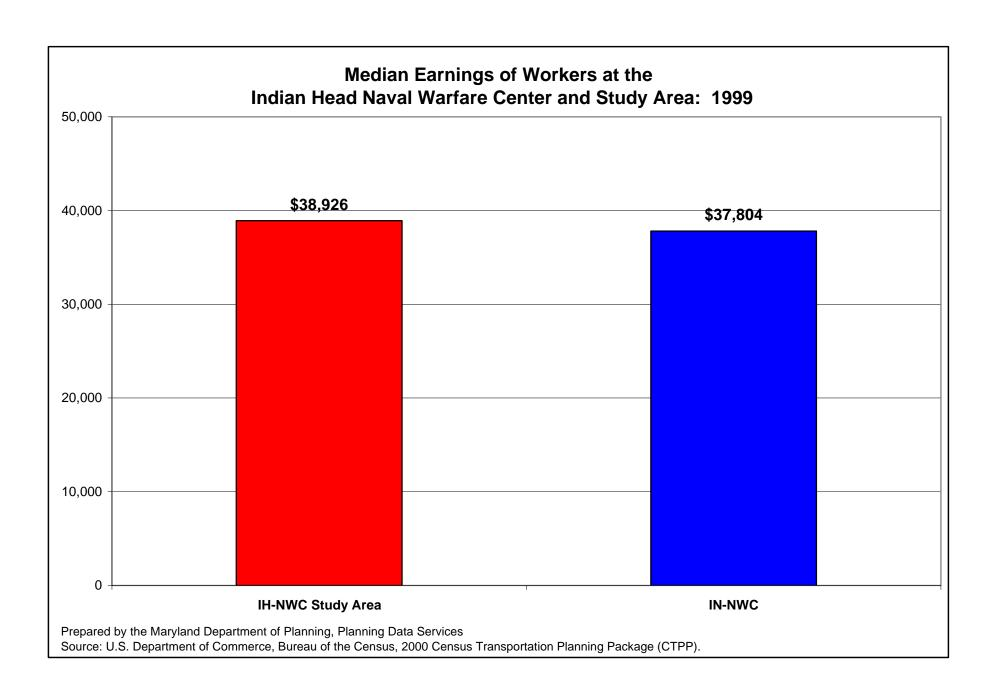


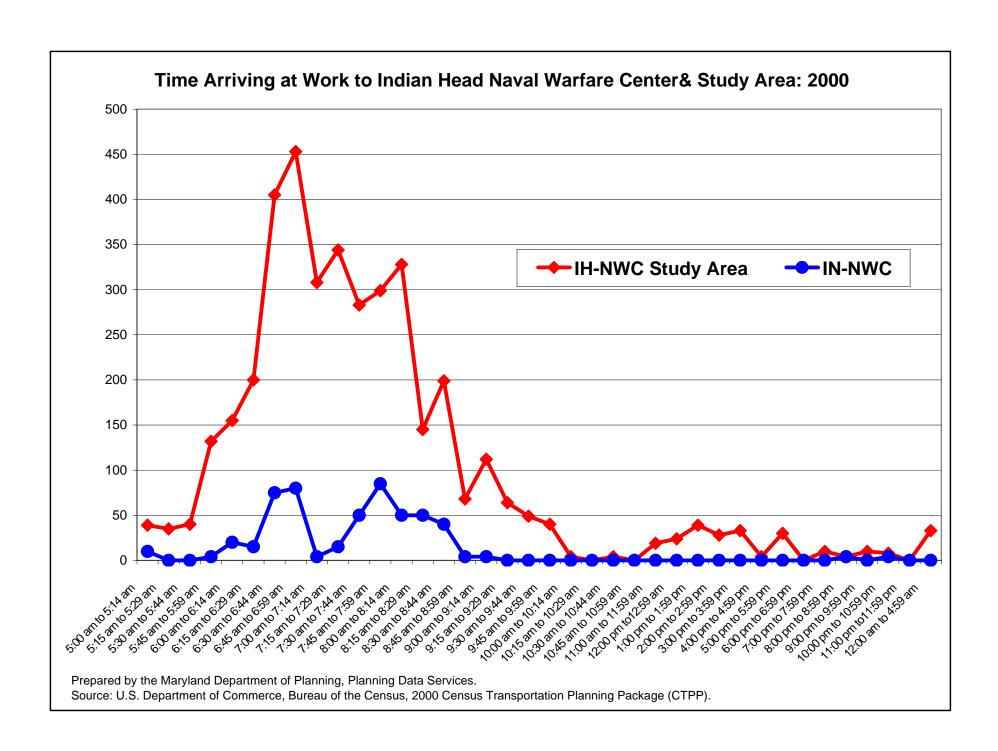


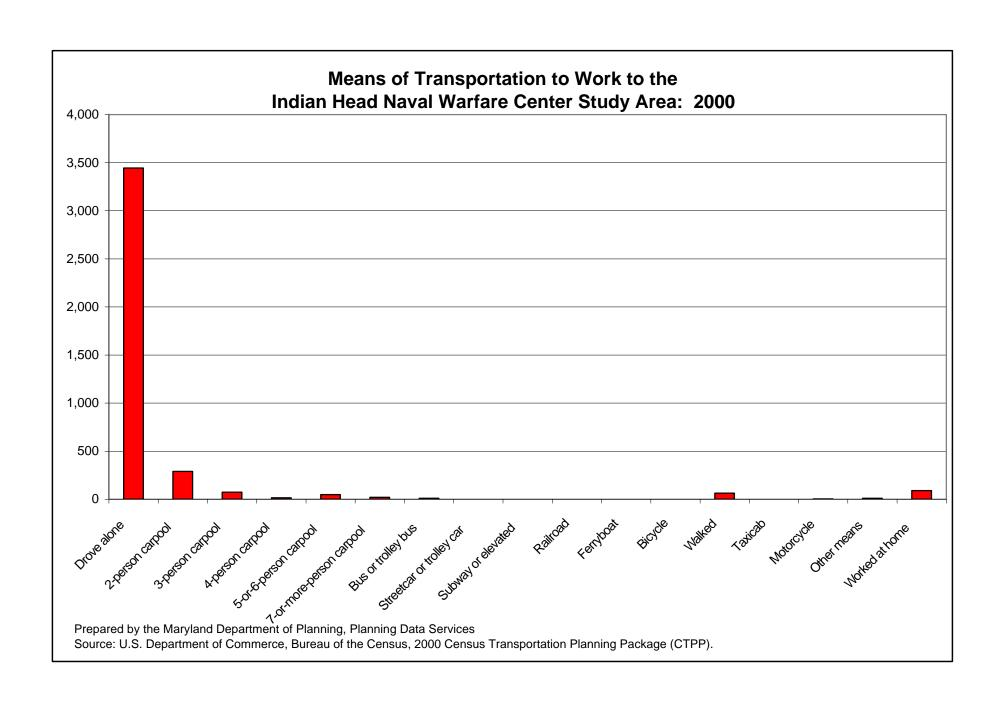
5 Miles

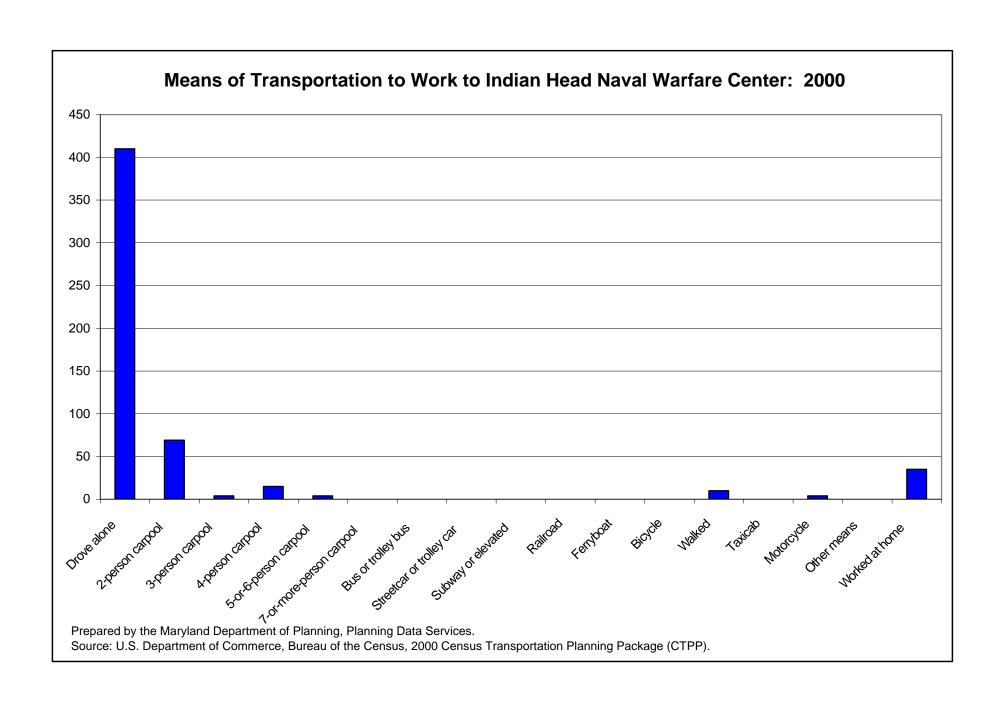


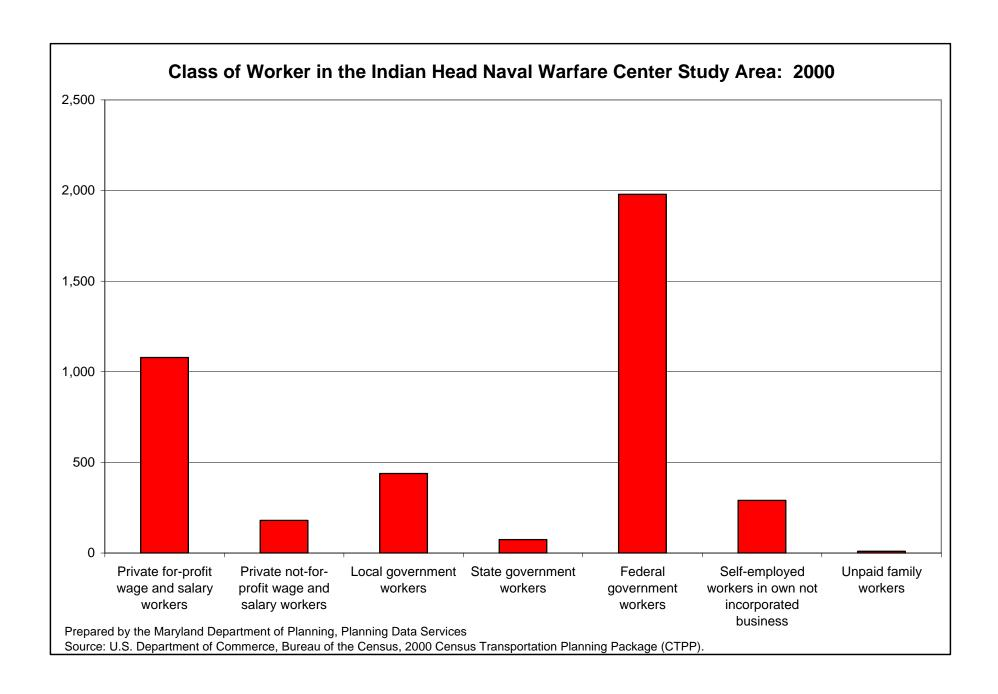


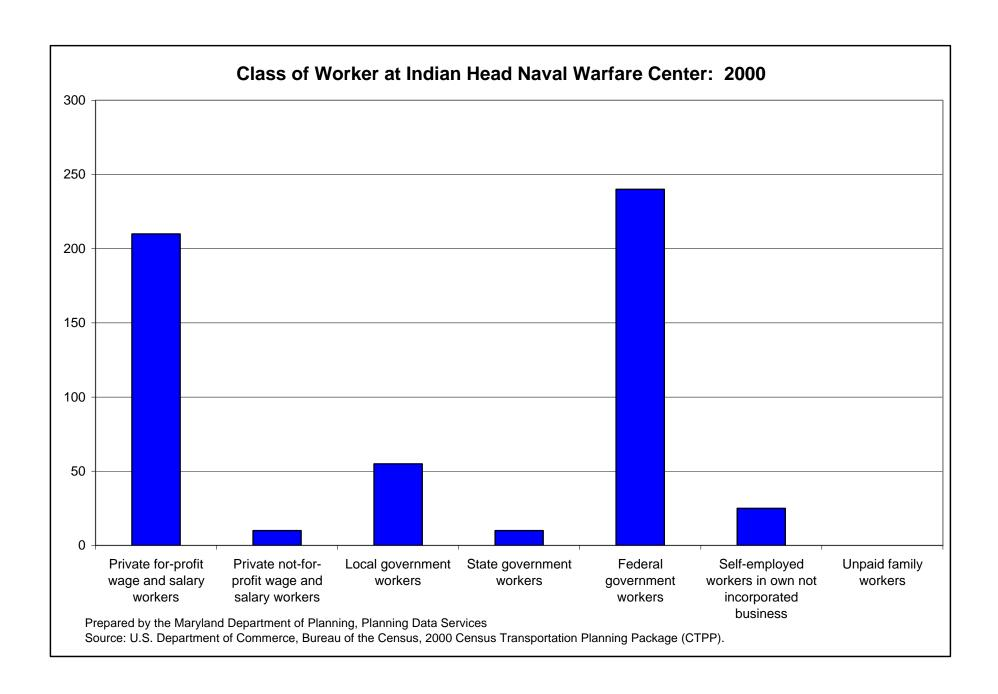


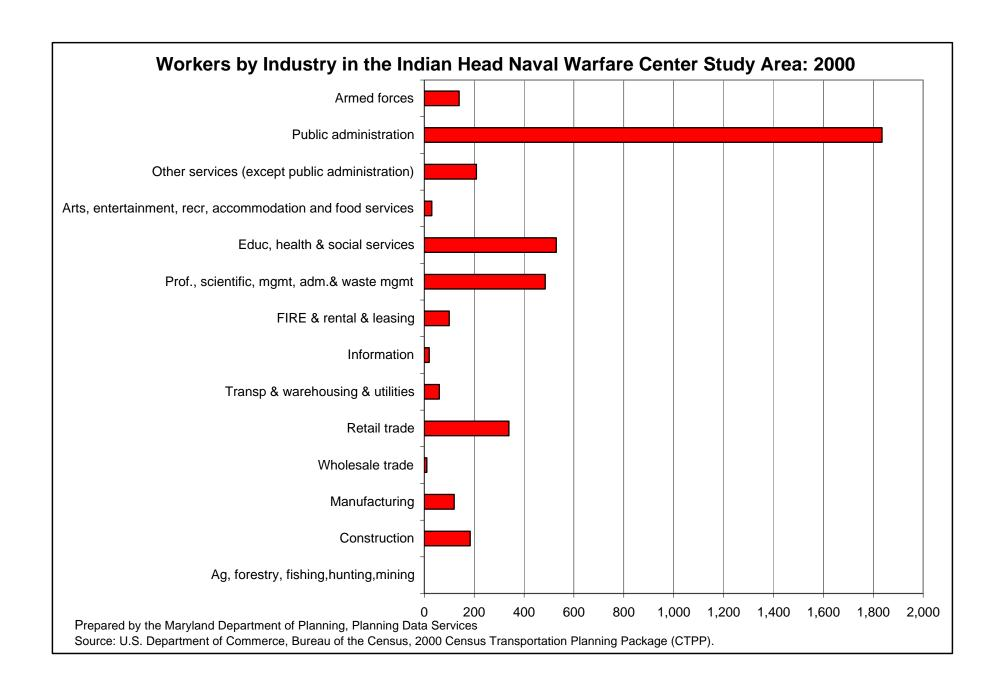


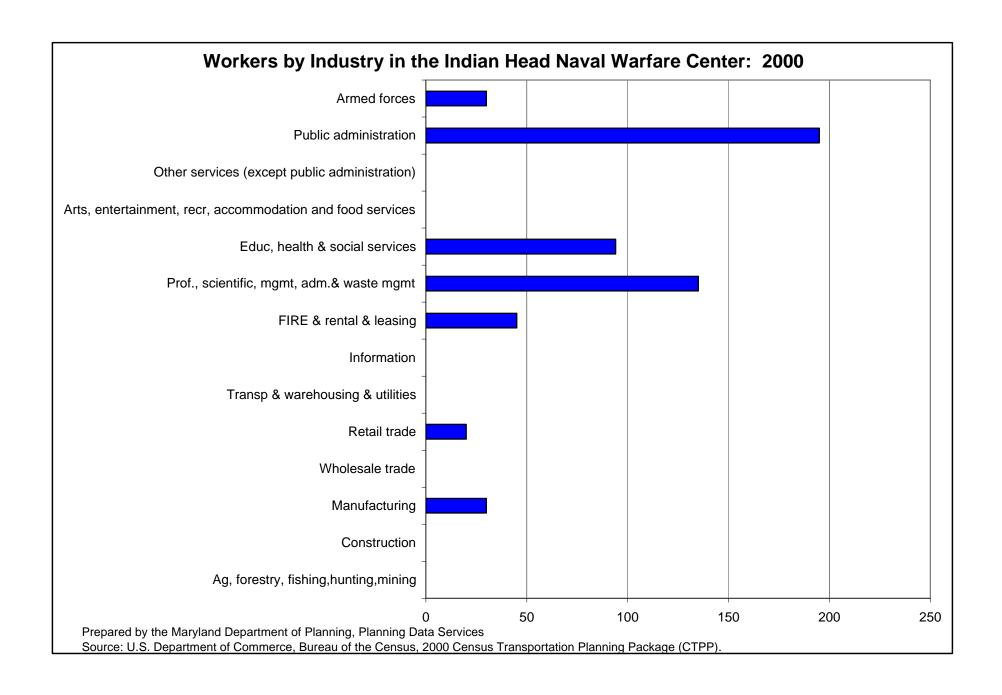


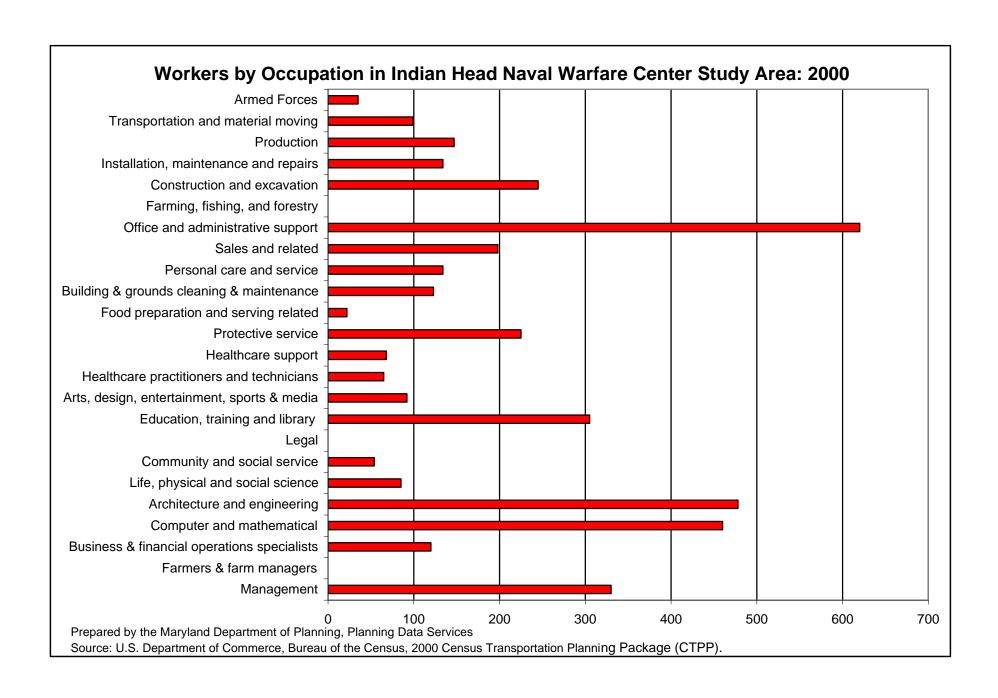


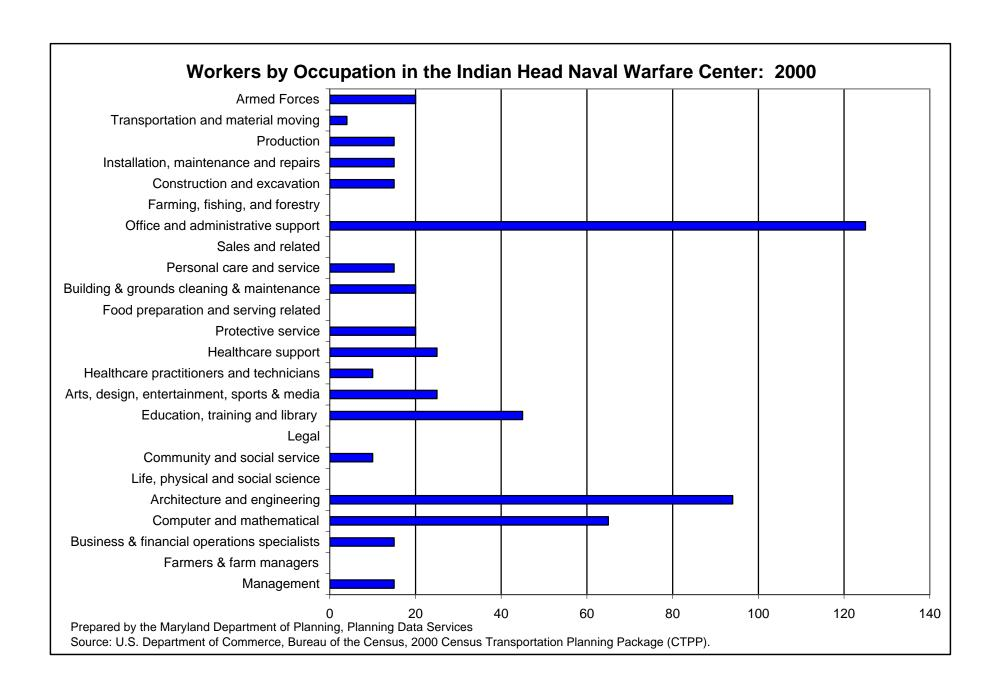












Projections of Persons, Households and Jobs in the

Indian Head Naval Warfare Center Study Area

Reference Map - Indian Head Naval Warfare Center Projections of Persons, Households & Jobs (Place of Work), 2000 - 2025



Study Area
Base Area

5 0 5 Miles

