

# MILITARY INSTALLATION AREA PROFILES

Supporting Maryland's Military Communities



#### Military installation Study Areas

Aberdeen Proving Grounds
Andrews Air Force Base
Army Research Lab, Adelphi
Coast Guard Yard
Fort Detrick
Fort Meade
Indian Head Naval Warfare Center
Naval Surface Warfare Center, Carderock
National Naval Medical Center\*

Patuxent Naval Air Station
Walter Reed Medical Center\*

\*combined into one study area because of locations

#### **MDP Staff Contributors**

Aaron Tomarchio

Mike Paone

Mike Lettré

Mark Goldstein

Jesse Ash

Jane Traynham

Tom Nasuta

Melissa Appler

Amy Chen

Karen Maisenhalder

Kate Ellis

Mark Praetorius

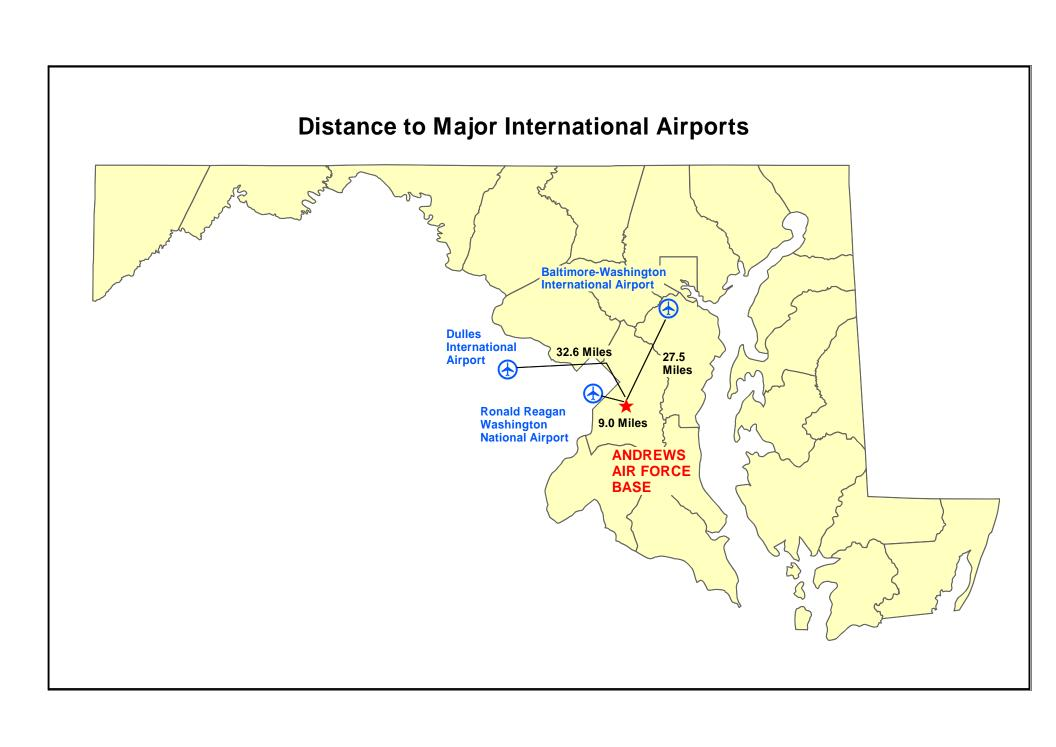


301 West Preston Street, Suite 1101
Baltimore, Maryland 21201
410-767-4500 Toll free: 1-877-767-6272 TTY Users: Maryland Relay

www.mdp.state.md.us

# **Andrews Air Force Base Study Area**





# Andrews Air Force Base Study Area

Location

Miles to Baltimore: 36.5
Miles to D. C.: 10.4
Miles to BWI Airport: 27.5
Miles to Reagan Nat. Air.: 9.0
Miles to Dulles Airport: 32.6

#### **Population**

2000 153,672 2025 178,504

US Bureau of the Census & Metropolitan Washington COG Round 6.3 Forecasts



#### **Median Housing Value**

Sales \$185,000 Assessed \$158,750

MD PropertyView, & Sales file, 2003

#### **Median Income**

Households \$ 57,364 Families \$ 63,268

US Bureau of the Census, 2000 Census

Andrews Air force Base is located in Prince Georges County just outside of the Capital Beltway. This is a highly developed area with surrounding uses that include residential, commercial and office. There is a significant amount of ongoing road construction to improve access to the base including additional lanes and improved ramps to and from the Beltway. The base is within a County Priority Funding Area.

#### **Employment**

#### Class of Worker (by place of work - 2000)

Total	51,280
Private wage and salary workers	28,964
Local government workers	3,482
State government workers	1,031
Federal government workers	13,762
Self-employed workers & unpd family	3,978

US Bureau of the Census, Census Transportation Planning Package, 2000

#### Workers by Industry (by place of work - 2000)

Total	51,280
Educ., health & social services	8,623
Public administration	7,699
Retail trade	6,171
Armed forces	4,978
Construction	4,839
Prof., scientific, mgmt, adm, & waste mgmt	4,318
Other services (exc. public admin)	3,174
Other	11,416

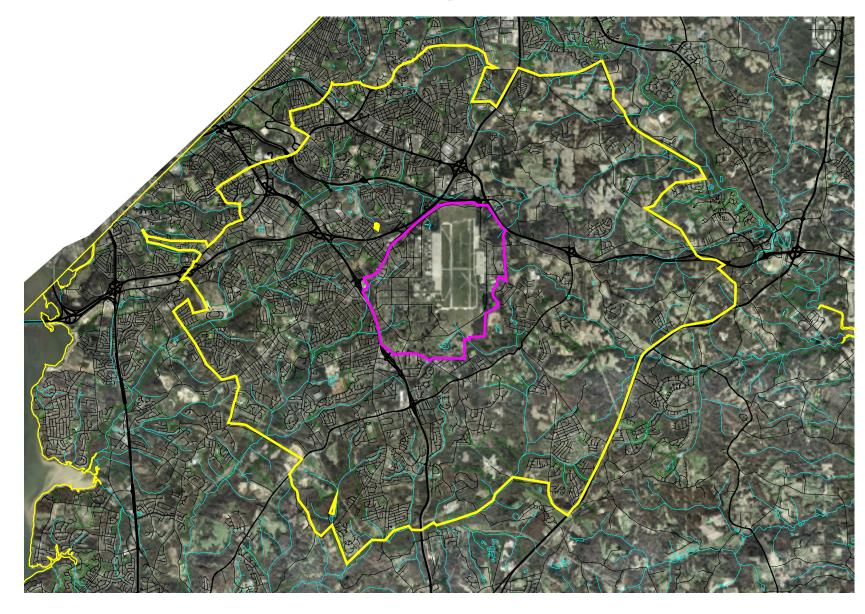
US Bureau of the Census, Census Transportation Planning Package, 2000

# **Overview Maps, Housing and Schools:**

Aerial Imagery
Year Built for Residential Single Family Units
Housing Charts
2002 Land Use
Priority Funding Area
Generalized Zoning
Sewer Service
School Locations
School Chart

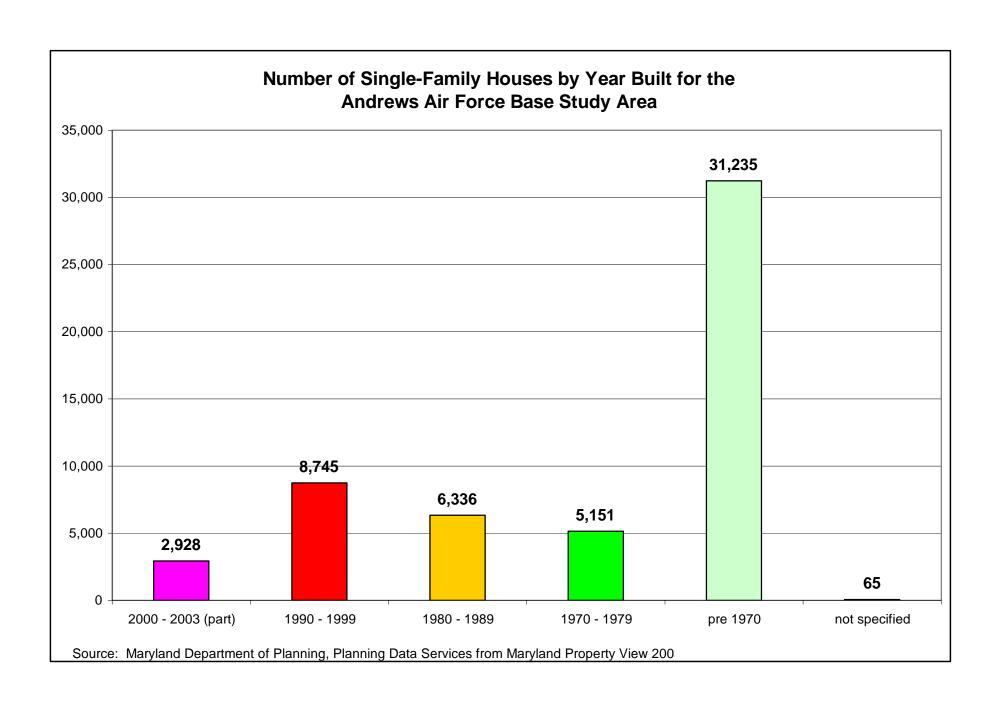
For the Andrews Air Force Base Study Area

# **Andrews Air Force Base - Aerial Image 2002**

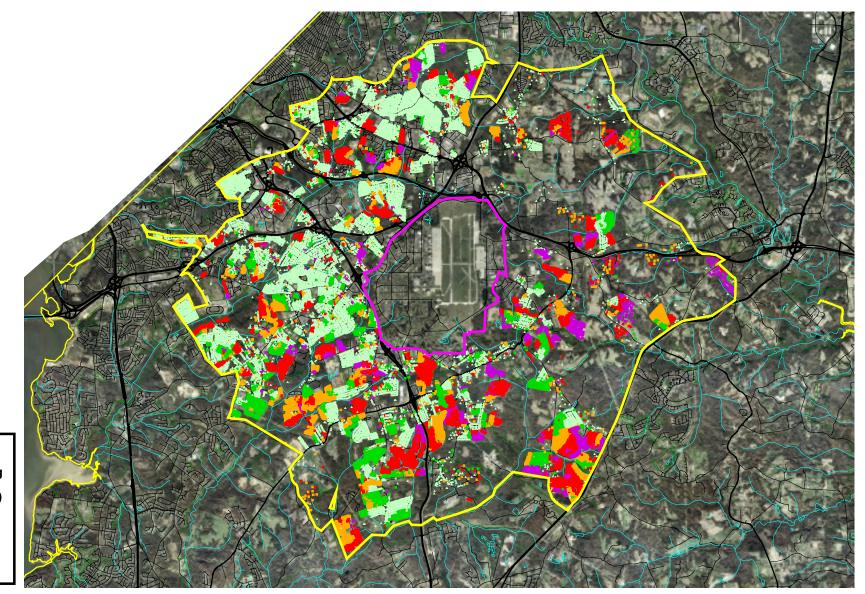








## Andrews Air Force Base - Year Built, Single Family Housing, 2002 Aerial Image



Year Built, Single Family Housing

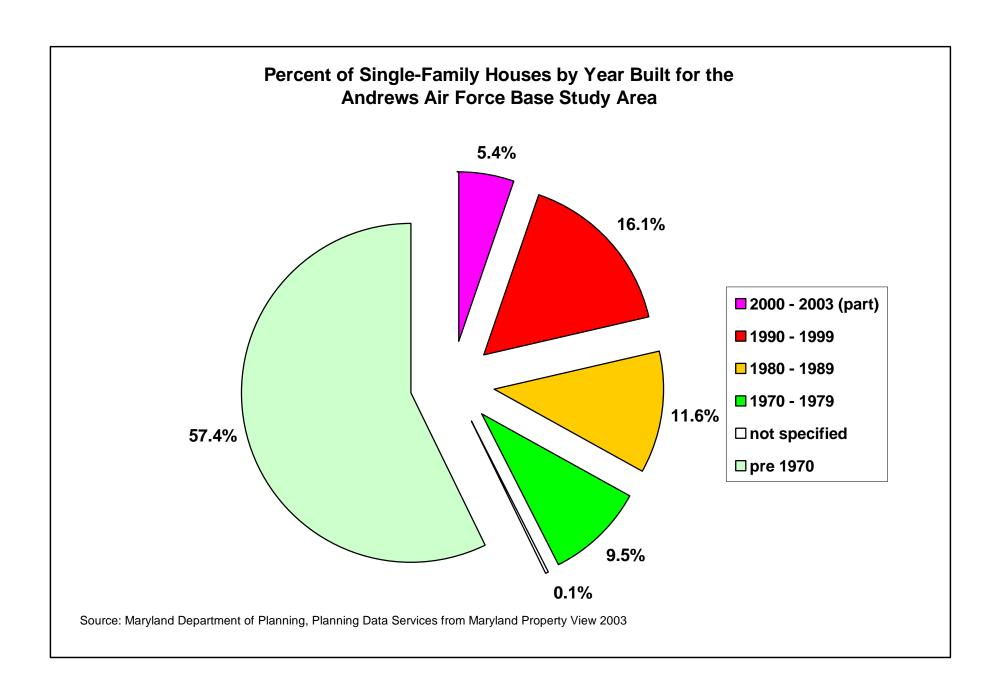
- 2000 2003 (part) 1990 1999

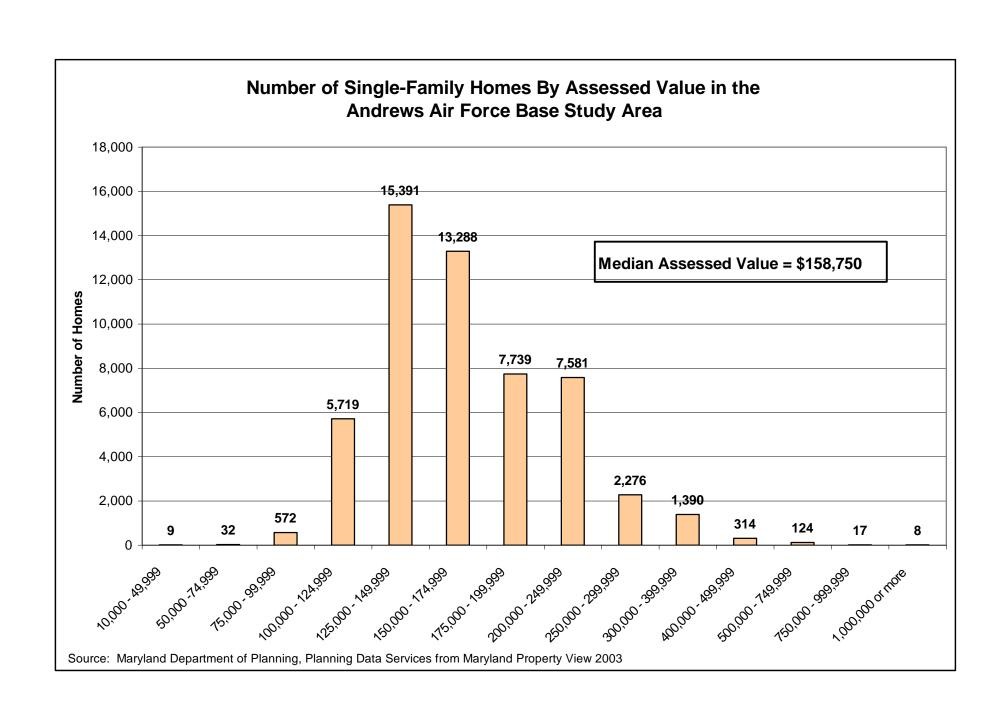
- 1980 1989 1970 1979
- 1969 or earlier

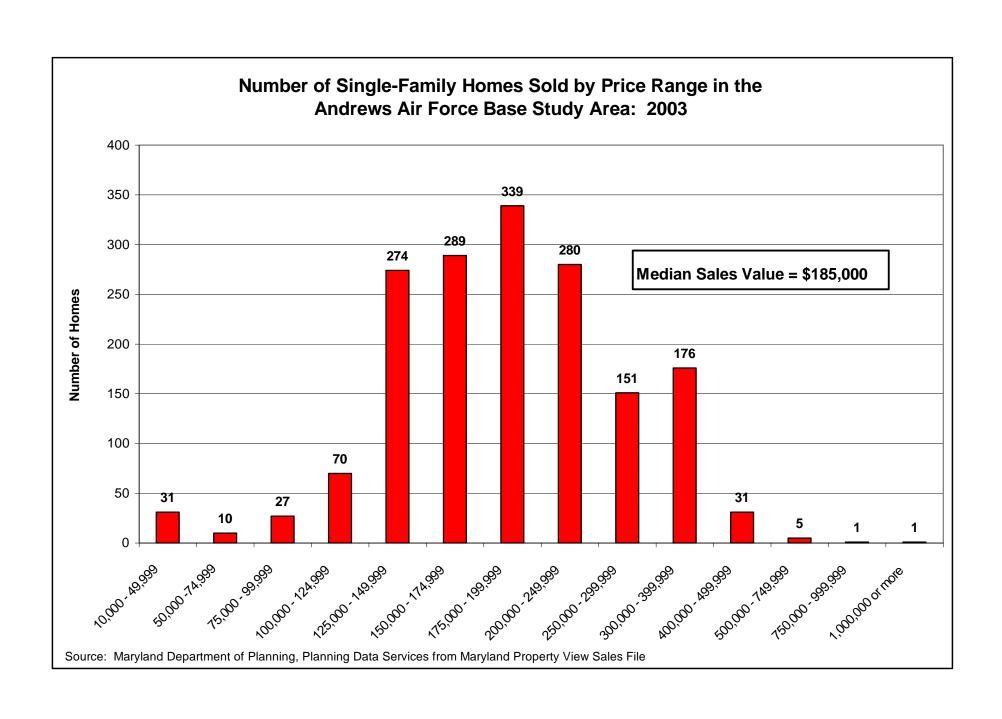




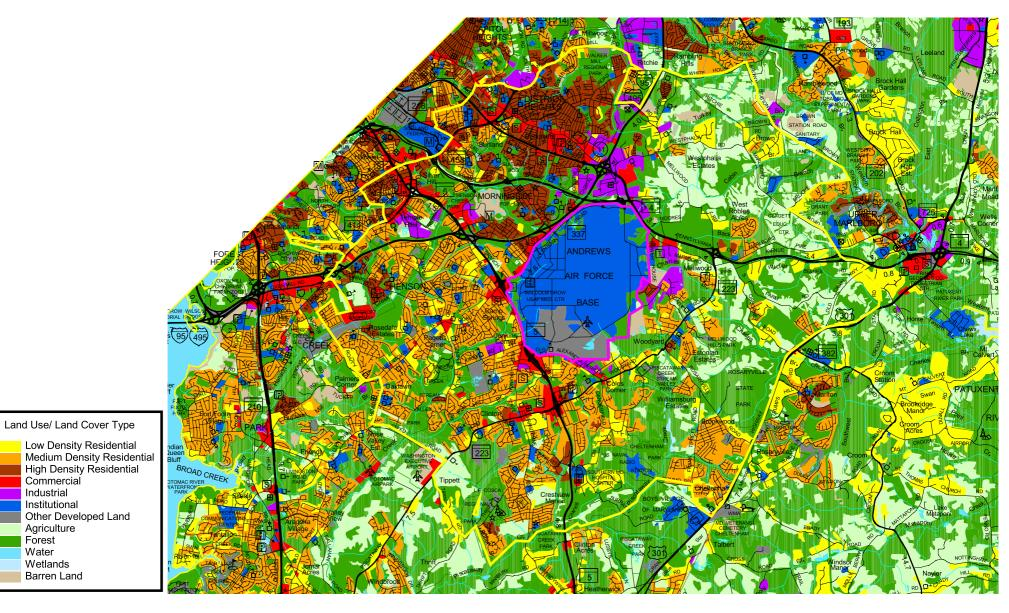








### **Andrews Air Force Base - 2002 Land Use/ Land Cover**



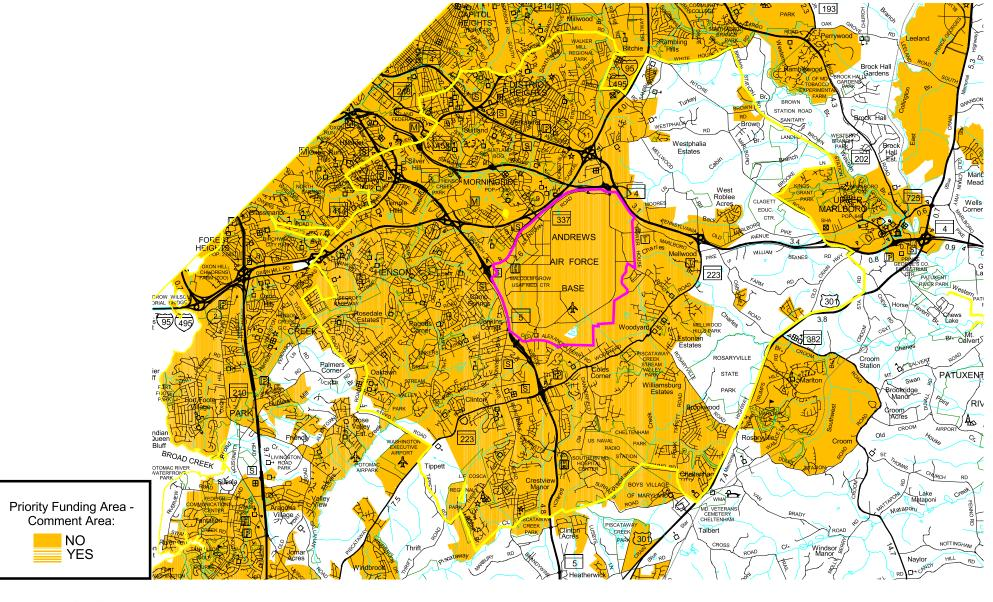


Industrial Institutional

Agriculture Forest Water Wetlands Barren Land



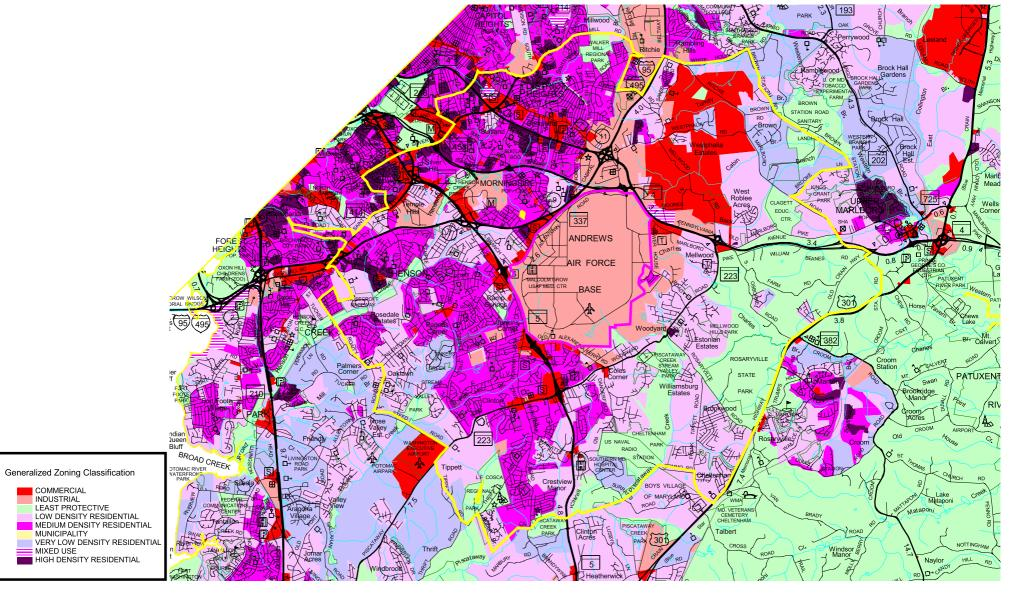
## **Andrews Air Force Base - Priority Funding Area**





5 0 5 Miles

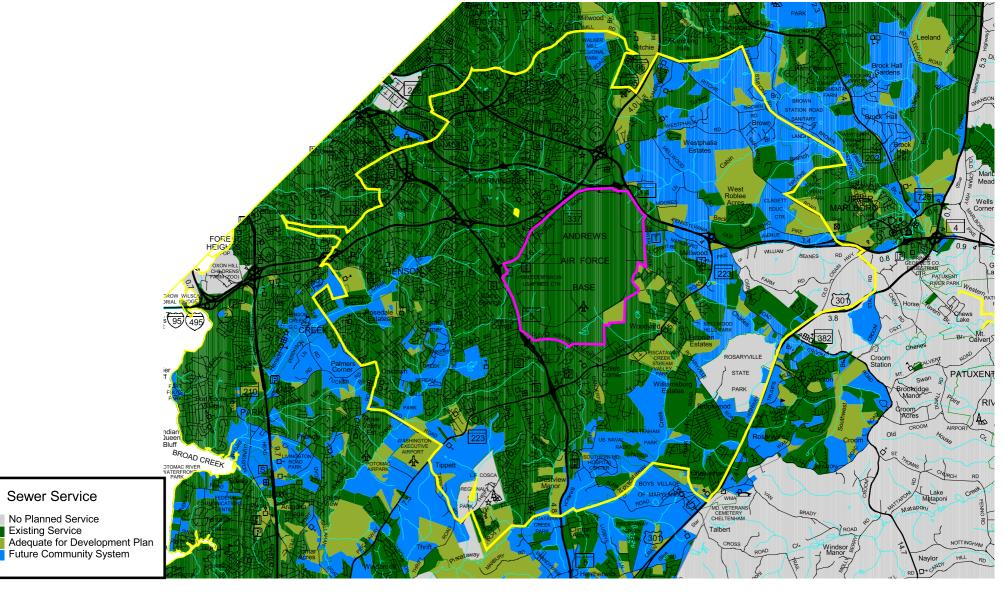
## **Andrews Air Force Base - Generalized Zoning**







### **Andrews Air Force Base - Sewer Service**

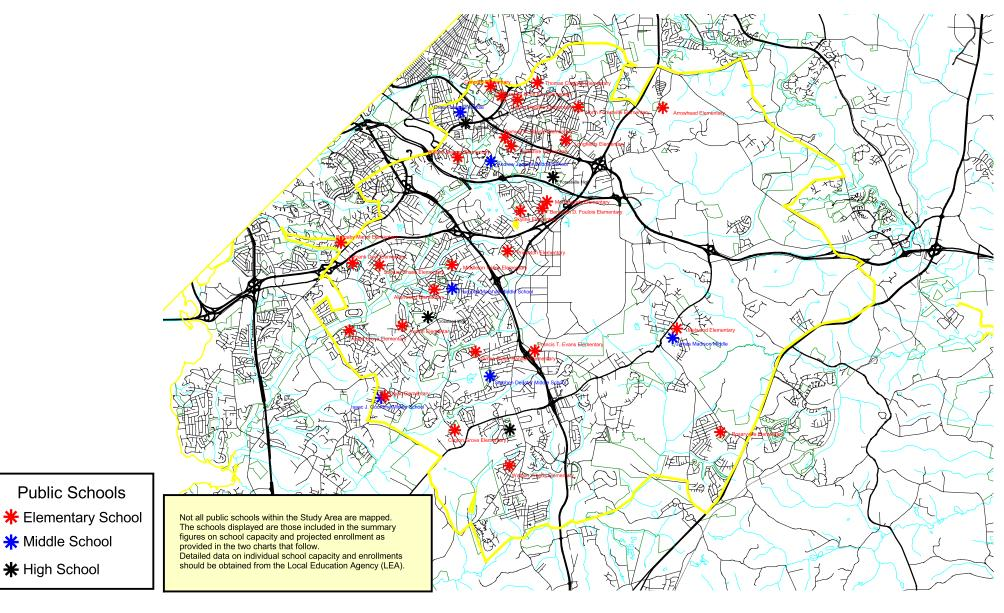




5 0 5 Miles



## **Andrews Air Force Base - Public Schools**



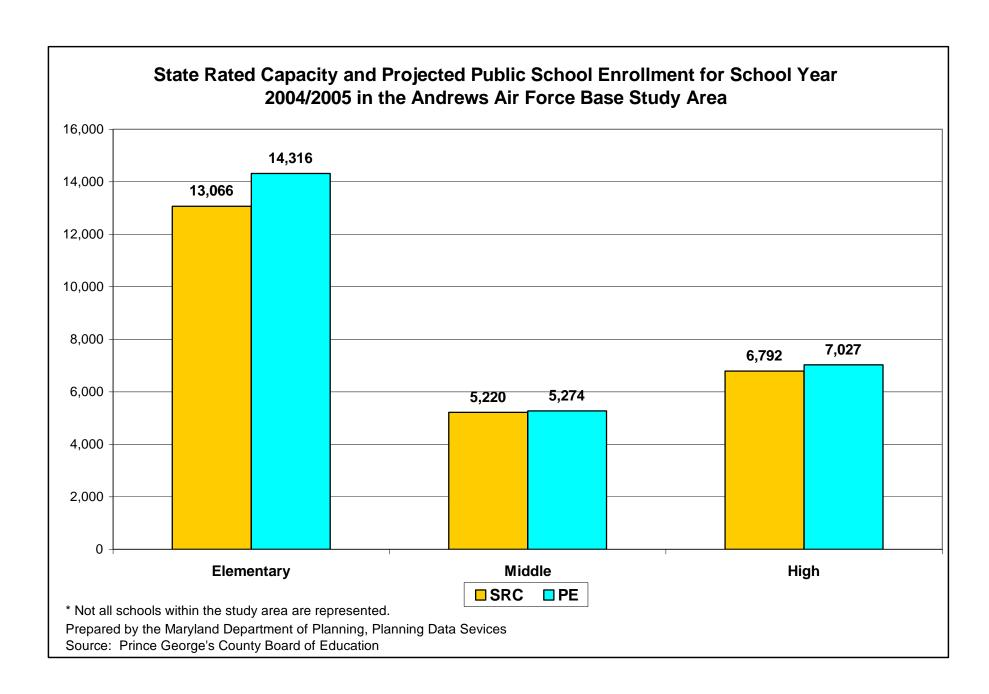


**Public Schools** 

**\*** Middle School

★ High School

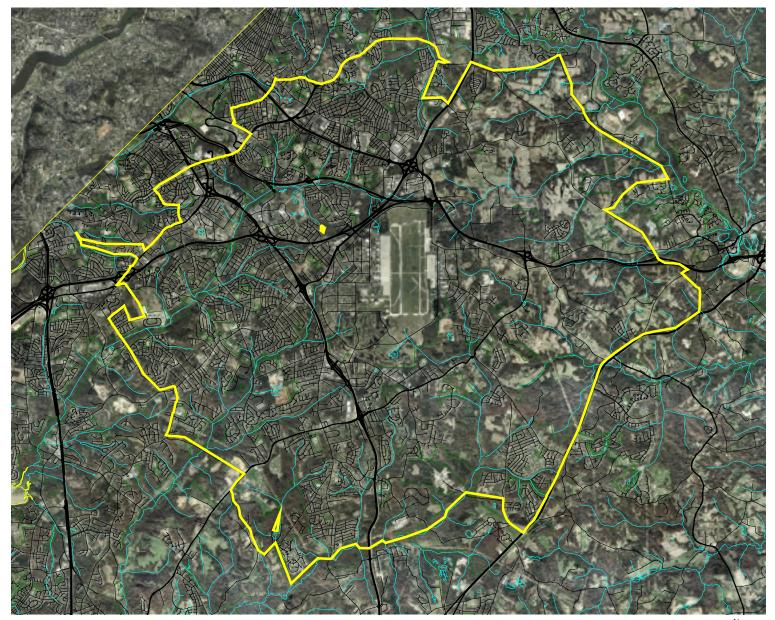
5 Miles



# Demographic Characteristics of Persons Living in the

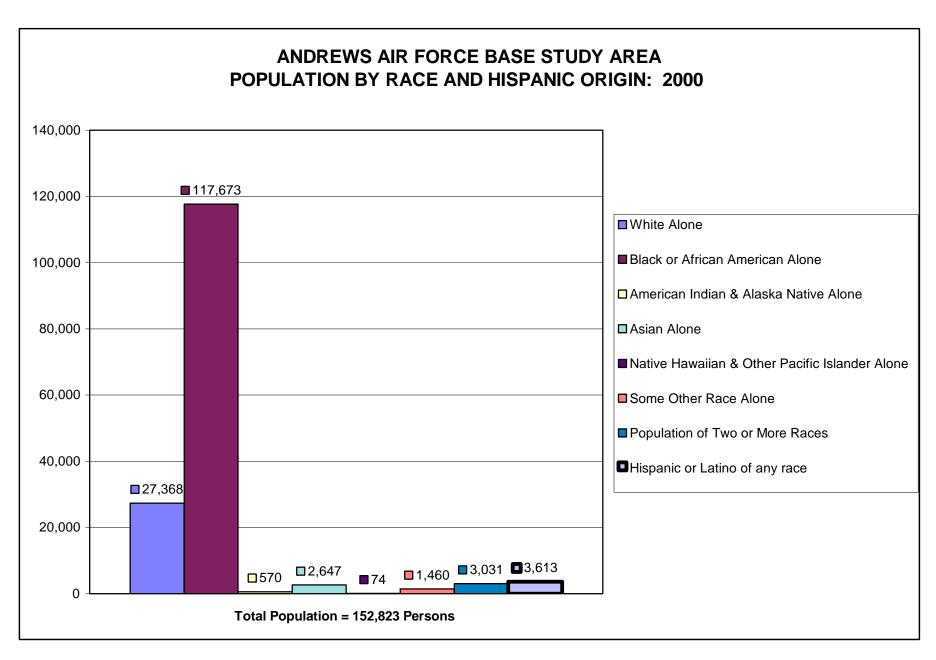
**Andrews Air Force Base Study Area** 

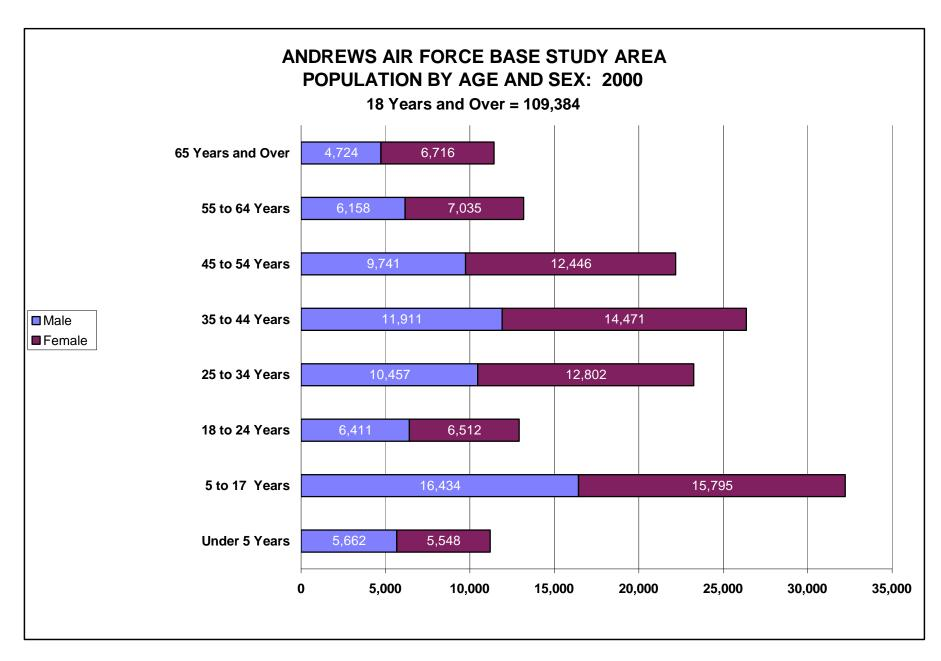
Reference Map - Andrews Air Force Base Census 2000 - Demographic Characteristics by Place of Residence

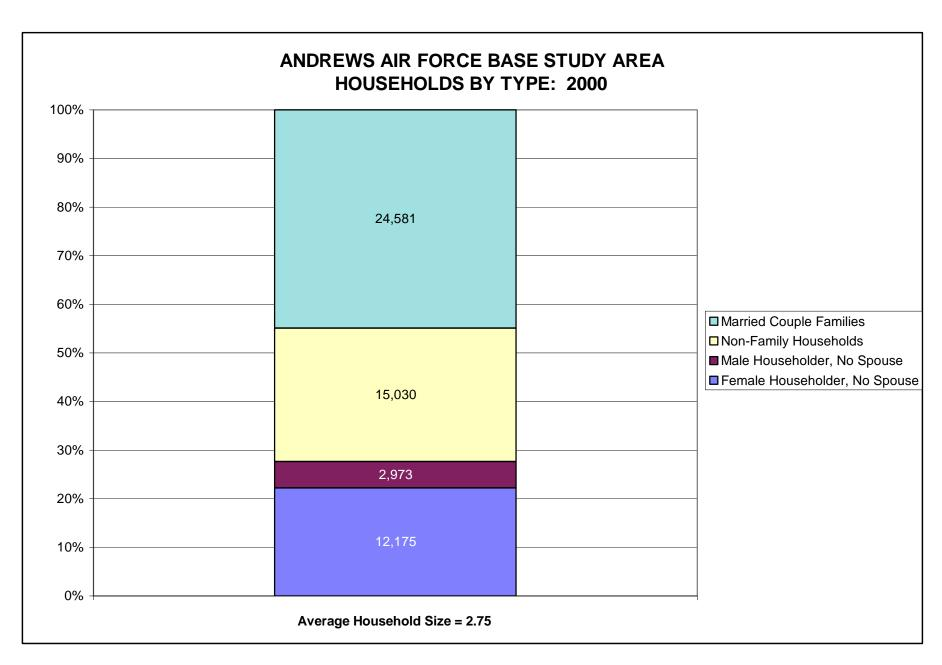


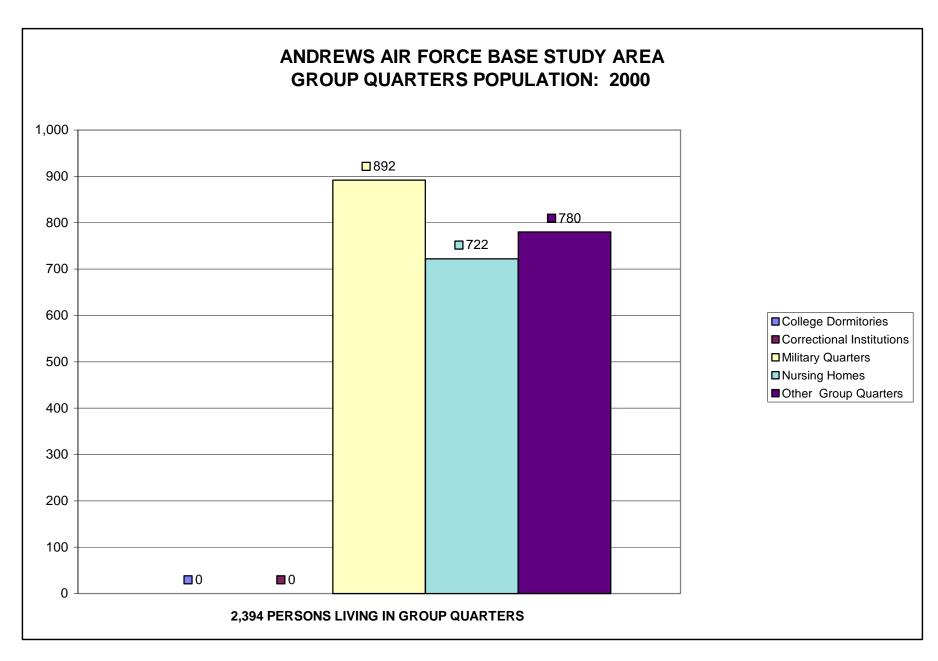
Study Area

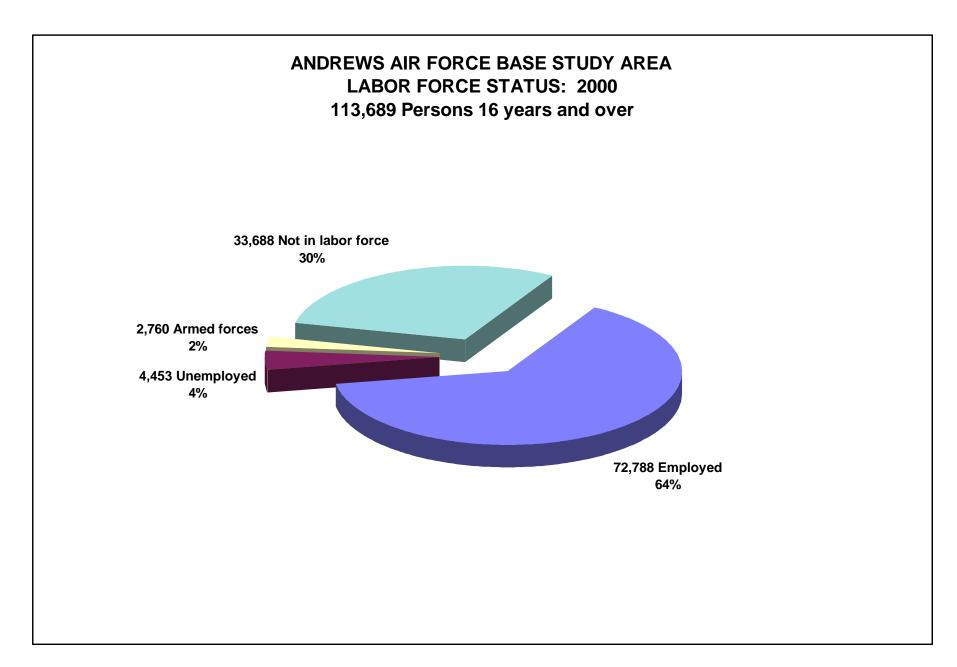
5 0 5 Miles

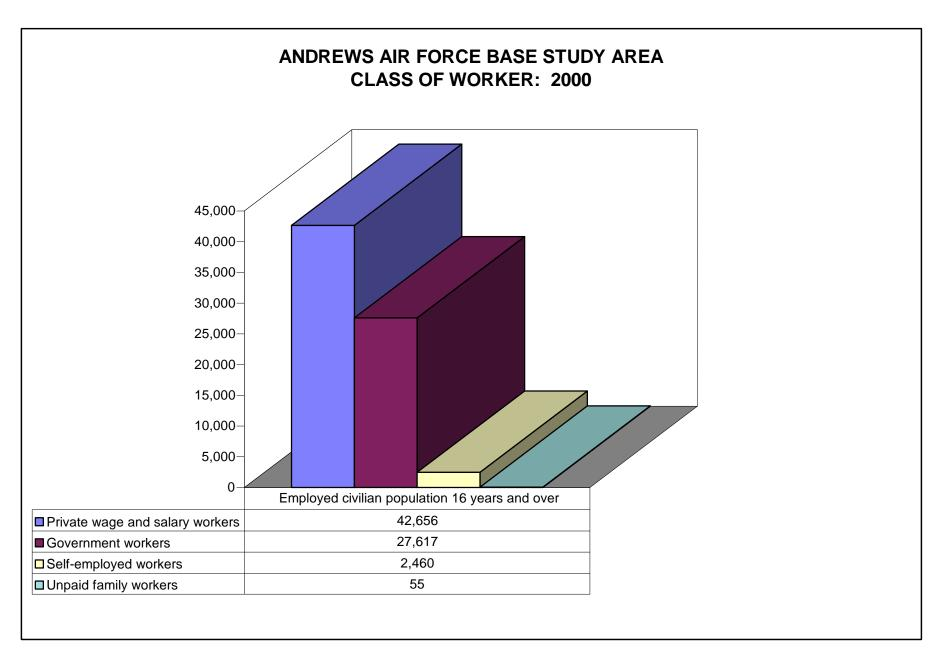


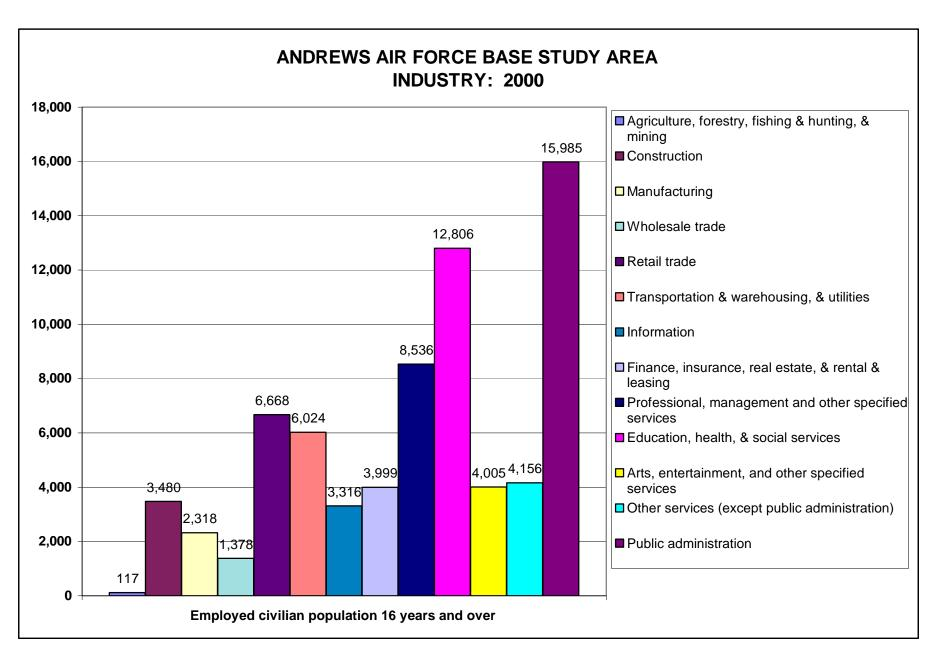


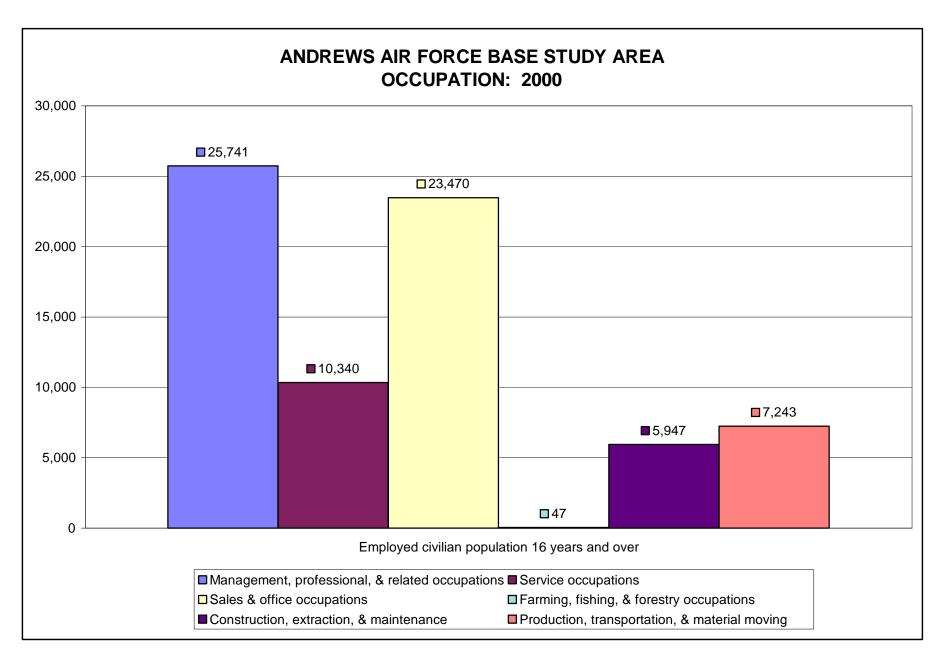


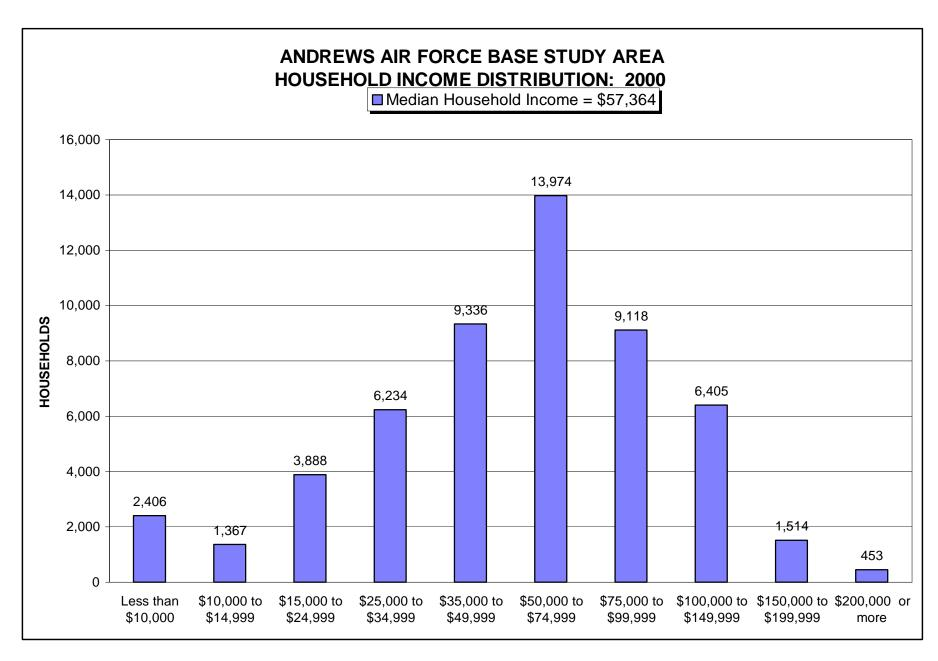


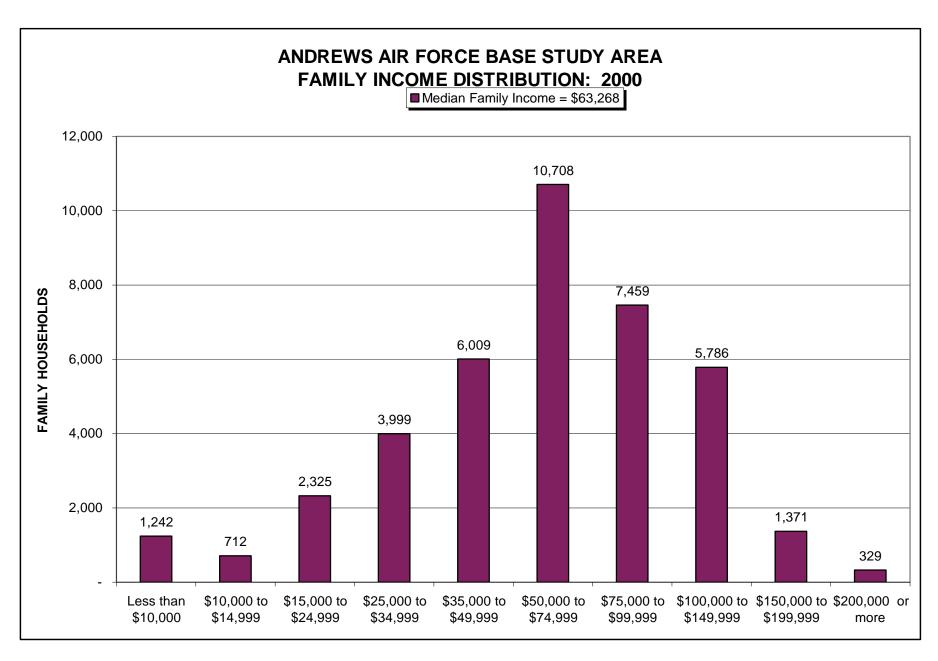


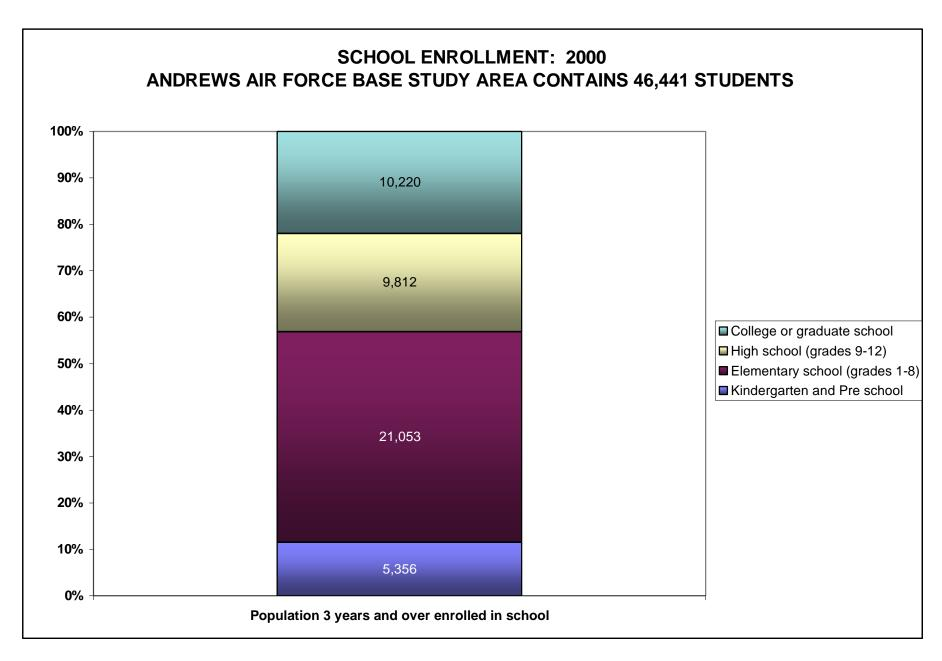


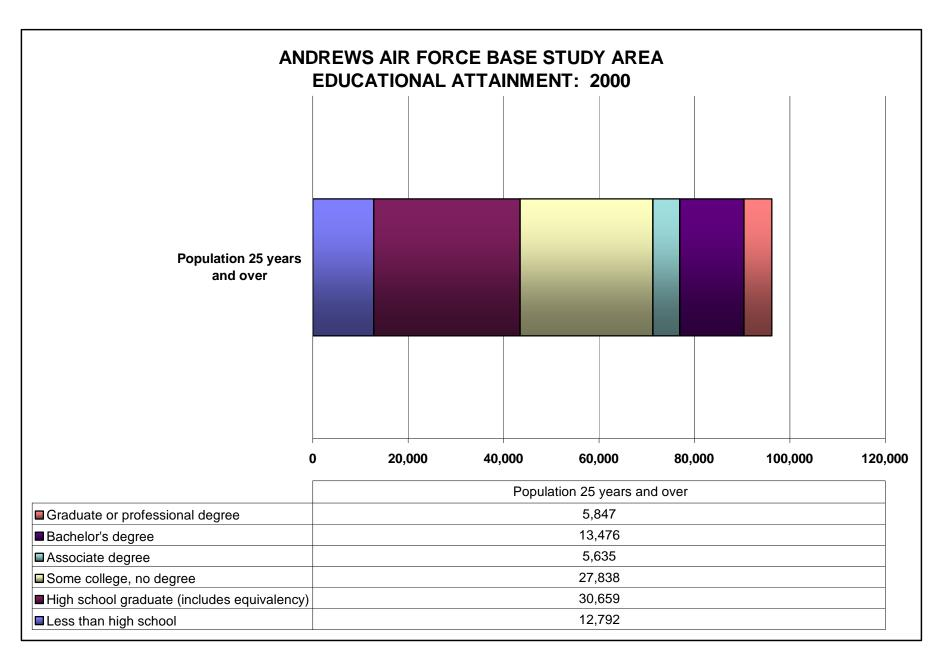


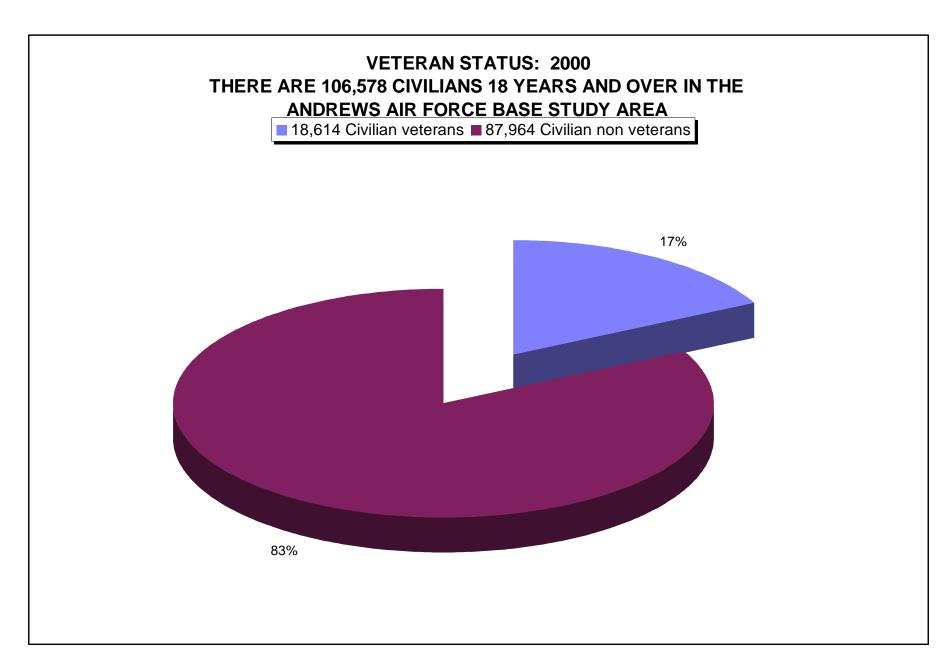


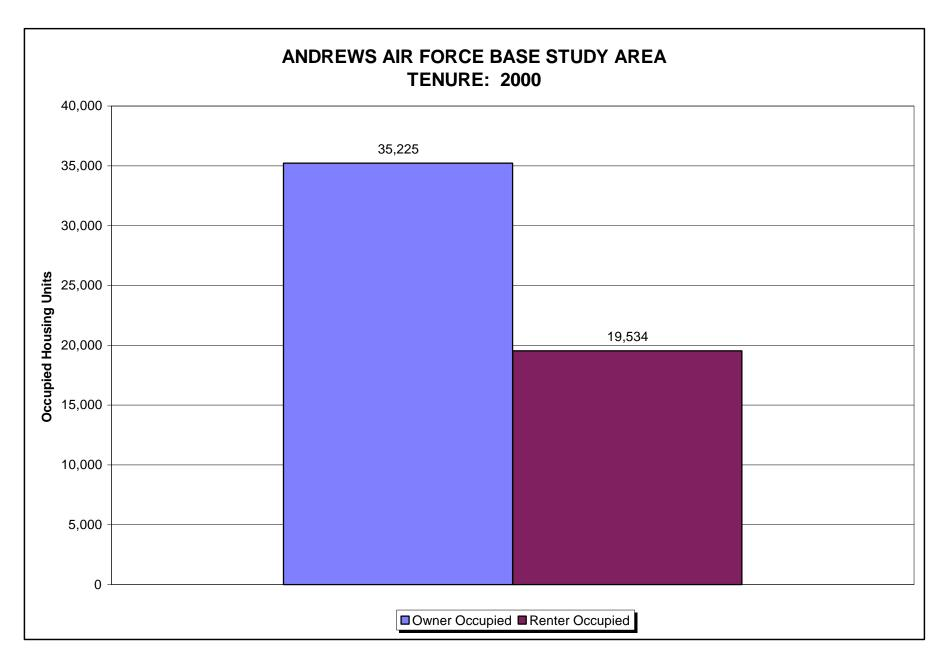


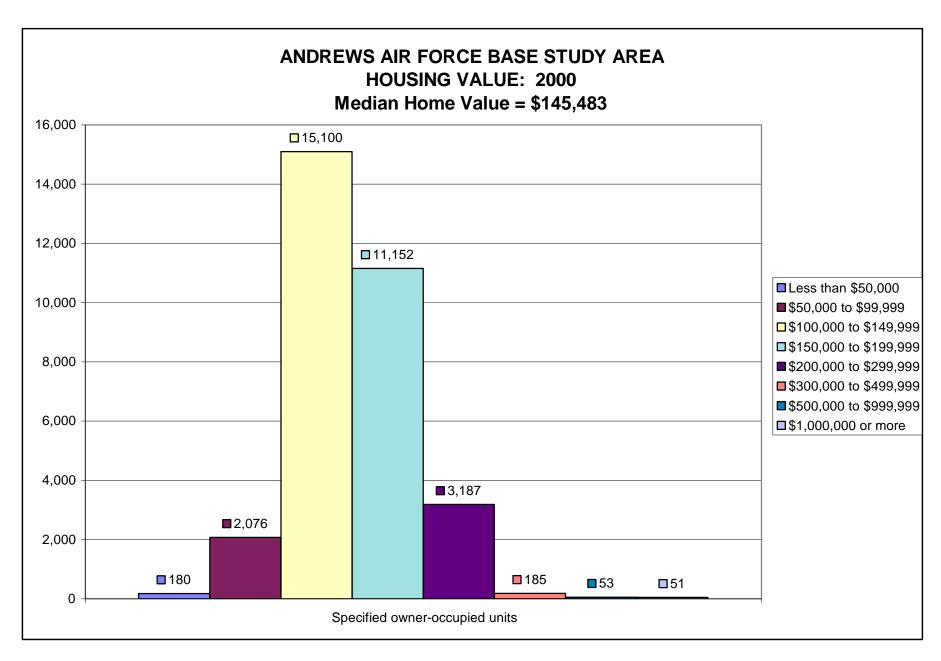


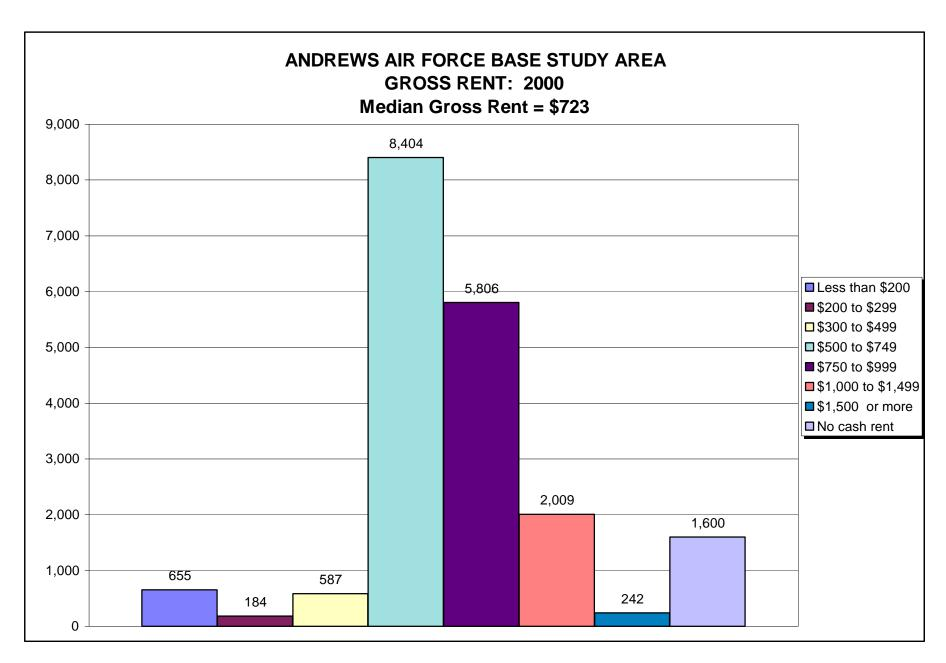


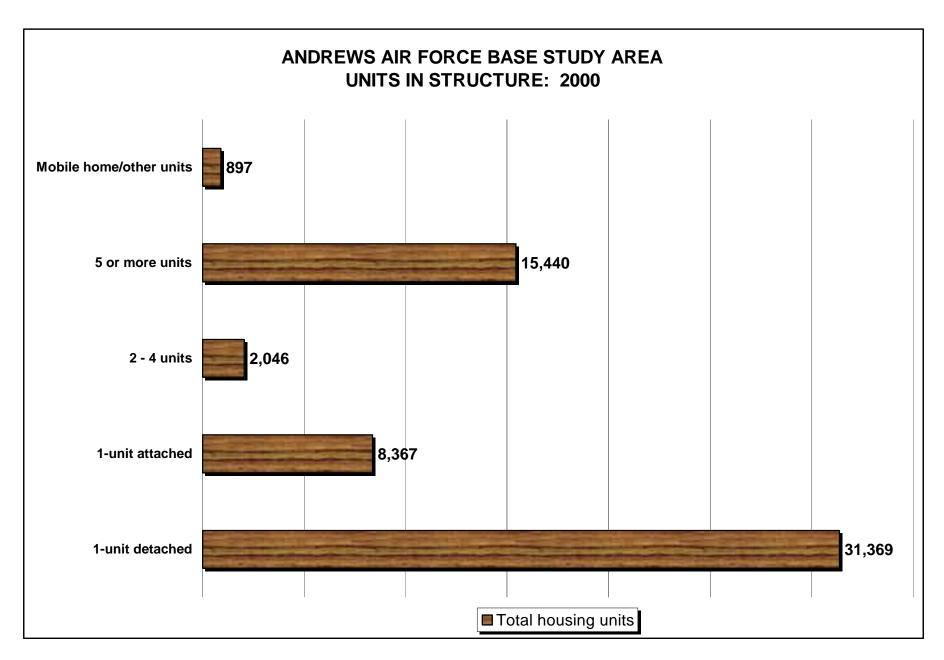


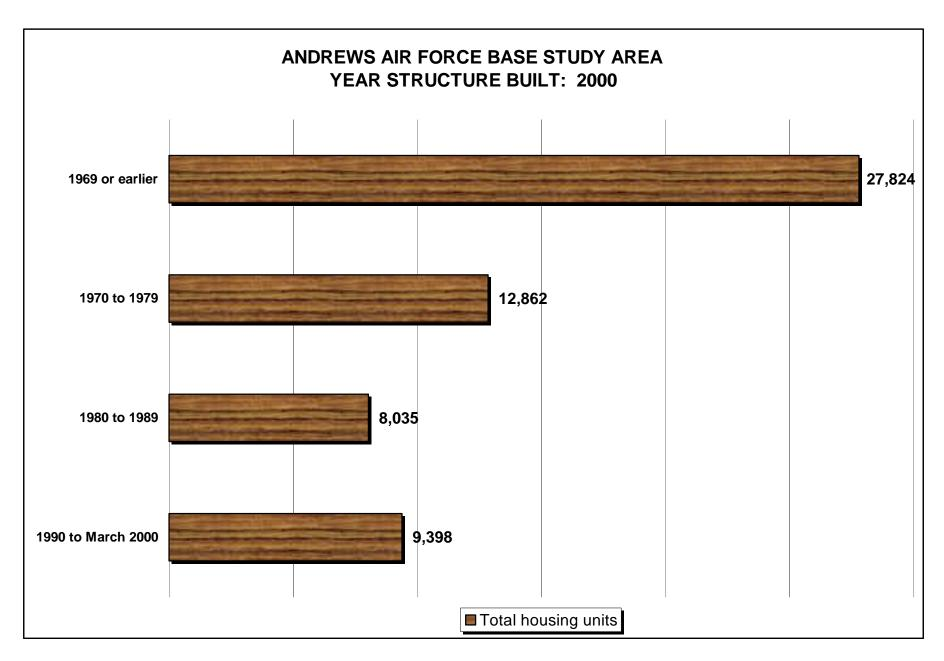










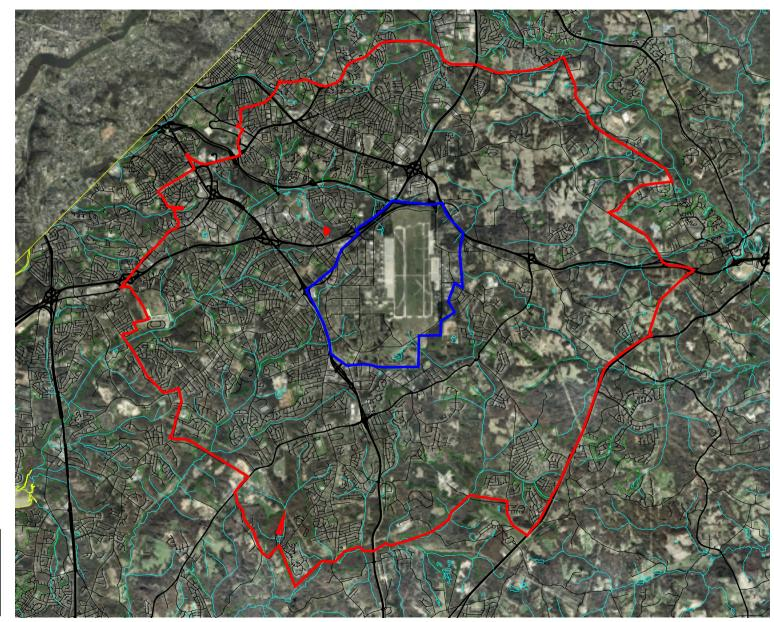


Prepared by the MD Department of Planning, Planning Data Services. Source: U. S. Department of Commerce, Bureau of the Census.

## **Characteristics of Persons Working in the**

**Andrews Air Force Base Study Area** 

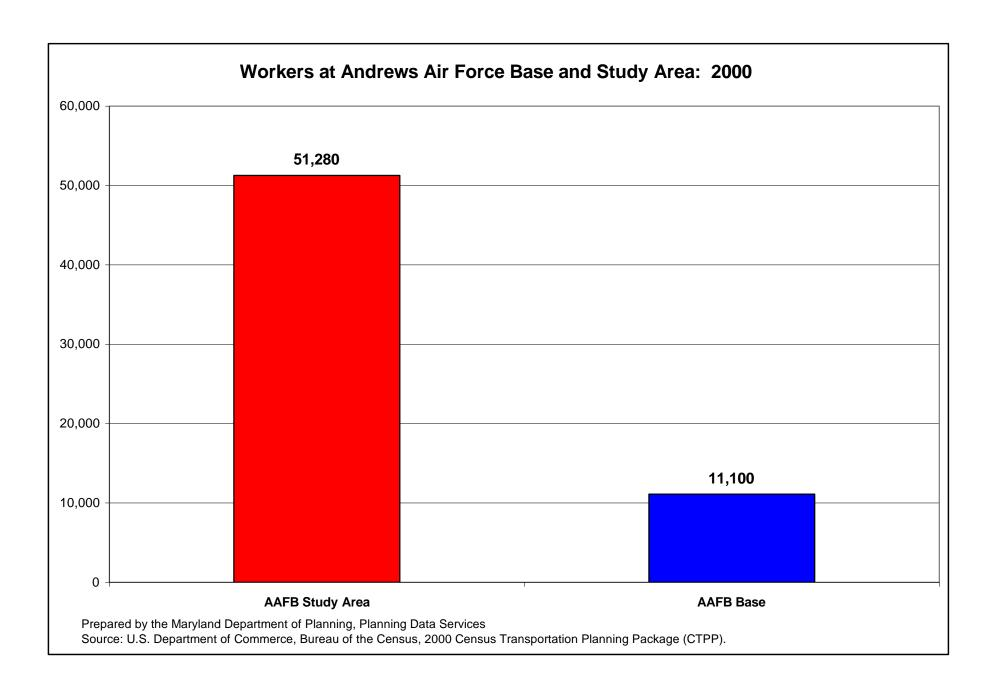
## Reference Map - Andrews Air Force Base Census 2000, Workers by Place of Work

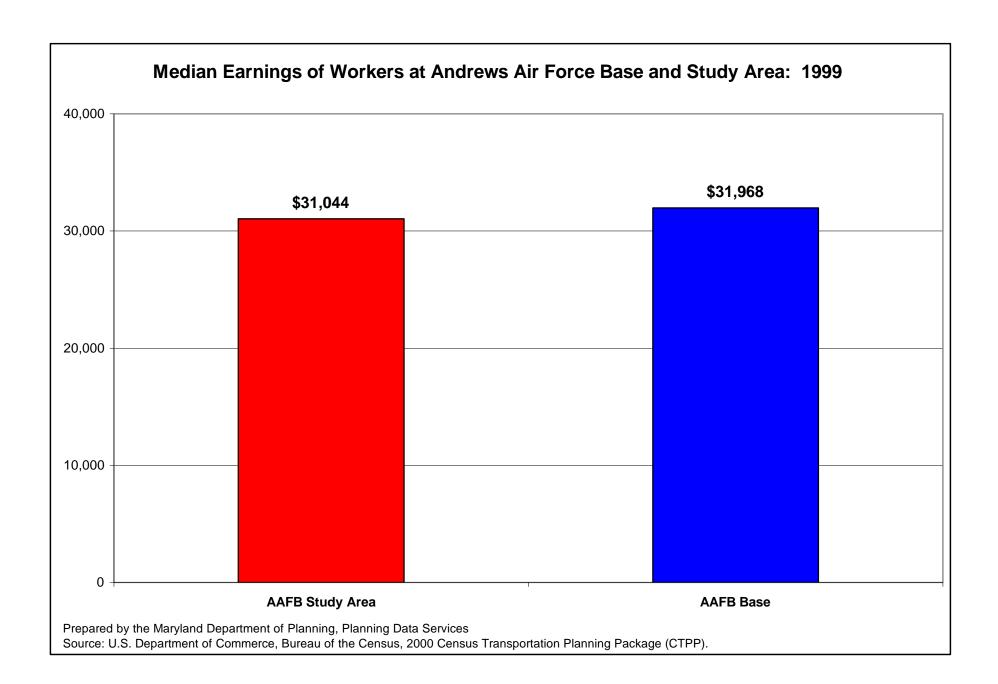


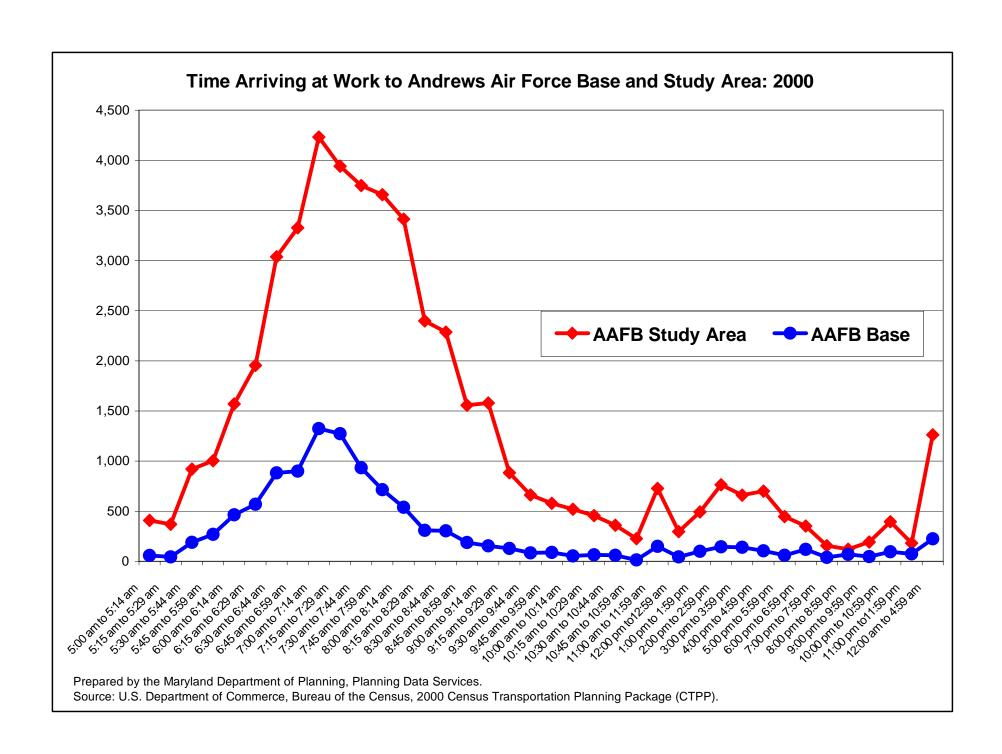


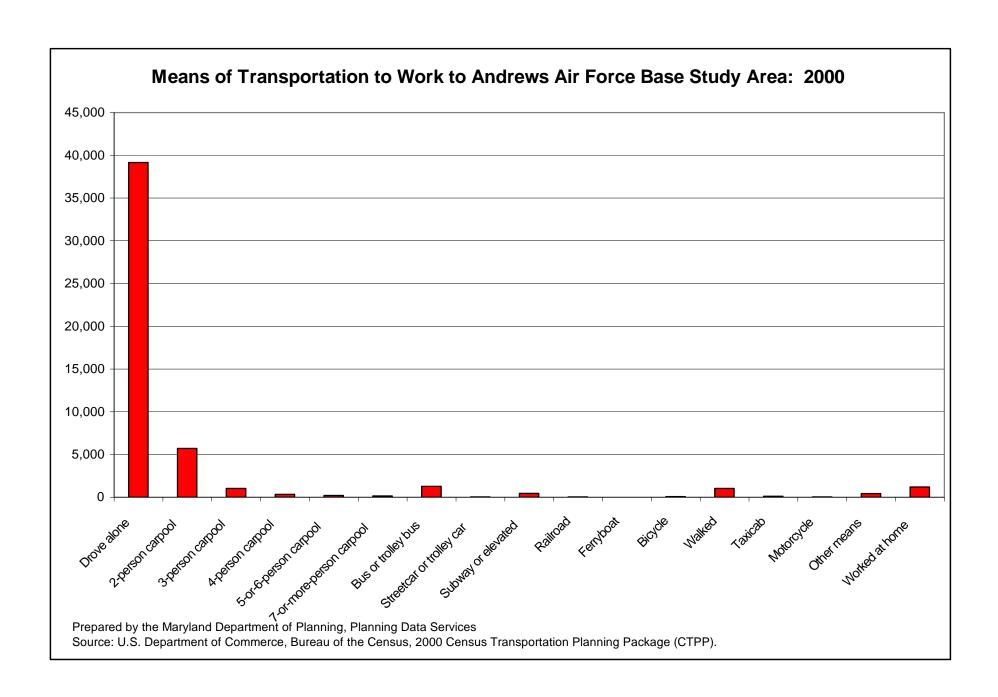
5 Miles

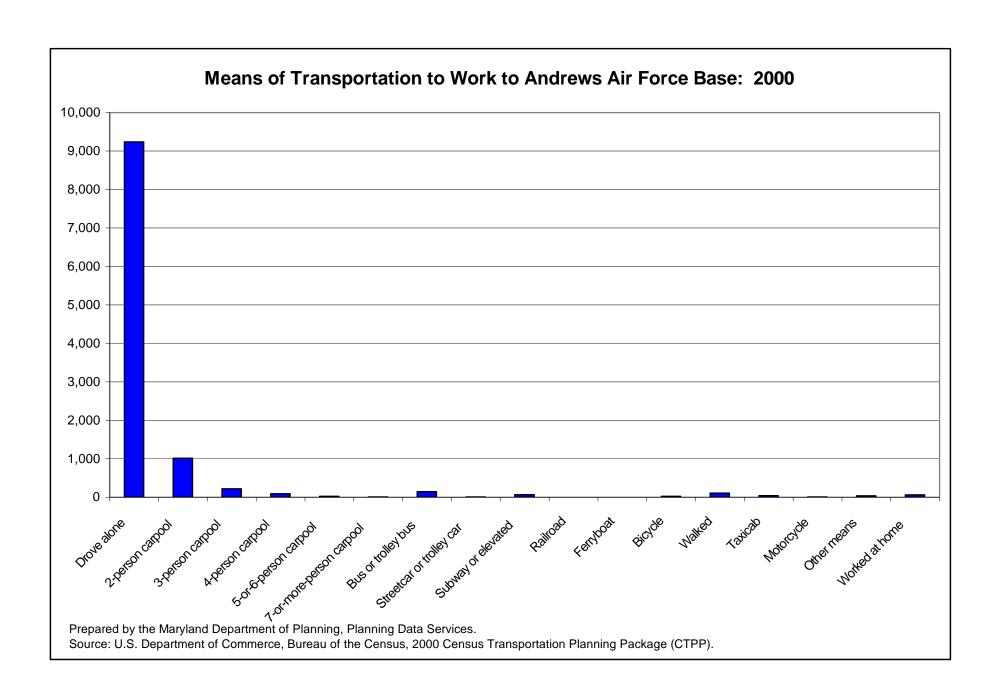


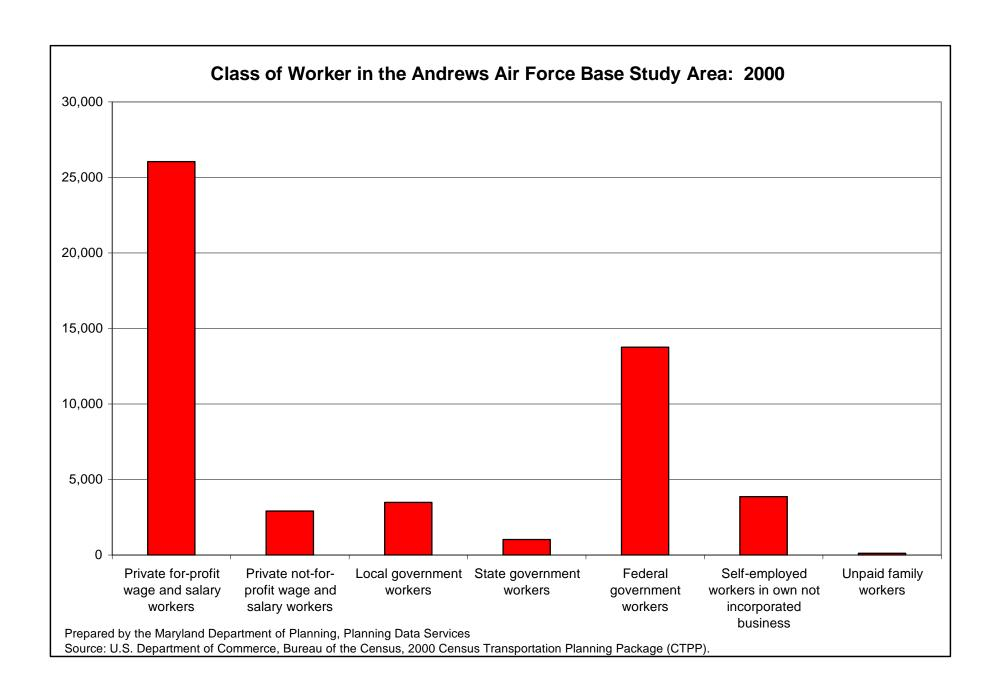


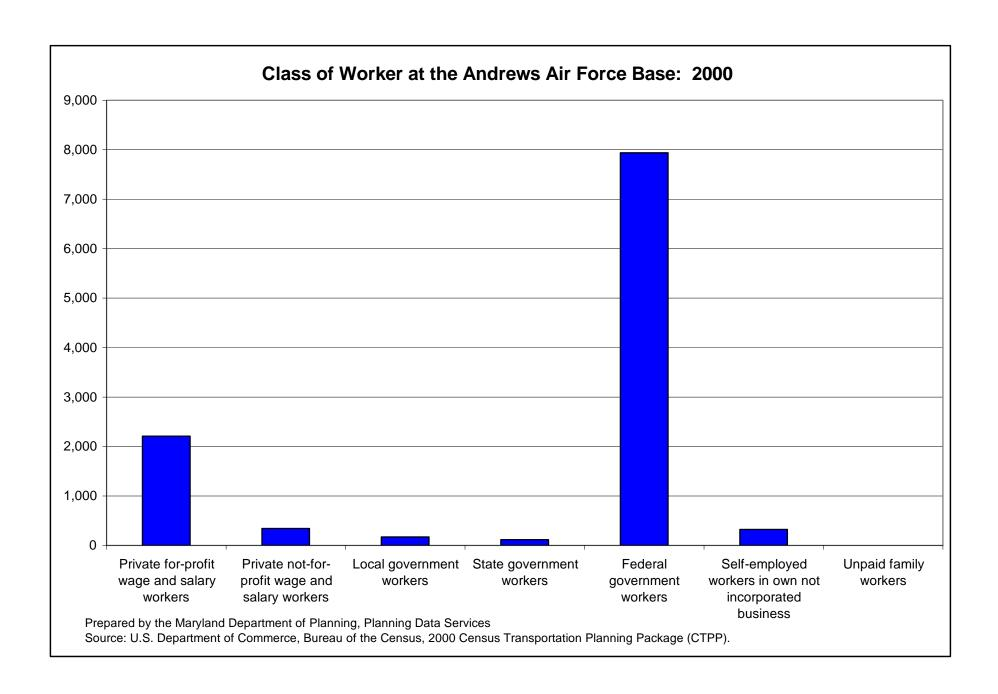


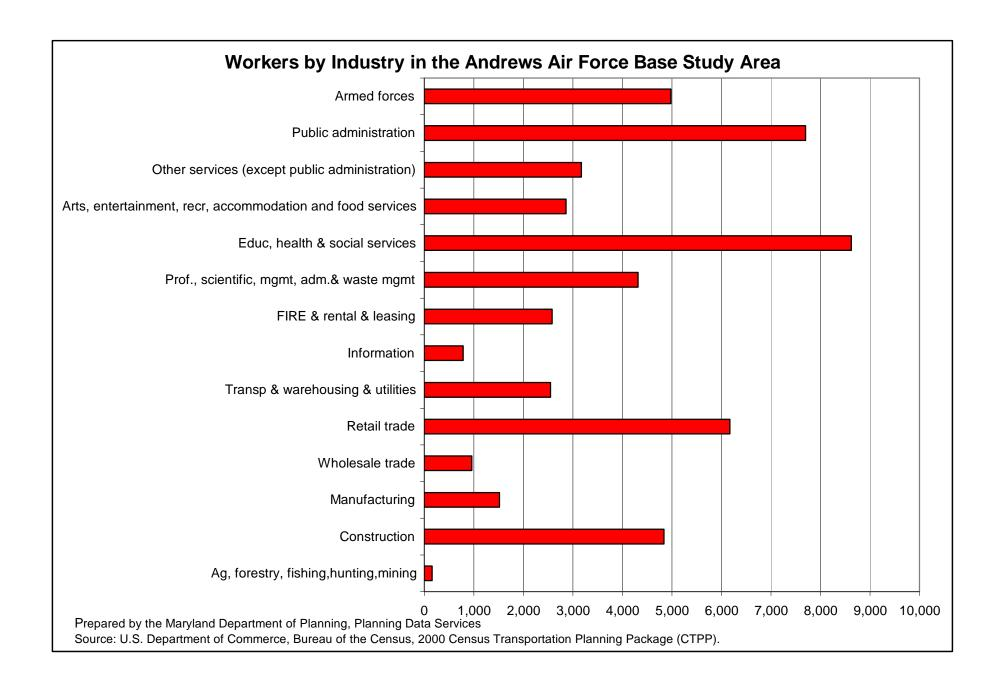


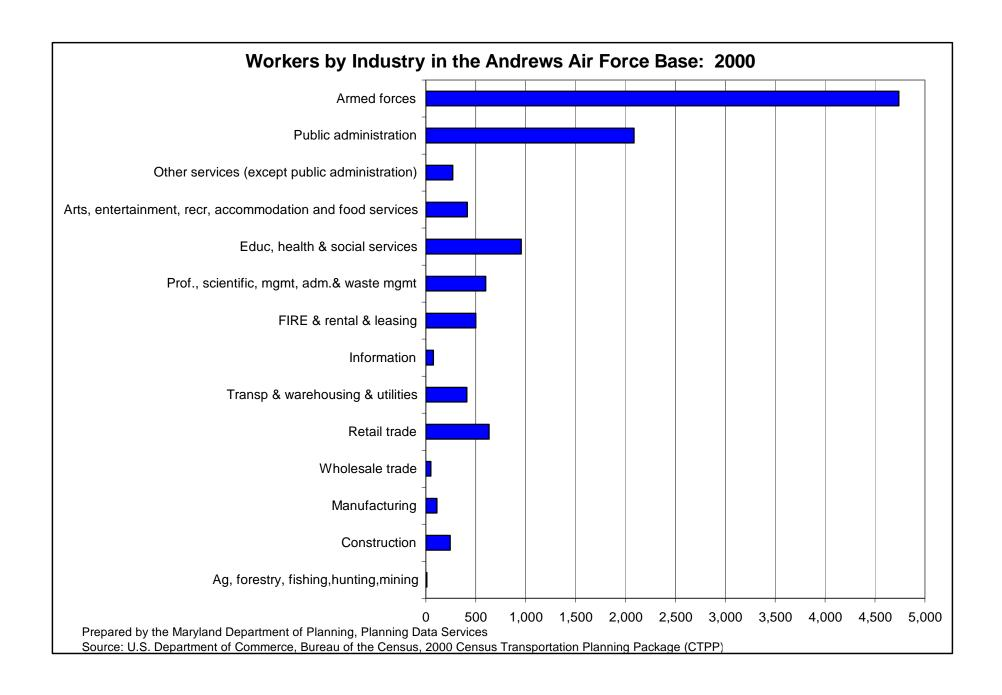


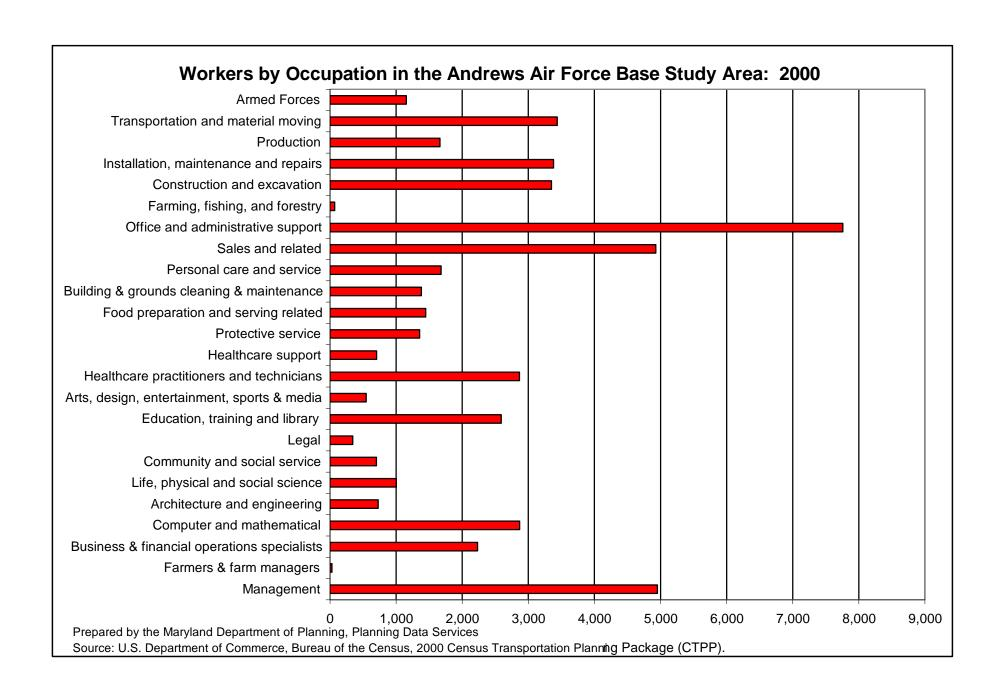


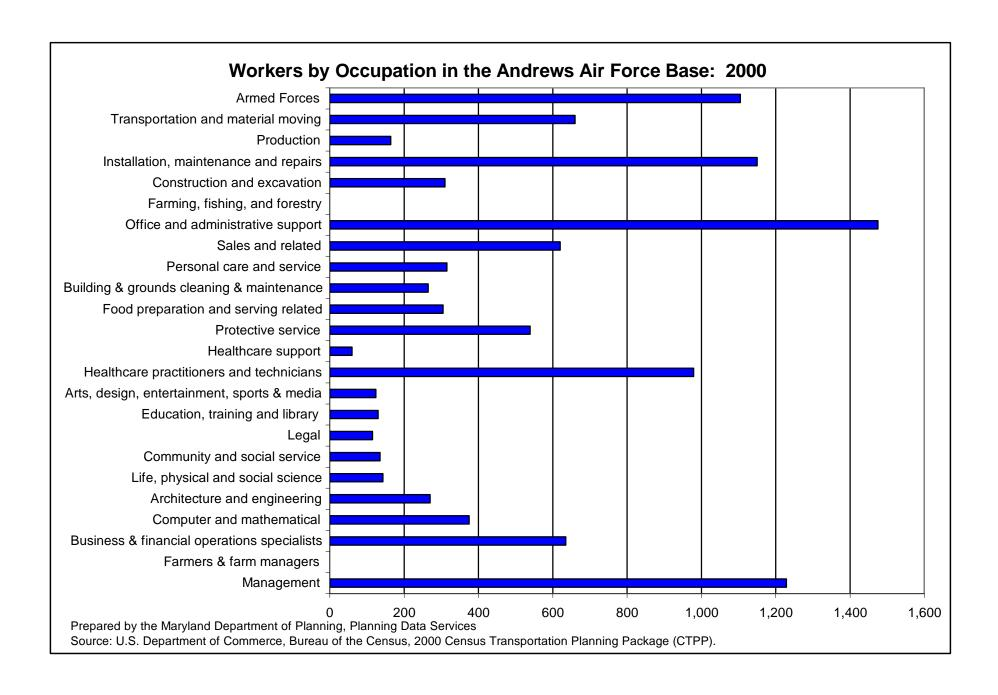








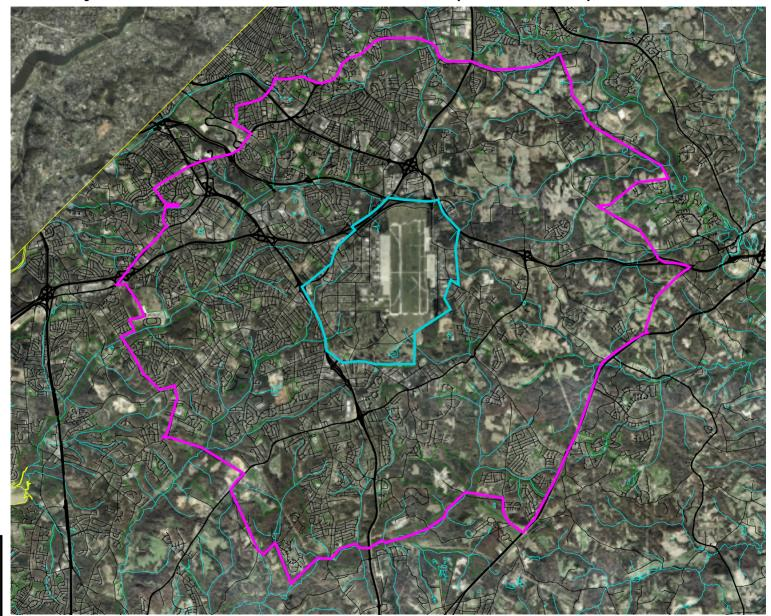




## Projections of Persons, Households and Jobs in the

**Andrews Air Force Base Study Area** 

Reference Map - Andrews Air Force Base Projections of Persons, Households & Jobs (Place of Work), 2000 - 2025



5 Miles

Study Area

Base Area

