

2020 Census Overview Briefing and Local Update of Census Addresses (LUCA)

Maryland State Data Center Affiliates Meeting September 27, 2017 Baltimore MD





The Decennial Census

The purpose is to **conduct** a census of population and housing and **disseminate** results to the President, the States and the American People

- Uses of Census data:
 - **Apportioning** representation among states as mandated by Article 1, Section 2 of the US Constitution
 - Drawing congressional and state legislative districts, school districts and voting precincts
 - Enforcing voting rights and civil rights legislation
 - Distributing federal dollars
 - **Informing** planning decisions of federal, tribal, state and local government and organizational decisions (e.g., where to locate, size of market, etc.) of businesses and non-profits



Programs Using Census Data

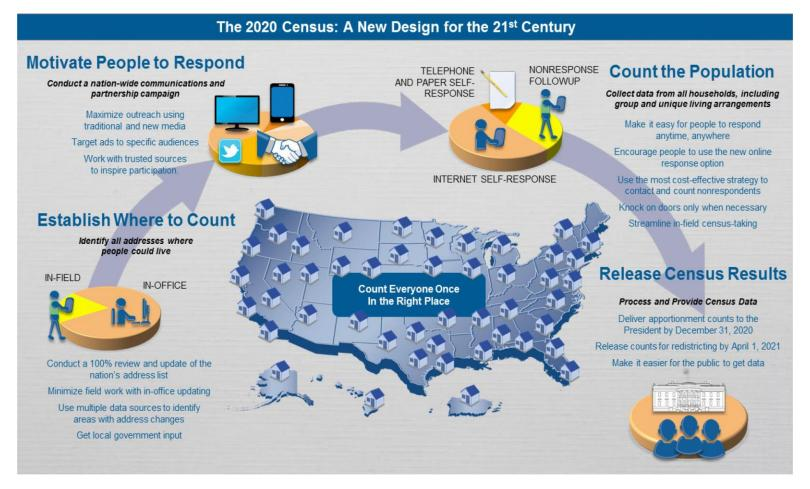
- Medical Assistance Program (Medicaid)
- Supplemental Nutrition Assistance Program (SNAP)
- Medicare Part B (Supplemental Medical Insurance) Physicians Fee Schedule Services
- Highway Planning and Construction
- Section 8 Housing Choice Vouchers
- Title I Grants to Local Education Agencies
- National School Lunch Program
- Special Education Grants (IDEA)
- State Children's Health Insurance Program (S-CHIP)
- Section 8 Housing Assistance Payments Program (Project-based)
- Head Start/Early Head Start
- Supplemental Nutrition Program for Women, Infants, and Children (WIC)
- Foster Care (Title IV-E)
- Health Center Programs (Community, Migrant, Homeless, Public Housing)
- Low Income Home Energy Assistance (LIHEAP)
- Child Care and Development Fund Entitlement





The 2020 Census

Count Everyone, Only Once, in the Right Place







2020 Census and Local Governments

- What Local Officials Need To Do
- Addresses (Participate in the Local Update of Census Address Program)
- Outreach Educate and Motivate Residents to Participate in the Census (Form a local Complete Count Committee)





Community Partnership and Engagement Program

Partnership Methods

- Complete Count Committees
- Tribal Government Liaison Program
- Targeted Outreach to Hard-to-Count populations
- Language Support Program
- Faith Based Organizations
- Statistics in Schools
- Social Media Outreach





Community Partnership and Engagement Program

Complete Count Commission

HIGHEST LEVEL PARTNERSHIP

Develop partnerships at the highest levels within each state

State Complete
Count Commission
may be codified and
grounded in law, if
desired

PURPOSE

- Act as 2020 Decennial Champion for the State by providing leadership and support for 2020 Census
- Provide "trusted voices" to act as Census Ambassadors
- Provide authoritative and knowledgeable contact point to meet goal of timely, accurate and cost-effective Census count

GOALS AND OBJECTIVES

- Monitor Census participation to target outreach efforts and support
- Focus attention on low response rate areas
- Marshall financial and staffing resources to support Complete Count Commission goals
- Promote the formation of Complete Count Committees at the county and municipal levels, with support from the Census Bureau





Community Partnership and Engagement Program

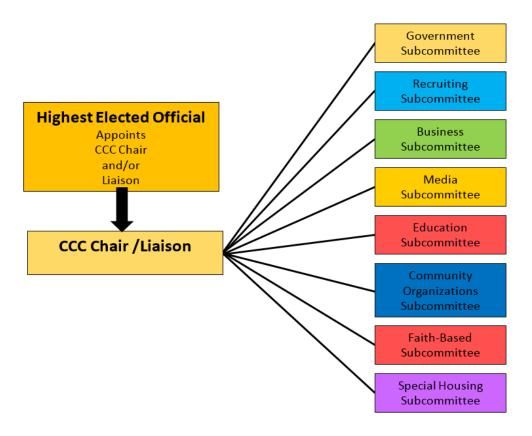
Complete Count Committees

- Educate and Motivate Residents to Respond
- Tell Your Census Story (Local Uses of Census Data)
- What's In It For Me?
 - Medical, playgrounds, senior centers, food stores, etc.



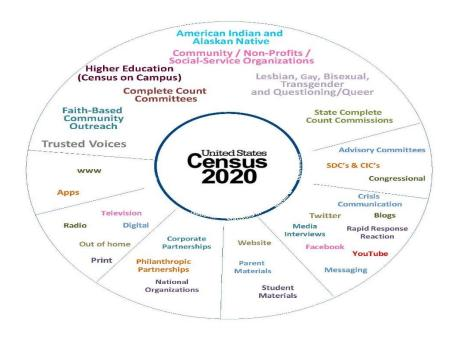


Complete Count Committee







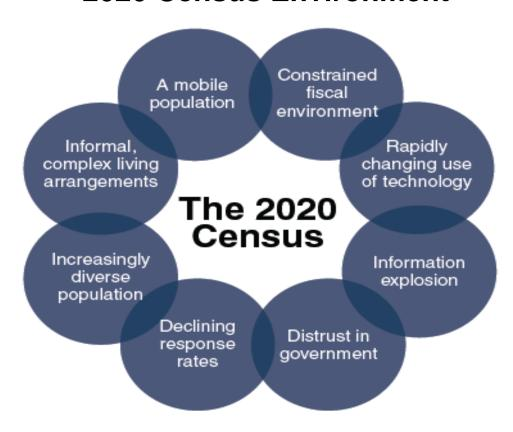


Increase Self Response





2020 Census Environment







2020 Census Partnerships

What to do next

- Encourage Local Governments to participate in LUCA
- Join Complete Count Committee
- Participate in the Statistical Areas Review (PSAP)
- Encourage use of Statistics in Schools
- Promote job opportunities



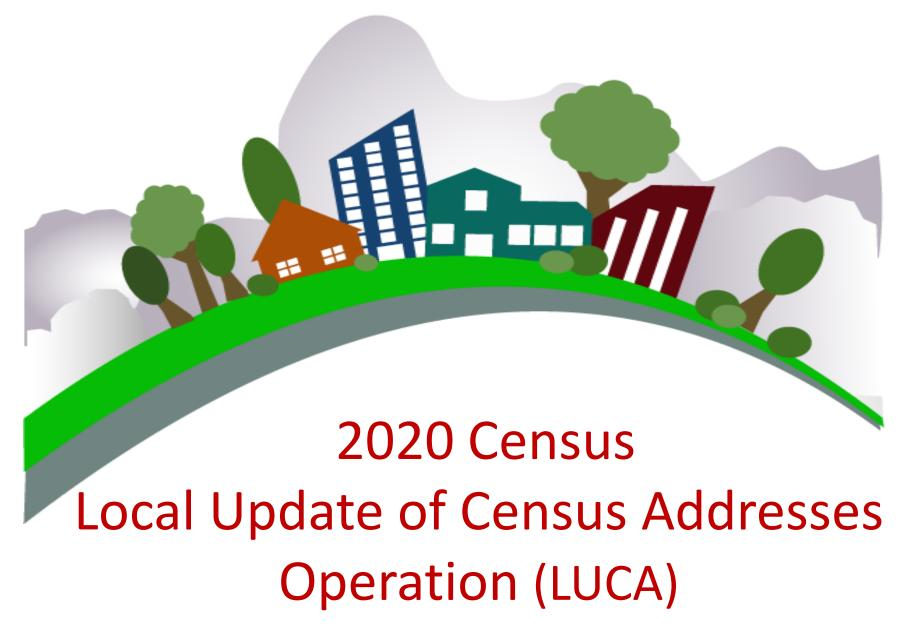


Census 2020

Questions?









LUCA Background

 Authorized by the Census Address List Improvement Act of 1994 (Public Law 103-430)

 Implemented in the support of the 2000 Census and refined to support the 2010 Census

 Provides a voluntary opportunity for designated representatives of tribal, state and local governments to review and comment on the addresses used to conduct the decennial census





Confidentiality and Security

Information provided to/from LUCA is covered under Title 13 of the United States Code which:

- Requires the Census Bureau to ensure confidential treatment of census-related information, including individual addresses and map structure points
- Requires all liaisons, reviewers, and anyone with access to Title 13 materials abide by Confidentiality and Security Guidelines
- Requires the Census Bureau maintain the confidentiality of all information it collects





What's New for 2020 LUCA

- Offers streamlined participation Full Address List Review
- Provides the digital address list in convenient standard software formats
- Includes ungeocoded address records for state and county participants
- Requires residential multi-unit structure identifiers (e.g., Apt 1, Unit A2, #3001, etc.)
- Includes residential structure coordinates, if available
- Allows participants to submit residential structure coordinates, if available
- Allows participants to submit non-city style addresses with corresponding map spot





Preparation - 2020 LUCA Schedule

Timeframe	Activity		
January 2017	Advance Notice mailed to Highest Elected Officials (HEOs), Tribal Chairs (TCs), Governors, and other LUCA contacts		
March 2017 ✓	LUCA promotional presentations begin		
July 2017	LUCA invitation and registration materials mailed to HEOs, TCs, and Governors		
October 2017	LUCA training workshops begin		
December 15, 2017	Deadline for LUCA Registration		
February-April 2018	LUCA materials ship. Participants begin review and update the Census Bureau's address list		
February-September 2018	Census Bureau processing of LUCA submissions begins		
August-September 2019	Census Bureau delivers LUCA feedback		
April 1, 2020	CENSUS DAY		





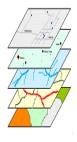
Preparation - Participation Methods



Geographic Update Partnership Software (GUPS)



Paper Format - Address List and Maps



Digital Format - Address List and Maps





GUPS – Participation Method

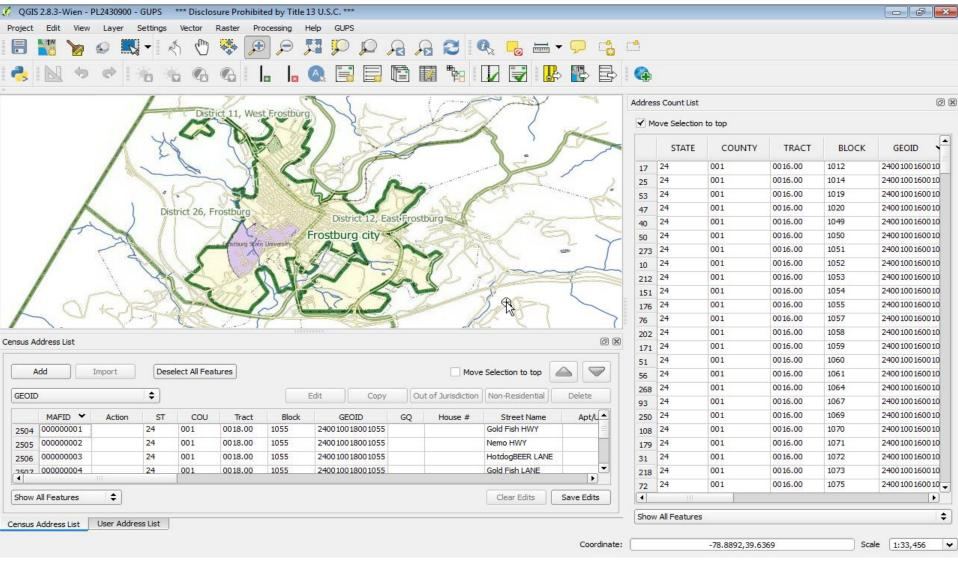
- Customized Geographic Information System (GIS) software for participation in 2020 LUCA
- Pre-packaged to include all components
- Designed for participants with no GIS experience
- Allows for simple to complicated reviews and edits
- Programmed with a review tool to validate LUCA edits
- No internet connection required





GUPS screen example (Main screen)

No Title 13 Data Displayed







Preparation – Address List Formats

Paper

- Available to governments with 6,000 or fewer addresses
- Legal size (8.5" x 14") SIX addresses per page
- Two sorts:
 - Street Name/House Number
 - Census Tract/Census Block/Street Name/House Number
- Separate 'Add Page' FOUR addresses per page
- Digital
 - Available to all governments
 - Excel (.xlsx) or Comma Delimited Text (.csv) format
 - No separate 'Add Page'





Address List Structure

LUCA 2010 – 26 Fields

Entity ID
Line #
MAFID
Action
State
County
Tract
Block
GQ Flag
House Number
Street Name Prefix Qualifier
Street Name Prefix Direction
Street Name Prefix Type
Street Name
Street Name Suffix Type
Street Name Suffix Direction
Street Name Suffix Qualifier
Location Description or GQ Name
Apartment/Unit Number
ZIP Code
Non-city style Mailing Address
Non-city style ZIP Code
Structure Point
Latitude
Longitude
City-Style Flag

LUCA 2020 – 24 Fields

Line #					
MAFID					
Action					
Entity ID					
State					
County					
Tract					
Block					
GEO ID					
GQ Flag					
House Number					
Street Name					
Apartment/Unit #					
ZIP Code					
GQ Name					
Facility Name					
Location Description					
Non-city style Mailing Address					
Non-city style ZIP Code					
Mapspot ID					
Address Use					
Latitude					
Longitude					
City-Style Flag					





Paper – Address List Add Page

Form D-2008 U.S. DEPARTMENT OF COMMERCE (XX-XX-XXXX) U.S. CENSUS BUREAU OMB Control No. 0607-0994 ADDRESS LIST ADD PAGE 2020 LOCAL UPDATE OF CENSUS ADDRESSES OPERATION (LUCA) (Print Name) Date Completed: (MM/DD/YYYY) Add Page For: **Entity ID Code:** (Entity Name) (Copy from Address List Page) **Census Geographic Location of Address** 3 **Residential Address** 5 Address (4b) Enter (4f)Unique Use, if (2c)(2d) "Y" if Complete Street Name (2a) (2b) (4a) (4e) City-Map known Line# State County Census Census this is a Complete (4c)Apt/ Style Spot M=Mailing Address Code Code Tract Block Group Group Quarters Name Unit Mailing Number L=Location Number Number Number Number Quarters Number (4d) Number ZIP B=Both Facility Name Code

DISCLOSURE PROHIBITED BY TITLE 13, U.S.C.





Preparation – Map Formats

Paper

- Available to all governments
- Two types of paper map materials:
 - Large format (42" x 36") maps
 - DVD of Adobe small format (8.5" x 14") census block maps

Digital

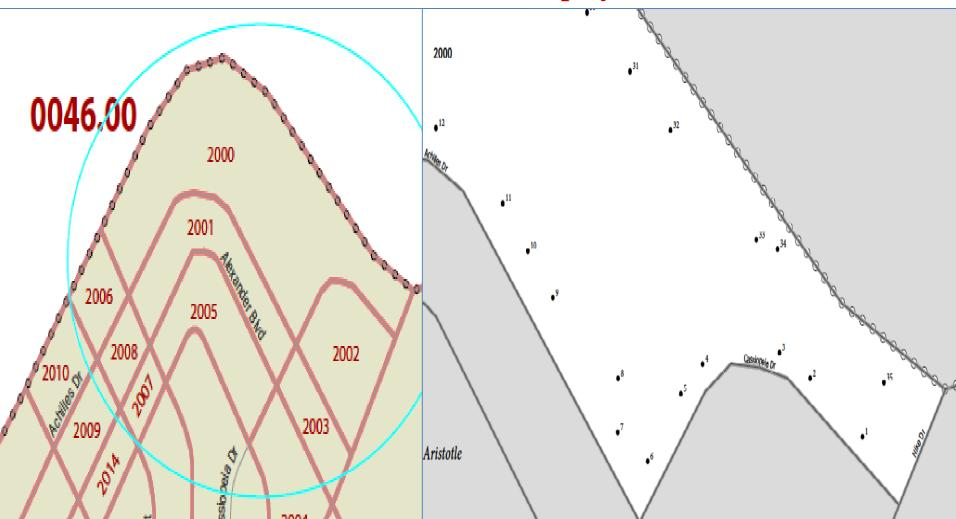
- Available to all governments
- TIGER partnership shapefiles (LUCA specific)
- Utilize GIS software





Paper – Large & Small Format Maps

No Title 13 Data Displayed







Preparation – Early Tools (Census Geocoder)

- Takes individual addresses or file of addresses and obtains approximate coordinates and census geography
- Geocoder updates include:
 - Increasing the maximum number of records for batch processing from 1,000 to 10,000
 - Providing larger governments another means to submit addresses to be geocoded





Preparation - Early Tools

2020 LUCA Address Block Count List

 Provides access to an address count list which includes the count of residential addresses and group quarters by block

d	Α	В	С	D	E	F	G
1	State	County	Tract	BLOCK	BLOCK_GEOID	Total Residential	Total Group Quarters
2	21	051	9501.00	1000	210519501001000	0	0
3	21	051	9501.00	1001	210519501001001	1	0
4	21	051	9501.00	1002	210519501001002	0	0
5	21	051	9501.00	1003	210519501001003	7	0
6	21	051	9501.00	1004	210519501001004	0	0
7	21	051	9501.00	1005	210519501001005	0	0
8	21	051	9501.00	1006	210519501001006	0	0
9	21	051	9501.00	1007	210519501001007	0	0
10	21	051	9501.00	1008	210519501001008	2	0
11	21	051	9501.00	1009	210519501001009	28	0
12	21	051	9501.00	1010	210519501001010	0	0
13	21	051	9501.00	1011	210519501001011	37	0





Preparation – Next Steps (Participant)

- Prepare (now!)
- Register to participate (July 2017)
- Attend a training workshop (Fall/Winter 2017)
 - In-person workshops
 - Self-training aids and Webinars available online
- Conduct your LUCA review (Feb-April 2018)
 - 120 calendar days upon receipt of materials to complete review





Questions about 2020 LUCA?

Visit our 2020 LUCA website:

https://www.census.gov/geo/partnerships/luca.html

Contact us:

Via telephone: 1-844-344-0169

Via Email: GEO.2020.LUCA@census.gov



