
# Prince George's County Addressing

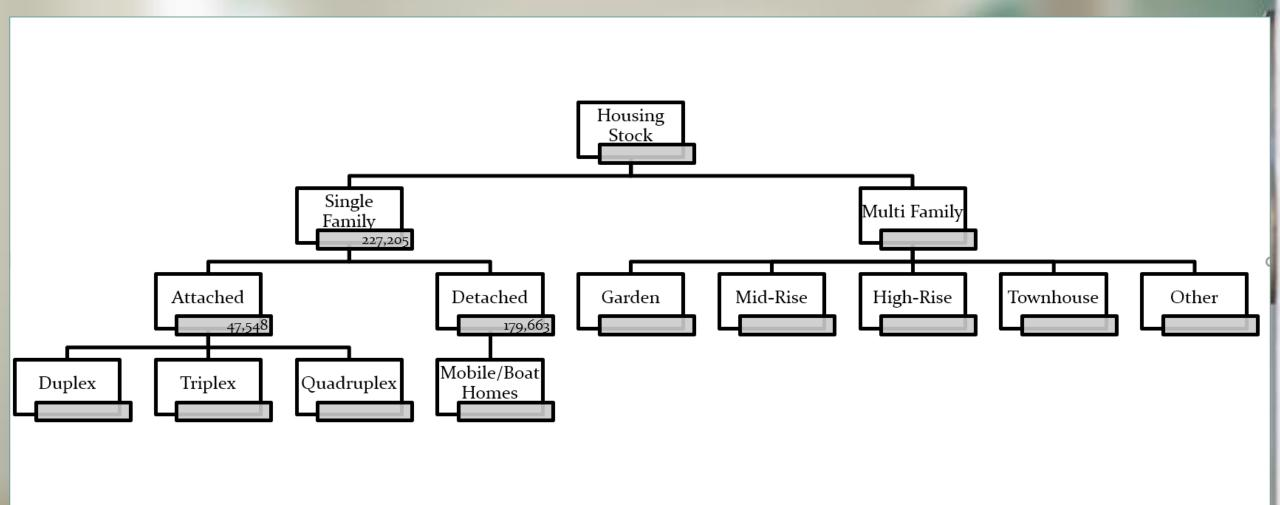
**Phil Taylor** 



Maryland-National Capital Park and Planning Commission 301-952-3080



### **Housing Stock Chart**



#### Source of Data


- Single Family
  - Assessor's File (new construction)
  - Planning Department Files
  - Field Work
    - Multi-Family
      - Assessor's File
      - Planning Department
         Files
      - Field Work
      - Postal Record Files



#### How This Data Can Be Used

Local Update of Census Addresses (LUCA)

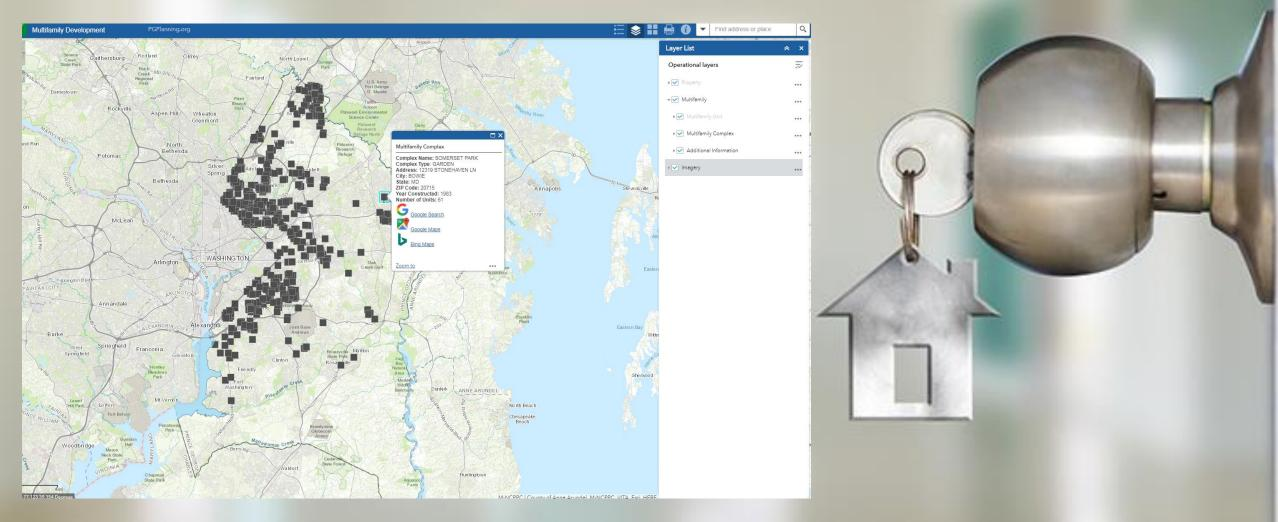
- Census Challenge Program
- Household Forecast
- Population Forecast
- Block Grant Programs
- Annual Bond Rating
- Support for E-911 and Creation of Address Points
- Council request



			PRINCE GEORGE'S COUNTY SINGLE FAMILY UNITS								
					BY						
		ADDRESS									
			APRIL 1, 2010								
HOUSE_NUM	STREET_NAM	STREET_TYP	CITY	STATE	ZIP_CODE	CT_2010	BLOCK_NUMB	BLOCK_GROU			
16810	GOVERNORS BRID	RD	BOWIE	MD	20716	800507	1026	8005071			
12221	TULIP GROVE	DR	BOWIE	MD	20715	800513	1000	8005131			
15250	ANNAPOLIS	RD	BOWIE	MD	20715	800402	3013	8004023			
12414	WHITEHALL	DR	BOWIE	MD	20715	800403	1000	8004031			
5004	RANDONSTONE	LN	BOWIE	MD	20715	800403	1000	8004031			
8304	LAUREL BOWIE	RD	BOWIE	MD	20715	800409	3000	8004093			
8306	LAUREL BOWIE	RD	BOWIE	MD	20715	800409	3000	8004093			
8500	LAUREL BOWIE	RD	BOWIE	MD	20715	800410	2068	8004102			
4214	37TH	ST	BRENTWOOD	MD	20722	804600	1034	8046001			
4607	KNOX	RD	COLLEGE PARK	MD	20740	807200	1033	8072001			
7401	PRINCETON	AVE	COLLEGE PARK	MD	20740	807200	1014	8072001			
7407	PRINCETON	AVE	COLLEGE PARK	MD	20740	807200	1014	8072001			
4517	KNOX	RD	COLLEGE PARK	MD	20740	807200	1031	8072001			
4611	COLLEGE	AVE	COLLEGE PARK	MD	20740	807200	1023	8072001			
4610	COLLEGE	AVE	COLLEGE PARK	MD	20740	807200	1017	8072001			
4300	KNOX	RD	COLLEGE PARK	MD	20740	807200	3013	8072003			
4605	COLLEGE	AVE	COLLEGE PARK	MD	20740	807200	1022	8072001			
4603	COLLEGE	AVE	COLLEGE PARK	MD	20740	807200	1014	8072001			
4604	COLLEGE	AVE	COLLEGE PARK	MD	20740	807200	1016	8072001			
4517	COLLEGE	AVE	COLLEGE PARK	MD	20740	807200	1012	8072001			
8108	54TH	AVE	COLLEGE PARK	MD	20740	807000	3018	8070003			

			Multi-Family Units					
			Widiti-Falliny Offics					
STREET NAME	ST TYPE	UNIT	CITY	STATE	ZIP CODE	CENSUS TRAC	BLOCK GROUP	CENSUS BLOCK
CASLON WAY	N WAY	APT 103	LANDOVER	MD	20785	803524	8035242	2003
CASLON WAY	N WAY	APT 104	LANDOVER	MD	20785	803524	8035242	2003
CASLON WAY	N WAY	APT 205	LANDOVER	MD	20785	803524	8035242	2003
CASLON WAY	N WAY	APT 206	LANDOVER	MD	20785	803524	8035242	2003
CASLON WAY	N WAY	APT 207	LANDOVER	MD	20785	803524	8035242	2003
CASLON WAY	N WAY	APT 208	LANDOVER	MD	20785	803524	8035242	2003
CASLON WAY	N WAY	APT 209	LANDOVER	MD	20785	803524	8035242	2003
CASLON WAY	N WAY	APT 210	LANDOVER	MD	20785	803524	8035242	2003
CASLON WAY	N WAY	APT 211	LANDOVER	MD	20785	803524	8035242	2003
CASLON WAY	N WAY	APT 212	LANDOVER	MD	20785	803524	8035242	2003
CASLON WAY	N WAY	APT 101	LANDOVER	MD	20785	803524	8035242	2005
CASLON WAY	N WAY	APT 102	LANDOVER	MD	20785	803524	8035242	2005
CASLON WAY	N WAY	APT 103	LANDOVER	MD	20785	803524	8035242	2005
CASLON WAY	N WAY	APT 104	LANDOVER	MD	20785	803524	8035242	2005
CASLON WAY	N WAY	APT 205	LANDOVER	MD	20785	803524	8035242	2005
CASLON WAY	N WAY	APT 206	LANDOVER	MD	20785	803524	8035242	2005
CASLON WAY	N WAY	APT 207	LANDOVER	MD	20785	803524	8035242	2005
CASLON WAY	N WAY	APT 208	LANDOVER	MD	20785	803524	8035242	2005
CASLON WAY	N WAY	APT 209	LANDOVER	MD	20785	803524	8035242	2005
CASLON WAY	N WAY	APT 210	LANDOVER	MD	20785	803524	8035242	2005
CASLON WAY	N WAY	APT 211	LANDOVER	MD	20785	803524	8035242	2005
CASLON WAY	N WAY	APT 212	LANDOVER	MD	20785	803524	8035242	2005
CASLON WAY	N WAY	APT 101	LANDOVER	MD	20785	803524	8035242	2005
CASLON WAY	N WAY	APT 102	LANDOVER	MD	20785	803524	8035242	2005
CASLON WAY	N WAY	APT 103	LANDOVER	MD	20785	803524	8035242	2005
CASLON WAY	N WAY	APT 104	LANDOVER	MD	20785	803524	8035242	2005
CASLON WAY	N WAY	APT 205	LANDOVER	MD	20785	803524	8035242	2005
CASLON WAY	N WAY	APT 206	LANDOVER	MD	20785	803524	8035242	2005

## Multi-Family GIS Application



http://mncppc.maps.arcgis.com/apps/webappviewer/index.html?id=ece7d1c52b884ffebe72e2335404c154

## Postal Service Record for Multi-Family Housing

