

### Block Boundary Suggestion Project

### VERIFICATION

MARYLAND DEPARTMENT OF



# BACKGROUND

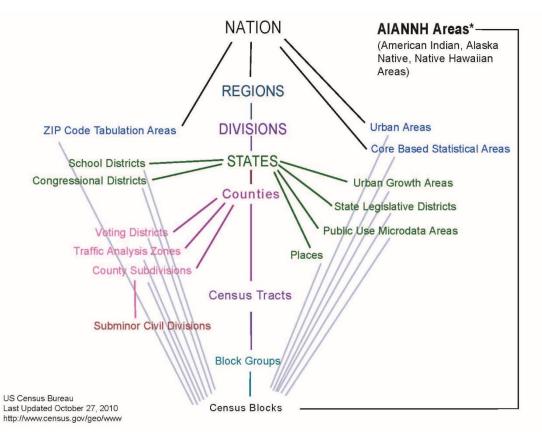
### What is BBSP?

- U.S. Census Bureau is required to provide states with small area population counts for legislative redistricting.
- Prior the census, they provide States the opportunity to review the proposed block boundaries and make suggestions.
- Trying to reduce number of total blocks from the last census



## BACKGROUND

Census Geography Hierarchy



MARYLAND DEPARTMENT OF



# BACKGROUND

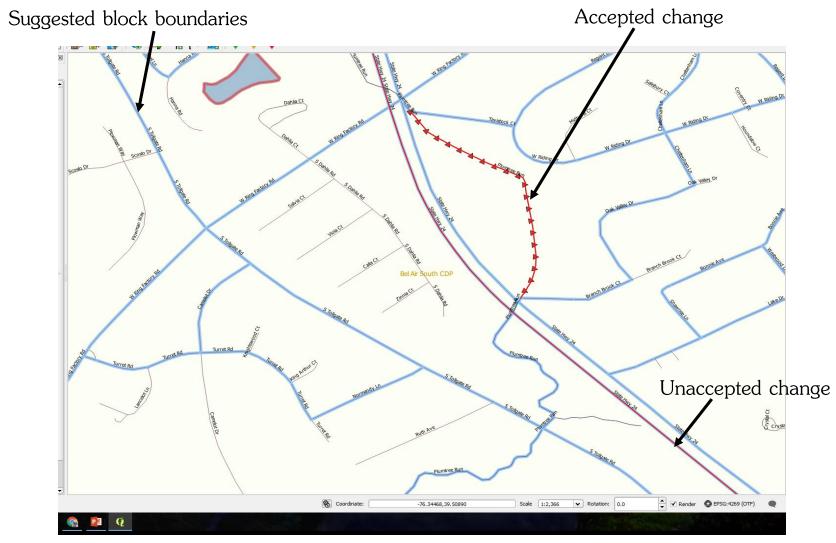
#### Timeline

- O January **2016**: Began review of proposed block boundaries
- May 2016: Completed submission of all counties to the Census
  Bureau
- December 2016: Received data back from Census Bureau for BBSPV
- February **2017**: Began verification of individual counties
- May 31, 2017: Final BBSPV submissions.



Planning.Maryland.gov

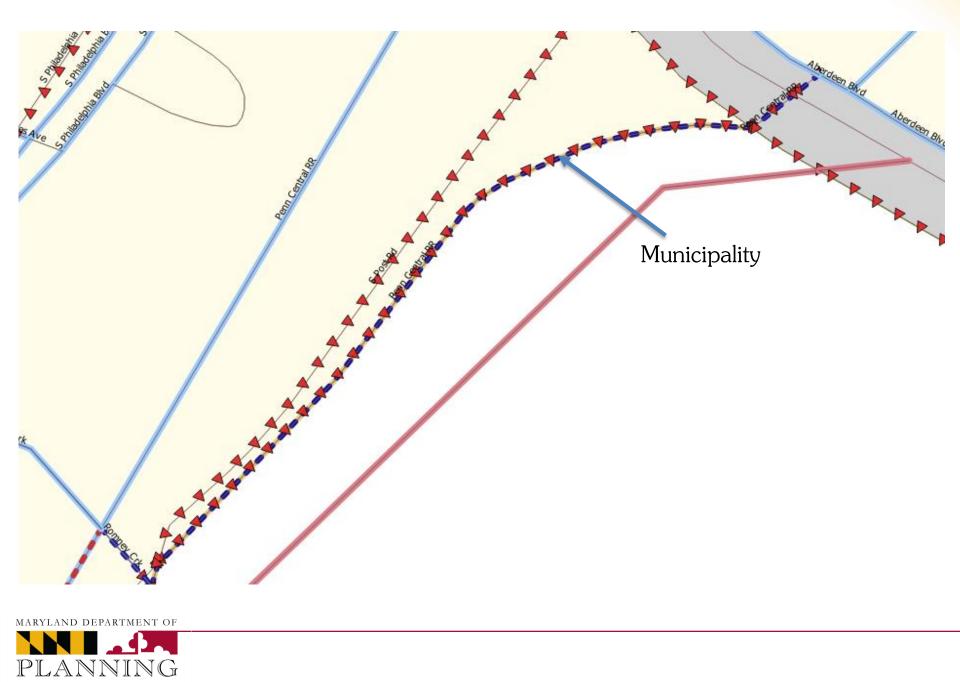
### **CENSUS REVIEW**



MARYLAND DEPARTMENT OF

PLANNING

#### Planning.Maryland.gov



Planning.Maryland.gov

### FUTURE TIMELINE

O December **2017**: Receive final block boundaries from Census

○ Final Block Boundaries will be used for the **2020** Census

MARYLAND DEPARTMENT OF

