ROAM TOOL

Noemi Mendez
Data Dissemination Specialist

September 20, 2018

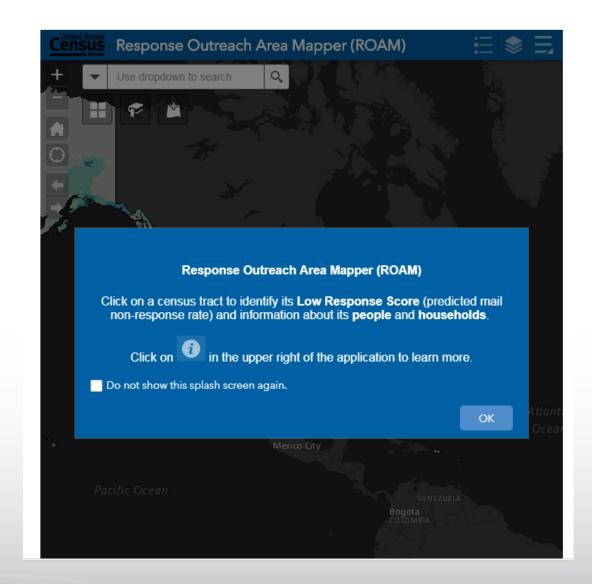
Response Outreach Area Mapper

- The Response Outreach Area Mapper (ROAM) application was developed to make it easier to identify hard-to-survey areas and to provide a socioeconomic and demographic characteristic profile of these areas using American Community Survey (ACS) estimates available in the <u>Planning Database</u>.
- Learning about each hard-to-survey area allows the U.S. Census Bureau to create a tailored communication and partnership campaign, and to plan for field resources including hiring staff with language skills.

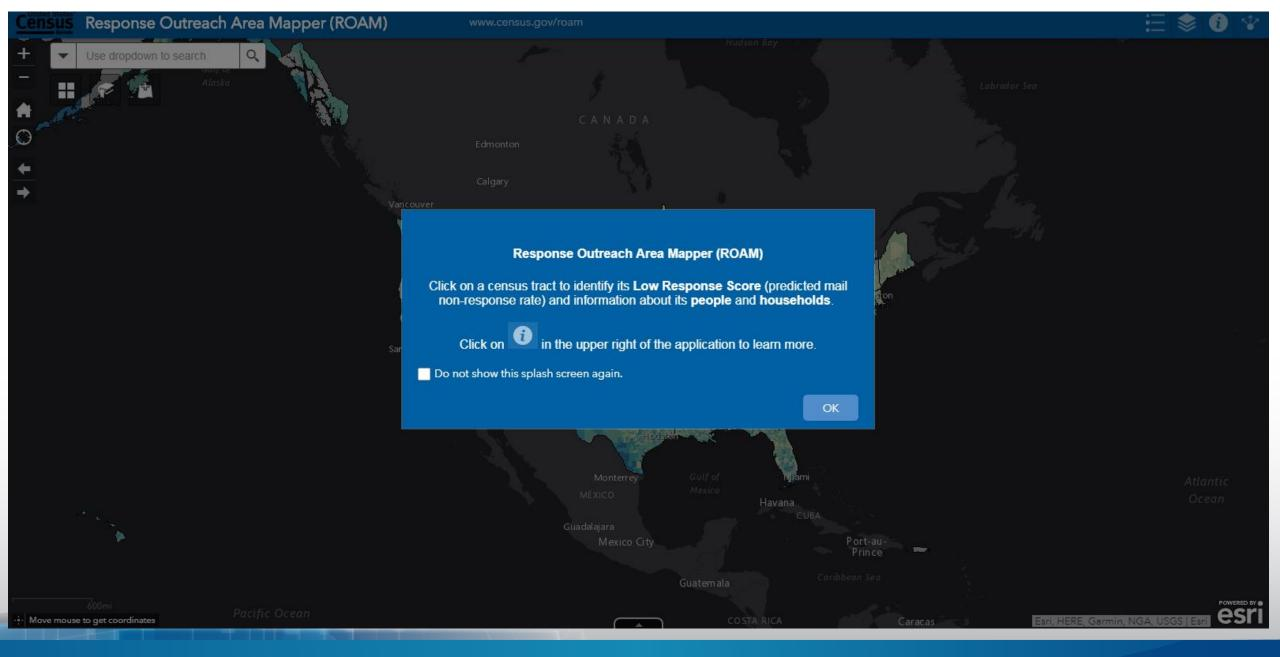
Planning Database

- The 2016 Planning Database (PDB) is a database of U.S. housing, demographic, socioeconomic and operational statistics based on select 2010 Decennial Census and select 2010-2014 5-year American Community Survey (ACS) estimates.
- Data are provided at both the census block group and tract levels of geography. These data can be used for many purposes, including survey field operations planning.
- New to the 2016 PDB is the number of individuals with one or more disabilities.

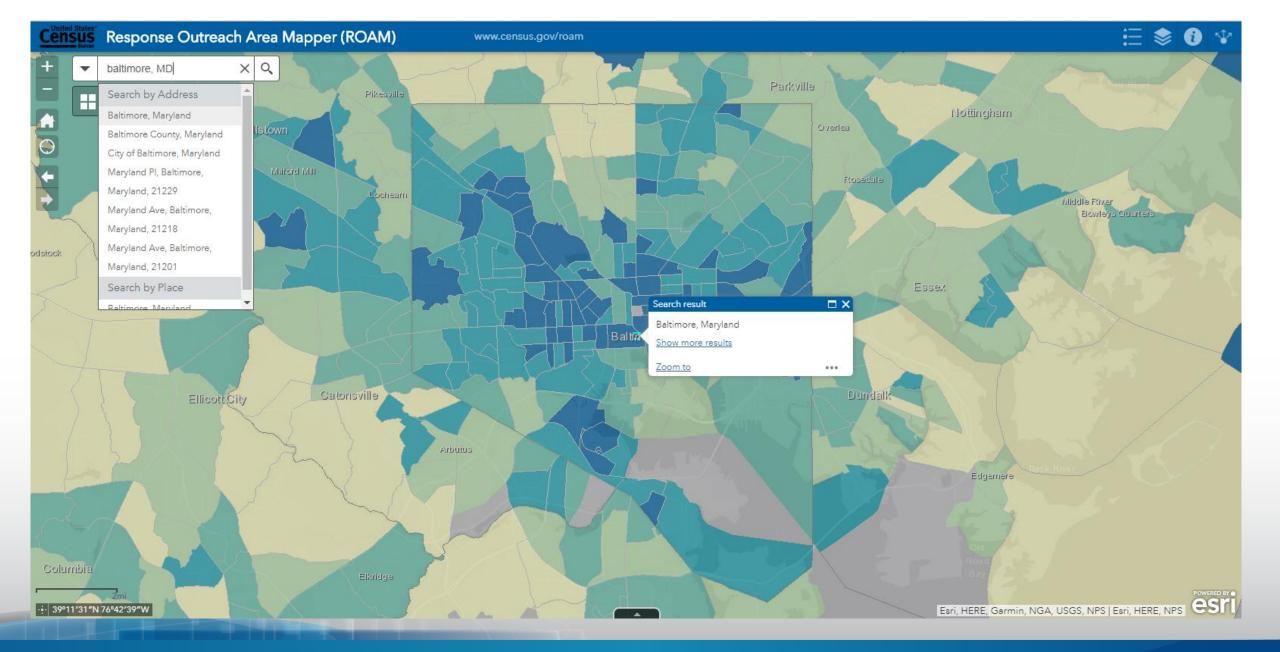
- Potential uses include:
- Identifying geographic areas for special outreach and promotional efforts
- Examining expected completion rates at low levels of geography
- Linking with spatial map data to create thematic maps
- Generating reports, cross tabulations, and simple analyses
- Planning recruitment activities for interviewer-administered surveys and censuses

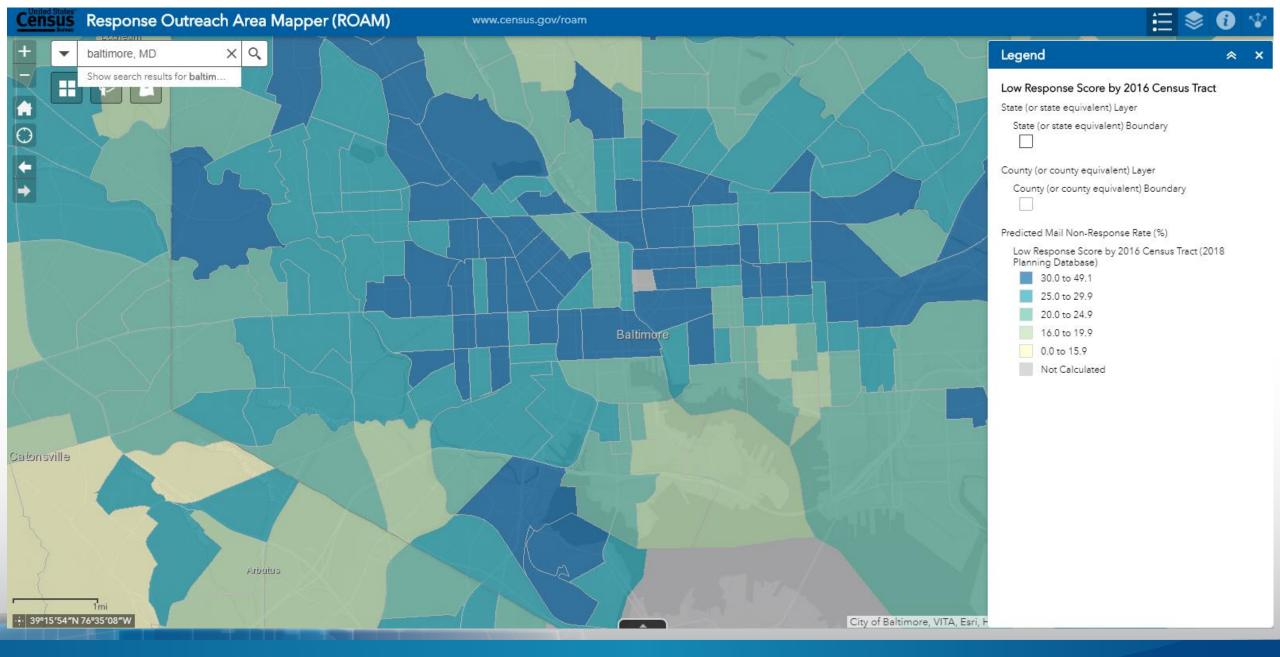


- To help you get started, please reference ROAM's additional resources:
- User Guide
- Data Dictionary
- Frequently Asked Questions









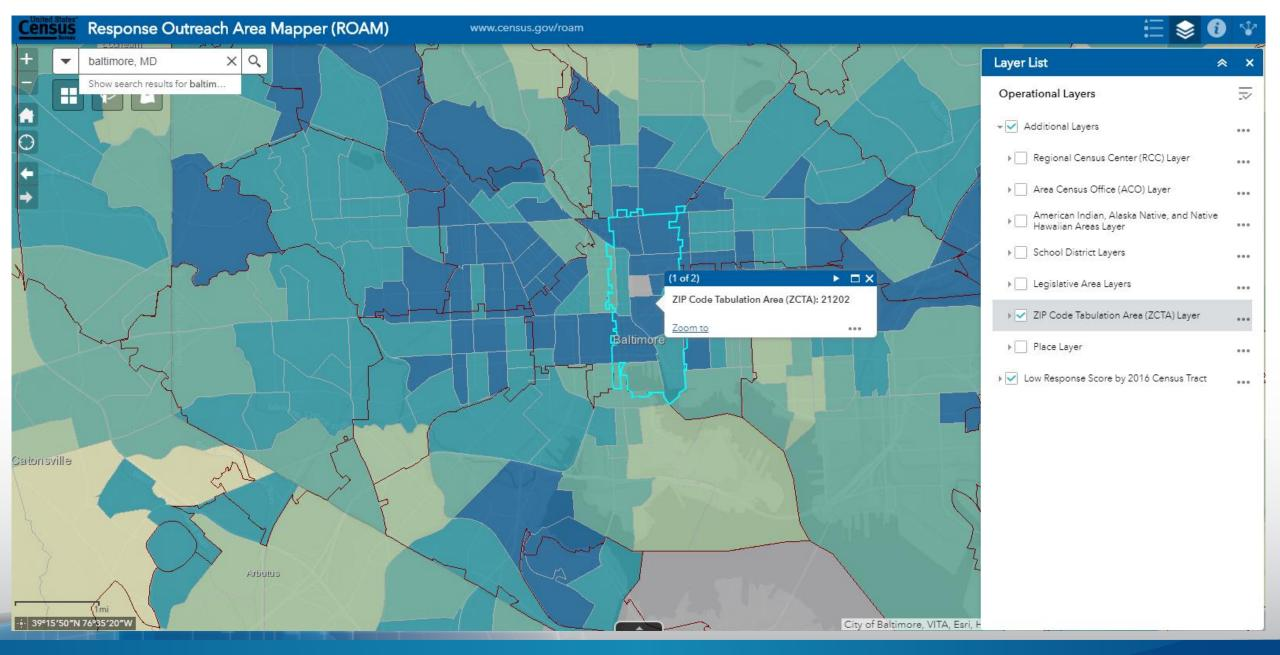
Low Response Score (LRS)

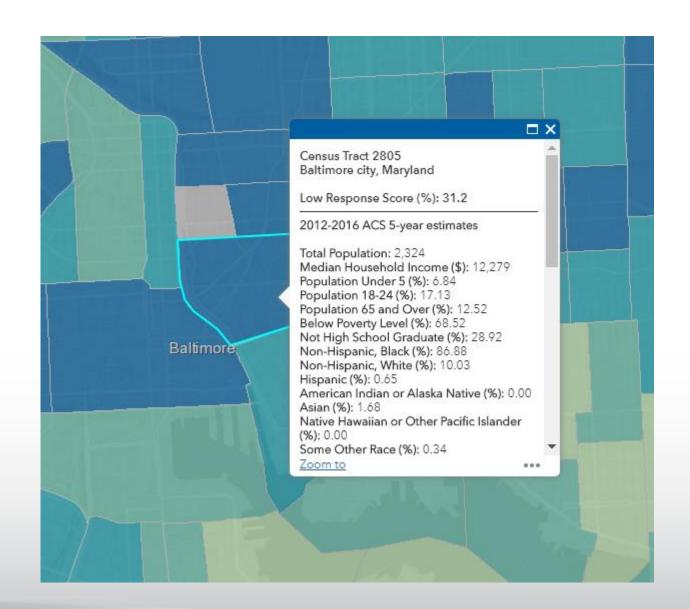
- ROAM is a national map of census tracts shaded by predicted mail non-response rate, otherwise known as LRS.
- You should interpret the LRS as a percentage of households predicted to NOT self-respond to the Decennial Census. The higher the LRS is in a census tract, the harder that area may be to survey.

An LRS is not calculated when a census tract:

- contains zero housing units.
- falls below a minimum threshold for qualifying addresses in the 2010
 Census mailback areas.
- has its 2012-2016 ACS 5-year estimates suppressed to avoid data disclosure.
- experiences a geographic boundary change between its 2010 Census geography and 2016 geography for which the 2012-2016 ACS 5-year estimates are based, making it non-comparable.







■ ▼ L haltimore ML)

Census Tract 2805 Baltimore city, Maryland

Low Response Score (%): 31.2

2012-2016 ACS 5-year estimates

Total Population: 2,324

Median Household Income (\$): 12,279

Population Under 5 (%): 6.84 Population 18-24 (%): 17.13 Population 65 and Over (%): 12.52 Below Poverty Level (%): 68.52 Not High School Graduate (%): 28.92 Non-Hispanic, Black (%): 86.88 Non-Hispanic, White (%): 10.03

Hispanic (%): 0.65

American Indian or Alaska Native (%): 0.00

Asian (%): 1.68

Native Hawaiian or Other Pacific Islander (%): 0.00

Some Other Race (%): 0.34 Foreign Born (%): 1.68

No One in Household Age 14+ Speaks English "Very Well" (%): 1.83

Population 5+ Who Speak English Less Than "Very Well" and Speak Spanish (%): 0.83
Population 5+ Who Speak English Less Than "Very Well" and Speak Russian (%): 0.00
Population 5+ Who Speak English Less Than "Very Well" and Speak Chinese (%): 0.37
Population 5+ Who Speak English Less Than "Very Well" and Speak Korean (%): 0.00
Population 5+ Who Speak English Less Than "Very Well" and Speak Vietnamese (%): 0.00
Population 5+ Who Speak English Less Than "Very Well" and Speak Tagalog (%): 0.00
Population 5+ Who Speak English Less Than "Very Well" and Speak Arabic (%): 0.00

Total Housing Units: 1,053

Total Occupied Housing Units: 983 Renter Occupied Housing Units (%): 93.59

Family Occupied Housing Units with Related Children Under 6 (%): 41.23

Population 1+ Who Moved From Another Residence Within the Last Year (%): 14.39

Vacant Housing Units (%): 6.65 Multi-Unit (10+) Housing (%): 34.95



U.S. Department of Communication
Economics and Statistics Administration
U.S. CENSUS BUREAU
census.gov

Questions ROAM?

Contact:

Noemi Mendez- 1-215-341-8768

Email: noemi.mendez@census.gov

Customer Liaison & Marketing Services Office Communications Directorate U.S. Census Bureau

www.census.gov

www.census.gov/roam