

Solar on Brownfields: An Opportunity for Equitable Outcomes at Scale

Presented November 15, 2024

4th Statewide Brownfields Conference



Solar on Landfill Projects (MES work)

- Utility Scale Solar Energy Coalition (USSEC) published a study in 2018
- Maryland Environmental Service (MES) Landfill Study updated and refined the study in 2022-2024.
- Maryland legislature allowed Community Solar projects to increase from 2 MW to 5 MW-ac.
 - Allows 10 MW colocation if 75% of energy serves LMI or is used for agrivoltaics



List of Landfills

EPARegi State	Program SiteID	SiteInfo SiteName	Address	City	County	ZipCode	Acreage Landfill	AML	REPwrPr Es	tPVCa; UtilPV	Distrib	P\OffgridP NoAcrePGF	II E	stWind Uti	IWnd Comm
3 MD	AML MDN000	3 https://cl POWHATAN MINING COMPANY	6721 WINDSOR MILL ROAD	WOODLA	BALTIMO		0	Υ	https://cimo	.epa.gc		Y	4.25		
3 MD	BROWNFI 91501	https://o CENTER FOR AQUATIC LIFE AND CONSERVATION	101 WEST DICKMAN STREET	BALTIMO	BALTIMO	21230	11.33		https://ci	1.64	Y	Υ	4.18		
3 MD	BROWNFI 128241	https://of FORMER CROP PRODUCTION SERVICES	419 CROSS STREET	CHESTERT	KENT	21620	2.55		https://ci	0.37	Y	Υ	4.3		
3 MD	BROWNFI 154123	https://of SENATOR THEATRE	5904-06 YORK ROAD	BALTIMO	BALTIMO	21212	0.47		https://ci	0.07	Y	Υ	4.22		
3 MD	BROWNFI 241604	https://of 406 N. MADEIRA STREET	406 N. MADEIRA STREET	BALTIMO	BALTIMO	21231	0.02		https://ci	0	Y	Υ	4.23		
3 MD	BROWNFI 10260	https://of 1301 BOYLE STREET	1301 BOYLE STREET	BALTIMO	BALTIMO	21230	0.96		https://ci	0.14	Y	Υ	4.2		
3 MD	BROWNFI 25121	https://of BYRD PARK - FORMER SNOW HILL LANDFILL	MARKET STREET	SNOW HI	WORCEST	21863	15 Y		https://ci	2.17	Y	Υ	4.4		
3 MD	BROWNFI 154141	https://of 1134 HULL STREET	1134 HULL STREET	BALTIMO	BALTIMO	21230	0.3		https://ci	0.04	Y	Y	4.23		
3 MD	BROWNFI 111281	https://ofMCPA	5543 HARFORD ROAD	BALTIMO	BALTIMO	21214	0.75		https://ci	0.11	Y	Υ	4.21		
3 MD	BROWNFI 32561	https://o CITY YARD - NORTH PRONG	400 2 W ISABELLA STREET	SALISBUR	WICOMIC	21801	1.33		https://ci	0.19	Y	Υ	4.37		
3 MD	BROWNFI85341	https://o IMPERO FOODS	120 SOUTH JANNEY STREET	BALTIMO	BALTIMO	21224	0.35		https://ci	0.05	Y	Υ	4.23		
3 MD	BROWNFI 241606	https://of 1300 N. ROSE STREET	1300 N. ROSE STREET	BALTIMO	BALTIMO	21213	0.09		https://ci	0.01	Y	Υ	4.23		
3 MD	BROWNFI 217841	https://of 701 WHITELOCK (TUNEUP CITY)	701 WHITELOCK AVENUE	BALTIMO	BALTIMO	21217	0.42		https://ci	0.06	Y	Υ	4.2		
3 MD	BROWNFI 133465	https://of NATIONAL PARK SEMINARY	9610 DEWITT DRIVE	SILVER SP	MONTGO	20910	18.47		https://ci	2.68	Y	Υ	4.27		
3 MD	BROWNFI 219641	https://of OLD FAIRFIELD	1500 CHESAPEAKE AVENEU	BALTIMO	BALTIMO	21202	8.68		https://ci	1.26	Y	Υ			
3 MD	BROWNFI 156761	https://ofLIBERTY HEIGHTS SHOP RITE	4610-12 MAINE AVENUE	BALTIMO	BALTIMO	21207	5.6		https://ci	0.81	Y	Υ	4.24		
3 MD	BROWNFI 241605	https://of 1564 ABBOTSTON STREET	1564 ABBOTSTON STREET	BALTIMO	BALTIMO	21218	0.04		https://ci	0.01	Υ	Υ	4.21		
3 MD	BROWNFI 217861	https://of BIG CITY FARMS	4825 WINSDOR MILL ROAD	BALTIMO	BALTIMO	21207	5.25		https://ci	0.76	Υ	Υ	4.25		
3 MD	BROWNFI 10303	https://of WILSON FARM SITE	SHERIFF ROAD	HYATTSV	PRINCE G	20785	3		https://ci	0.43	Υ	Υ	4.26		
3 MD	BROWNFI 10319	https://ofFORT MCHENRY SHIPYARD	1201 WALLACE STREET	BALTIMO	BALTIMO	21230	13.8		https://ci	2	Y	Υ			
3 MD	BROWNFI 10230	https://of COLLINS ELECTRONICS PROPERTY	OLD LOVE POINT ROAD	STEVENS	QUEEN AI	21666	7		https://ci	1.01	Y	Υ	4.31		
3 MD	BROWNFI 10187	https://of DICKMAN STREET SITE (MIDDLE BRANCH PARK)	101 W. CROMWELL STREET	BALTIMO	BALTIMO	21230	7		https://ci	1.01	Y	Υ	4.18		
3 MD	BROWNFI 10223	https://of CARROLL-CAMDEN AREA/WARNER STREET CORRIDOR-	WARNER & HAINES STREET	BALTIMO	CARROLL	21201	25		https://ci	3.62	Y	Υ	4.23		
3 MD	BROWNFI 10225	https://of 7520 MAIN STREET PROPERTY	7520 MAIN STREET	SYKESVIL	CARROLL	21784	0.3		https://ci	0.04	Y	Υ	4.22		
3 MD	BROWNFI 10263	https://of FORMER FAMOUS DRYCLEANERS	114 B SOUTH MAIN STREET	FEDERALS	CAROLINE	24011	0.11		https://ci	0.02	Y	Υ	4.35		
3 MD	BROWNFI 10293	https://ofTRIUMPH INDUSTRIAL PARK - PARCEL 573, LOT 5-PARCE	BLUE BALL ROAD	ELKTON	CECIL	21921	3		https://ci	0.43	Υ	Υ	4.2		
3 MD	BROWNFI 13260	https://ofSOUTHERN GALVANIZING	33100 FOX RD	ROSS FAR	TALBOT	21601	0		https://cimo	.epa.gc		Y	4.34		
3 MD	BROWNFI 13240	https://of CONTINENTAL CAN/3500 BIDDLE STREET	3500 BIDDLE ST.	BALTIMO	BALTIMO		0		https://cimo	epa.gc		Y	4.23		
3 MD	BROWNFI 13244	https://of PORT LIBERTY	500 FAYETTE ST E	BALTIMO	BALTIMO	21202	30		https://ci	4.35	Y	Υ	4.2		
3 MD	BROWNFI 32481	https://of BROCK STEEL	220 WEST KING STREET	CUMBERL	ALLEGAN'	21502	0.04		https://ci	0.01	Y	Υ	4.01		
3 MD	BROWNFI 32741	https://ofFORMERTRI-STATEOILTERMINAL	305 MARKET STREET	SNOW HI	WORCEST	21863	2.3		https://ci	0.33	Y	Υ	4.4		
3 MD	BROWNFI 31981	https://of ACME BUSINESS PARK - ROSEMONT	2100 BLOCK OF W. LAFEYETTE AVENUE	BALTIMO	BALTIMO	21502	8.42		https://ci	1.22	Y	Υ	4.24		
3 MD	BROWNFI 170461	https://of 1400-1428 GREENMOUNT AVENUE	1400 GREENMONT AVENUE	BALTIMO	BALTIMO		0.5		https://ci	0.07	Y	Υ	4.2		
3 MD	BROWNFI 10272	https://ofGILBERT TANK FARM - PARCEL 463	WATER STREET	HAVRE D	HARFORD	21078	1.59		https://ci	0.23	Y	Υ	4.12		
3 MD	BROWNFI 10279	https://of HAMPTON BUSINESS PARK	8901 EDGEWORTH DRIVE	CAPITOL	PRINCE G	20743	62		https://ci	8.99 Y		Υ	4.26	0.78	Y
3 MD	BROWNFI 31901	https://of 101 GARRETT STREET	101 W GARRETT ST	BALTIMO	BALTIMO	21225	9.5		https://ci	1.38	Y	Υ	4.18		
3 MD	BROWNFI 32761	https://o HOLT TRUCKING	6707 EADS STREET	SEAT PLEA	PRINCE G	20743	0.29		https://ci	0.04	Y	Υ	4.26		
3 MD	BROWNFI 33201	https://o WARNER STREET WETLANDS	EAST OF S. EUTAW STREET	BALTIMO	BALTIMO	21230	5.3		https://ci	0.77	Y	Υ	4.2		
3 MD	BROWNFI 133466	https://of CENTER FOR AQUATIC LIFE CONSERVATION	2400 CLARKSON STREET	BALTIMO	BALTIMO	21230	12.97		https://ci	1.88	Υ	Υ	4.18		



What makes a Landfill a Good Pick

- Not within critical areas or wetlands,
- Not in flood plains,
- Provide standoff from roads, structures and parcel boundaries,
- Provide standoff from forested areas,
- Land slope <10%,
- Conform to local ordinances,
- Close to an electrical interconnection point,
- Size large enough to justify economic development.



Example




Figure 1 – Norris Farms Landfill Suitable Solar Development Area (Parcel Polygons), with land sloped greater than 10% shown in red.

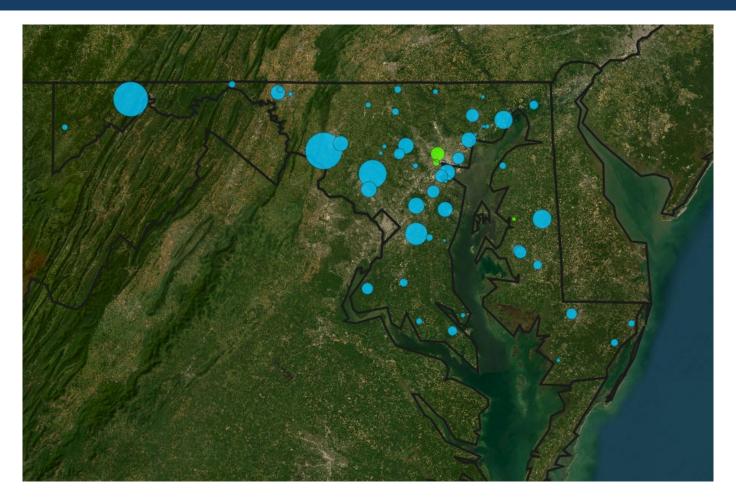


List of Suitable Landfills

		Solar Existing	Solar		Distance to Nearest						
		Potential for	Capacity		Transmission						
	Solar Site Owner	more, N)	(MW)	Acreage	Line (Miles)	Active	Landfill Site Admin	City	County	Zip Code	Utility Service Provider
ste Landfill	Quantum Maryland LLC	N	63.32	205.9	0.00	N	Alcoa - Eastalco Works	Frederick	Frederick	21703	Potomac Edison Company
	Allegany Coal-Land Co	N	59.40	193.1	0.00	N	Allegany County Department of Public Works	Frostburg	Allegany	21532	Potomac Edison Company
	Montgomery County	YP	38.38	124.8	0.37	N	Montgomery County Government	Laytonsville	Montgomery	20882	Pepco
nitary Landfill	Prince George's County	N	36.51	118.7	0.19	N	Department of the Environment	Upper Marlboro	Prince George's	20774	Pepco
Solid Waste Faci	li Maryland Environmental Service	N	29.98	97.5	1.72	Υ	Maryland Environmental Service	Ridgely	Caroline	21660	Delmarva Power
	The Pusey Family LLC	N	28.99	94.3	2.27	N	Town of Aberdeen	Aberdeen	Harford	21001	BGE
	MNCPPC	N	25.29	82.2	0.54	N	Department of the Environment	Bowie	Prince George's	20720	BGE
	Mayor & City Council of Baltimore	N	24.33	79.1	0.17	Υ	Baltimore City Department of Public Works	Curtis Bay	Baltimore	21226	BGE
.andfill	Baltimore County	N	24.22	78.7	1.27	N	Baltimore County Department of Public Works	Woodstock	Baltimore	21163	BGE
	Montgomery County	N	24.14	78.5	0.14	N	Montgomery County Government	Rockville	Montgomery	20850	Pepco
	Frederick County Commissioners	YP	23.00	74.8	3.96	N	Department of Solid Waste Management	Frederick	Frederick	21704	Potomac Edison Company
	City of Annapolis	Υ	22.99	74.7	1.18	N	Novis Renewables, LLC	Annapolis	Anne Arundel	21401	BGE
ill Solid Waste N	a Baltimore County	N	22.77	74.0	0.65	Υ	Baltimore County Department of Public Works	White Marsh	Baltimore	21162	BGE
	Washington County Commissioners	N	22.10	71.9	1.14	Υ	Department of Solid Waste and Watershed Programs	Hagerstown	Washington	21740	Town of Williamsport
d (Heavenly Wa	te Harford County	N	19.28	62.7	1.98	Υ	Harford County	Bel Air	Harford	21014	BGE
	Anne Arundel County	N	18.51	60.2	0.29	Υ	Anne Arundel County Department of Public Works	Glen Burnie	Anne Arundel	21060	BGE
	Anne Arundel County	N	18.23	59.3	0.04	Υ	Anne Arundel County Department of Public Works	Severn	Anne Arundel	21144	BGE
ndfill*	Maryland Environmental Service	N	17.42	56.7	1.20	N	Maryland Environmental Service	Easton	Talbot	21601	Choptank Electric Cooperative
Solid Waste Facil	it Town of Easton	YP	17.28	56.2	0.88	N	Maryland Environmental Service	Easton	Talbot	21601	Choptank Electric Cooperative
	Browning-Ferris LLC	N	17.01	55.3	1.43	N	Baltimore County	Baltimore	Baltimore	21222	BGE
	Charles County Commissioners	N	16.34	53.1	0.49	N	Environmental Resources Division Charles County Public Works	La Plata	Charles	20646	Southern Maryland Electric Co

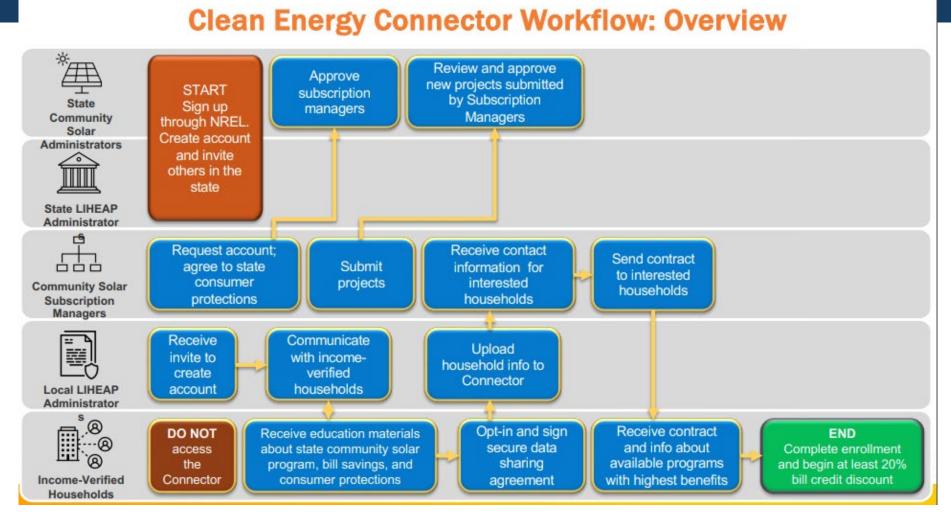


Landfill Map





LIHEAP/DHS/Community Solar Nexus





Community Solar Area of Interest (AOI- 3) Previously referred to as Project ABC

- Community Solar projects built on landfills with MEA incentive
- Subscription to Low Income subscribers only
- 50% of the energy provided to Low Income subscribers for free
- Remaining energy sold at 25% discount to utility rate
- DHS involvement with benefit allocation
- Provides a dual use for the landfill
- MEA will consider landfills not on the MES "Suitable Landfills List"



Organizations with Solar Landfill Experience

- Can not penetrate the landfill cap
- Must work around methane flaring system or capture piping
- Heavy equipment may be limited on the landfill cap, hence special equipment may be necessary for installation.
- Added permitting requirement

Organizations with Solar Landfill Building Experience

Standard Solar	Turning Point Energy	Synergen Solar
Pippin Farms	Nautilus Solar	Pivot Energy
Clean Capital	Calvert Energy	Altus Power
Ameresco	Syncapha Capital,LLC.	



Vision

- Many possible uses for a landfill/brownfield, solar is just one choice.
- It provides a dual use for the space and allows solar to be developed and deployed to reduce the pressure on prime farmland.
- Continues to allow for vegetation and pollinator friendly habitat.
- Most brownfields/landfills are not visible to the general public so large scale solar should not be a problem.
- Provides possible power for a utility microgrid.
- This is our vision. Help us make it a reality.







Thank You

David L. Comis

Senior Clean Energy Program Manager

E: David.Comis@Maryland.gov

P: 410.537.4064

Brandon W. Bowser

Section Chief, Clean Energy and Resilience

E: BrandonW.Bowser@Maryland.gov

P: 443.306.0304

Energy.Maryland.gov | 410.537.4000

