RESOURCES FOR REINVESTMENT AND REVITALIZATION

Pat Haddon, AICP

Michael Bayer, AICP

Sylvia Mosser, AICP

Deborah Bilek



CPAT

Community
Planning
Assistance
Teams



Community Planning Assistance Teams

- Technical assistance for underserved communities
- Tailored to community's needs
- Curated team of multidisciplinary experts
- Nominal community investment
- Short and longer-term recommendations













And much more...

CPAT Project Key Deliverables



COMMUNITY ENGAGEMENT



VISUALIZATION







planning.org/cpat

Maryland CPAT Projects


North Beach (2015)



Brooklyn, Baltimore (2016)



Harford Co. (2016)



A Community Planning Assistance Team Visits North Beach



planning.org/cpat

Study Area

Town
Outline
(red)
Study Area
(blue
overlay)



Study Area

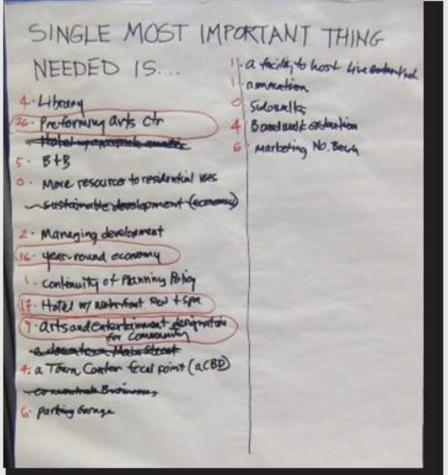


Three public meetings, extensive reconnaissance and interviews.




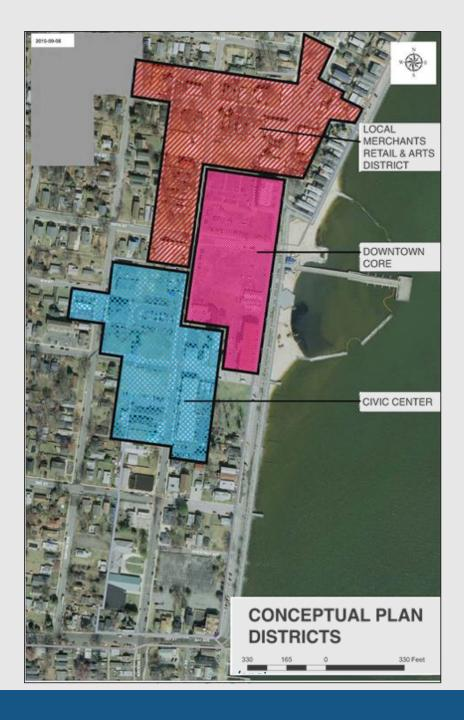
Public Input





The Plan Was Delivered



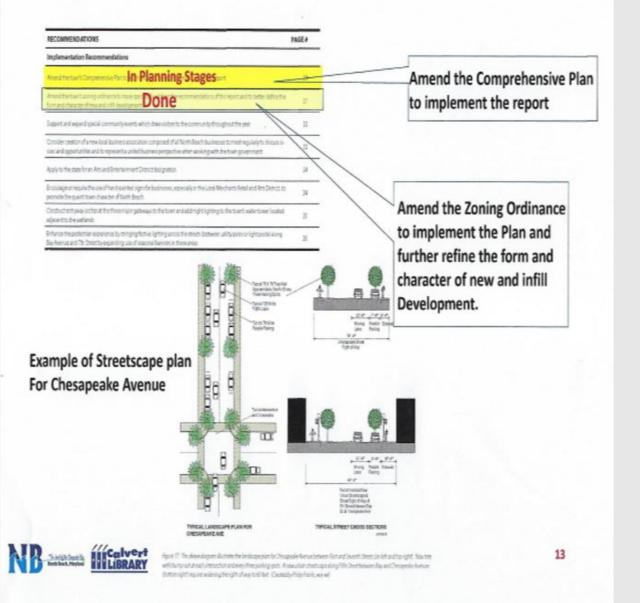


SUMMARY OF RECOMMENDATIONS

This report consists of frace additional chapters. The next chapter Polices, Values and Research Driving the Part) outlines the factors which influenced the Team's recommended pain. The following chapter (the Part) presents the recommended Downtown Pain, The last chapter (implementation) discusses the steps necessary toward implementation of the plan.

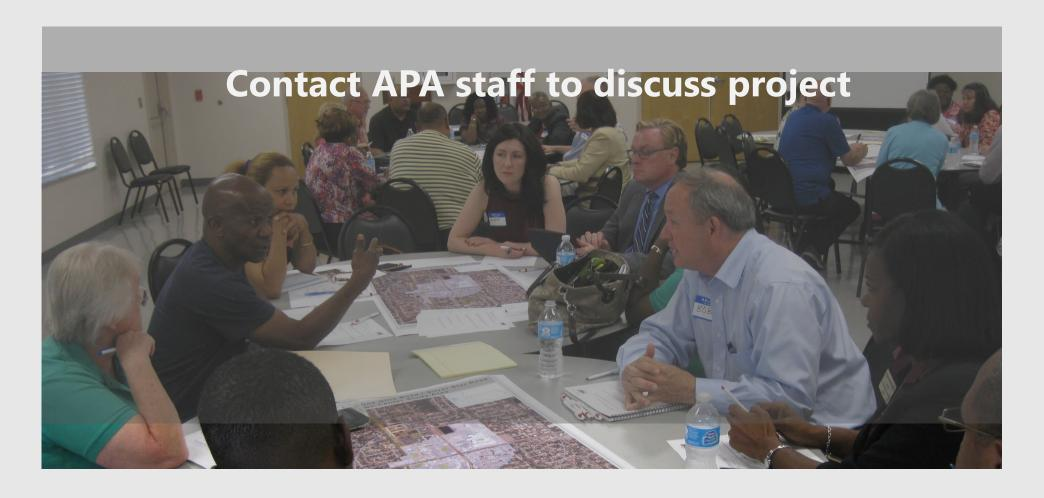
Following is a summary of the key recommendations of the Team for the Downtown Plan and its implementation.

RECOMMENDATIONS	PAGE#
Plan Recommendations	Develop area along Chesapeake Ave in vicinit
Concentrate all local-rensing and visitor-rensing retail and senios establishments in a single, compact we focused on the intersection of Fifth Street and Bay Avenue.	A. c. and anomited of Posterining or bosons
Complete Section and the section Work in Progress	service facilities.
Desclop a SII- to 110-room hotel and conference center, as proposed by a local descloper, in the Towns Avenue, south of Fifth (street	town Core along Bay 20
Negotiate with Saint Anthony's Church for public um of its large paking lot on Cheragealie Avenue sout ing operal events and at times of peak beach use.	Locate off-street parking to support Downtown
Support the development of a Performing Arts Center, and locate it within the new Downtown Care on of Fifth Street and Bay Avenue	Core uses, provide needed added additional
and provide record additional space. Work in Progress	spaces .
Make the breshfort in the Downtown Core over more active and attractive through the placement of o on the bresh, retail uses on the Boardouik, and an informal restaurant (or cash shack) at the end of the F	
Locate the new county bands library lielocated from Cheapealle Beach) on the securit site on Cheapea Third Street.	naise the elevation of ellesapeake Ave
Displip the scent ste on Chespeale Avenue such of That Lither with senior epatement, much like; the nextly senior housing on the east side of Chespeale Avenue.	between 3 rd & 5 th St.
Remit and encourage development of bed and breakfast buildings on the small vacant site on Bay Aver Avenue	search of Chethat 25
Oreigiben the Local Mechanic Retail and Arts Cistics to provide a character to Elevationer that is usign	Upgrade the appearance of Chesapeake Ave
Restricted of Despuis AuStreet Raised in electric Asset for to	from 1st St to 7th St thru planting of street
Upgrate the appearance of Oreignable Averue "Distribute to Several Street through the planting tree well-beatending into the pasking large from it Done	trees in tree wells extending into the
the more than the group may provide a provide a contract of the contract of th	parking lane.



15

How does a community get CPAT's help?



planning.org/cpat 16

More resources available:

CPAT webpage


planning.org/CPAT

Contact

CPAT@planning.org

312.786.6359

planning.org/cpat 17



A brownfield is a property, the expansion, redevelopment, or reuse of which may be complicated by the presence or potential presence of a hazardous substance, pollutant, or contaminant. It is estimated that there are more than 450,000 brownfields in the U.S. Cleaning up and reinvesting in these properties increases local tax bases, facilitates job growth, utilizes existing infrastructure, takes development pressures off of undeveloped, open land, and both improves and protects the environment.

Maryland Department of the Environment Land Use Restoration Program https://mdewin64.mde.state.md.us/LRP/index.html

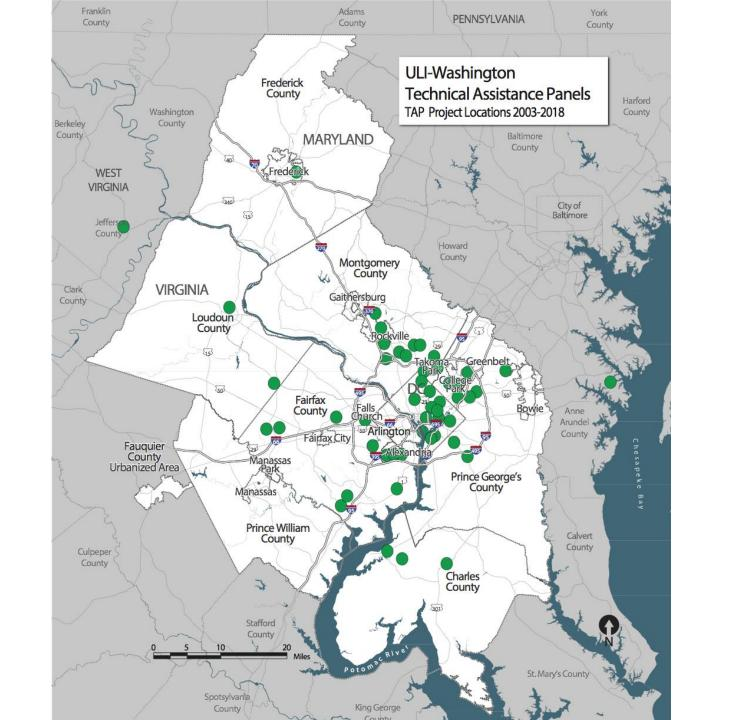
Local Brownfield Success Story - Harbor Point @ Baltimore's Inner Harbor https://www.harborpointbaltimore.info/history/

New Jersey Institute of Technology Technical Assistance for Brownfields

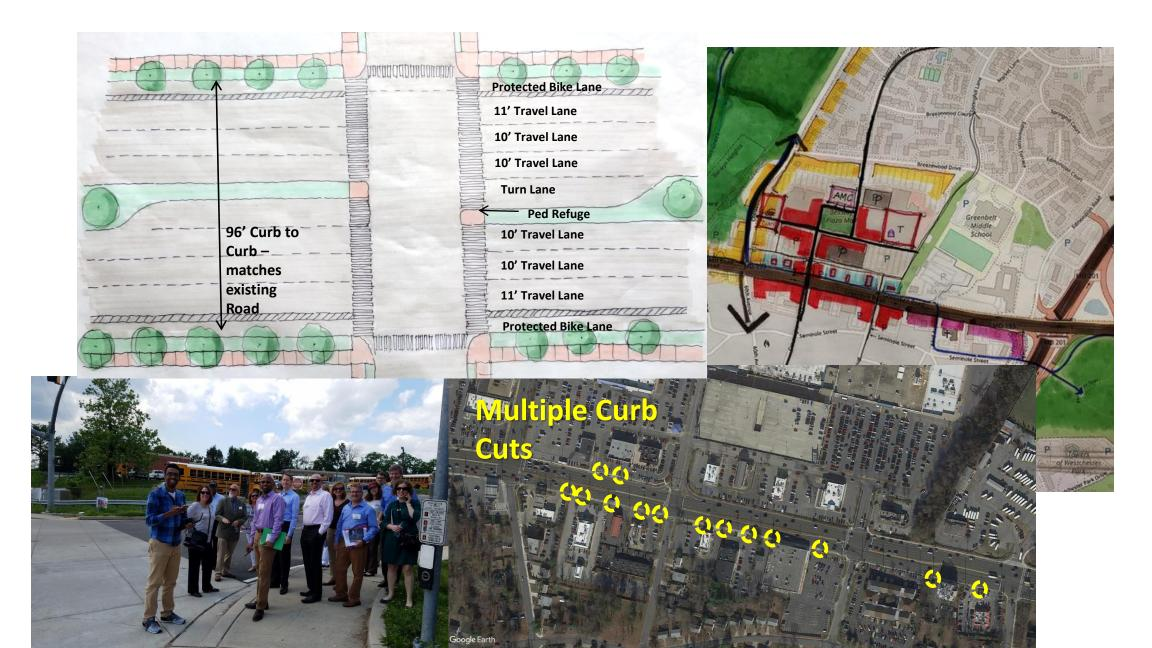
https://www.njit.edu/tab/new-homepage/

ULI Washington Technical Assistance Panel Program





Creating a Future for Greenbelt Road/MD-193

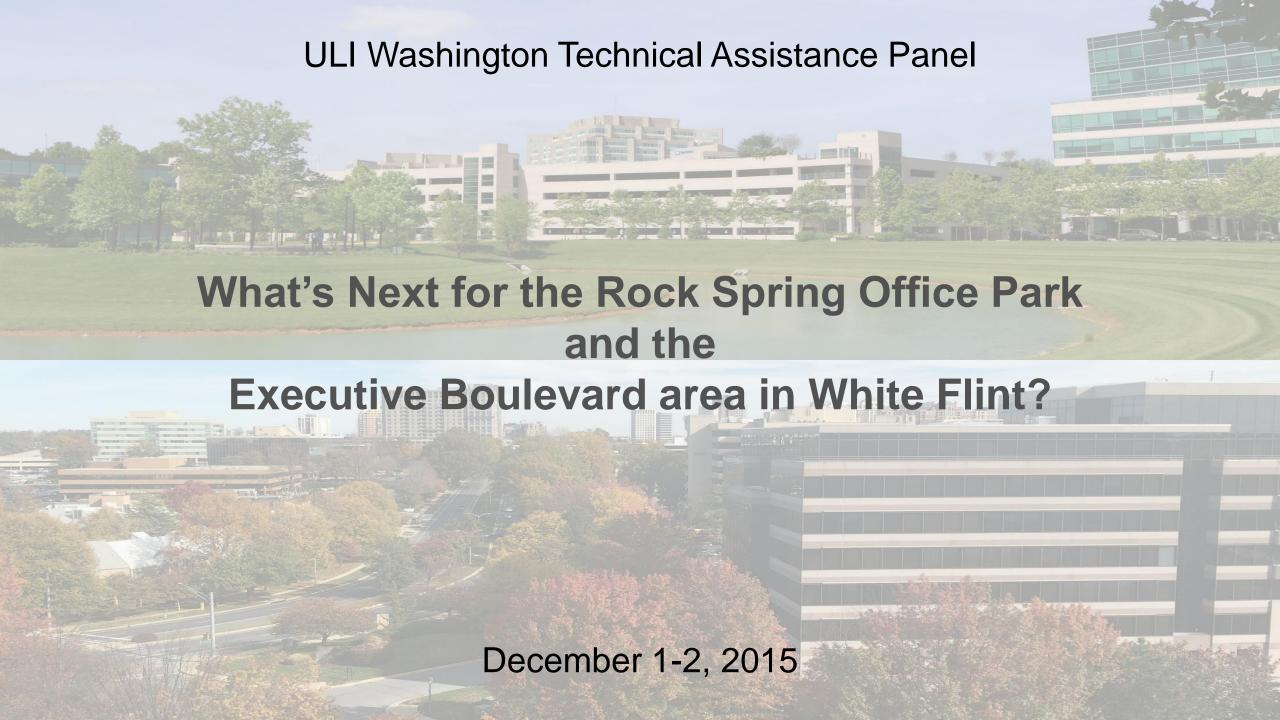



Land Assemblage Strategies for the Glenmont Shopping Center



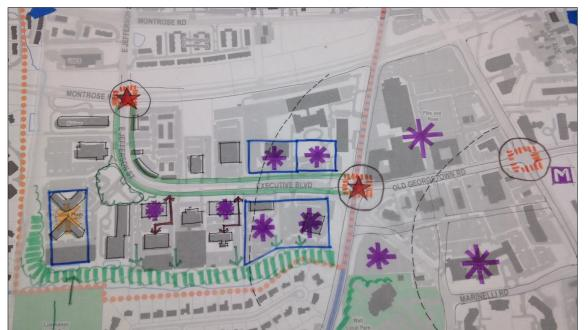
Land Assemblage Strategies for the Glenmont Shopping Center







What's Next for Office Parks in Montgomery County?



Executive Blvd Framework Plan



Learn more at:

https://washington.uli.org/what-we-do/technical-assistance-panels/



REINVEST MARYLAND 2.0 TOOLKIT

Michael Bayer, AICP

Manager of Infrastructure and Development

October 26, 2018



- Reinvest Maryland is an opportunity to:
 - work together (local/state and across agencies)
 - strengthen collaborative efforts to support revitalization and reinvestment; and
 - engage stakeholders of all types in the effort to rebuild our communities and improve our quality of life







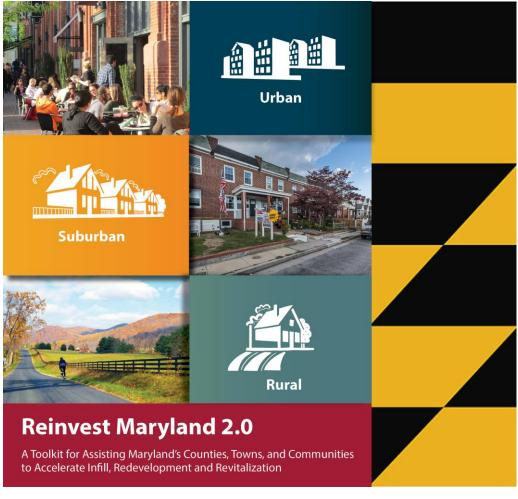


- Expands the 2014 Reinvest Maryland report into a "toolkit":
 - to encourage local communities to consider redevelopment projects in partnership with the private sector,
 - supported by public programs and resources





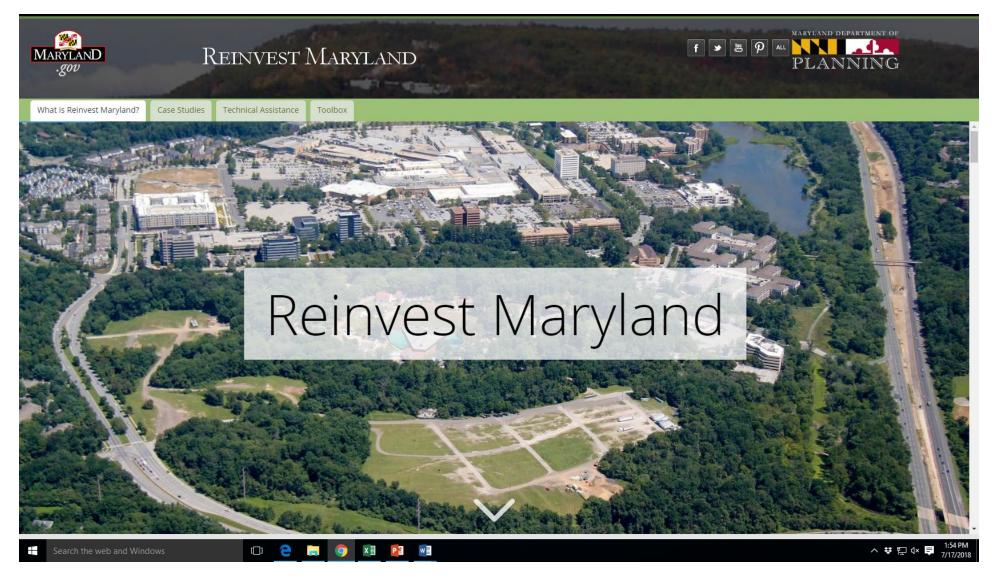




Report Released in June 2018



- Sustainable Growth Commission initiative, staffed by MDP
 - Interactive website featuring case studies, tools, resources and a searchable toolbox of funding opportunities,
 - Featuring best practices, maps, photos and multi-media for use by planners and the public,
 - "One stop shop" highlighting reinvestment activities throughout the state



http://apps.planning.maryland.gov/reinvestmd/



REINVEST MARYLAND 2.0 TOOLKIT

Michael Bayer, AICP

Manager of Infrastructure and Development

October 26, 2018

