Maryland: uniquely positioned

• State

- Regional
- National



Federal employees

• Over 400,000 in MD communities

• Looking for local "best practices"



Department of the Interior



National Park Service




• U.S. Fish and Wildlife Service



Nature Deficit Disorder

• Author Richard Louv



- Last Child in the Woods
- Concerns about health and well being of children, expand potential partners
- Suggestions for transforming our communities



["]As a matter of policy, the conservation services should view the child-in-nature as an endangered species, an indicator species of the future -

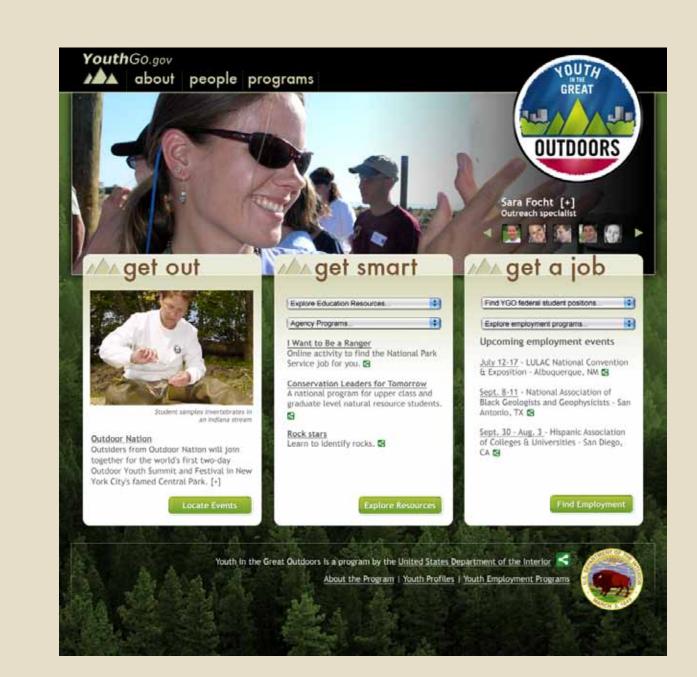
because if the young are not bonding with nature now, who will care about refuges in the future?"

-Richard Louv, 2007

Youth in the Great Outdoors


- Next generation of conservation leaders
- Goal: increase youth employment by 50%





Youth in the Great Outdoors

- Educate
- Engage
- Employ



Let's Move!




- FLOTUS
- Let's Move Outside



National Park Service

• Park Prescriptions

- Jr. Ranger programs lead by SCA interns
- A Trail to Every Classroom



nps.gov (hume)



Potomac Heritage

where many.

Quicklinks:

Directions

National Scenic Trail District of Columbia, Maryland, Vegitia, Permiphania

Operating Hours & Seasons

Firearms Law Information

NPS Trail Office Activities

Report Fiscal Year 2010

Fees and Reservations



PARK HONK

PLAN YOUR VISIT PHOTOE & MULTIMEDIA HISTORY & CULTURE NATURE & SICIENCE

FOR TEACHERS PARK MANAGEMENT

SUPPORT YOUR PARK PARK NEWS

Españel Site Indee

Frequently Asked Ouestions Contact Us

Making

Experience the Corridor of Commerce First Imagined by George Washington

printer frie

National Park Service U.S. Department of the Interior

The Potomac Hentage National Scenic Trail is a network of locally-managed trails between the mouth of the Potomac River and the Allegheny Highlands. Through five geographic regions, the varied Trail segments are a means to explore the origins and continuing evolution of the Nation. To date, 830 miles of existing and planned trails have been recognized as segments of the Trail network.

Explore the diversity of the Trail corridor: Some ideas for travel & outdoor recreation

A click here will take you to a suite of travel itineraries associated with various Trail segments. Developed through consultations with staff of agencies and organizations throughout the Trail corridor, the site is a portal to the Trail network and a wide range of outdoor experiences.

A Hiker's Guide to the Potomac Heritage Trail

Click here to access the first edition, completed in early

G Interne



Oct 06, 2010 | Categories: C&O Canal | Tags: Bicycling, History, Museum/Visitor Cer

A Gourmet Picinic in the Lockhouse



See the inside of a rustic lockhouse-at midnightin historic Lockhouse 6, enjoying the solitude an lockkeeper's family did. With a stop in Potomac, pack in provisions for a memorable candle-lit me upstream from Lockhouse 6 are [...]

Oct 06, 2010 | Categories: C&O Canal | Tags: Bicycling, Camping, Hiking, History | Le

Birding By Day, A Night In Pennyfie



Enjoy what many say is the best birding al spend the night in a Canal Quarters at Penr across the canal from where President Clev hike along the C&O Canal offers sweeping hugs close to rocky cliffs that tumble into

Freedom's Run 26 miles through 4 National Parks









Tigers on the Trail

 $\overline{=}$





NEWSROOM

Wetlands

Northeast Newsroom Multimedia Archive Nationwide News Publications Federal Register Conservation Library Picture Library

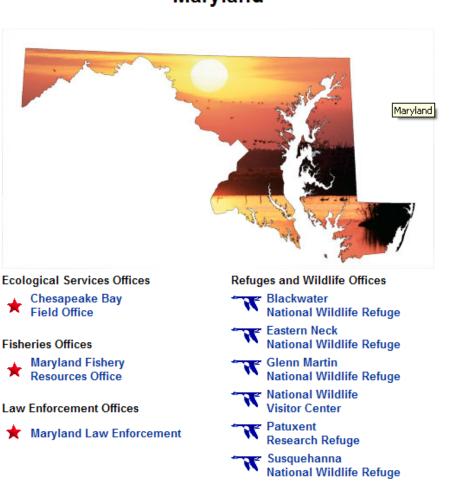
Fish, Wildlife & Plants

CONNECTING WITH NATURE

Connecting People with Nature Let's Go Outside! Just for Kids

MANAGEMENT

Ecological Services Wildlife and Sport Fish Restoration Field Reports Fisherias



Conserving the Nature of America

44



U.S. Fish & Wildlife Service

Connecting People with Nature

Northeast Region

Search



Connecting with the Natural World

Home

Parents

Educators

Children

Resources Near You

Learn More

Featured Programs





Children and nature...

What does it mean to be connected with nature? The feel of grass beneath your feet, the rain on your face or even the sensation of beach sand running through your fingers - all of these things are part of our relationship with nature. When was the last time you went outside to simply sit and listen to a morning chorus of birds or to the steady rumble of wood frogs in some distant forest pool? For many of us these experiences are simply brief escapes, moments of peace in an otherwise busy and stressful day, but for our children these moments are the world. Taking the time to introduce our children to nature and to educate them about the wonders of the environment they live in allows them to develop a sense of place, an understanding of the natural world that will continue to teach and inspire them for a lifetime.

As a society we are losing our connection to nature. Studies have shown that the time we spend outside helps to alleviate stress while also providing benefits to our mental and physical health. Even just taking five minutes a day to engage with the natural world can significantly impact a person's quality of life. Children, as well as adults, benefit from time outdoors. Youth

Featured Programs




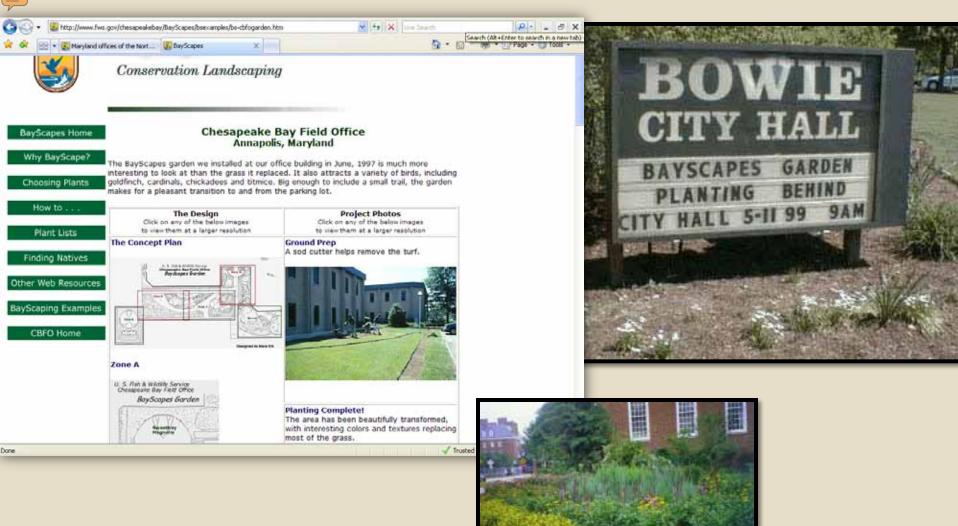
Duck Stamp Program Conservation through the arts



2010-2011 JUNIOR DUCK STAMP

Refuges





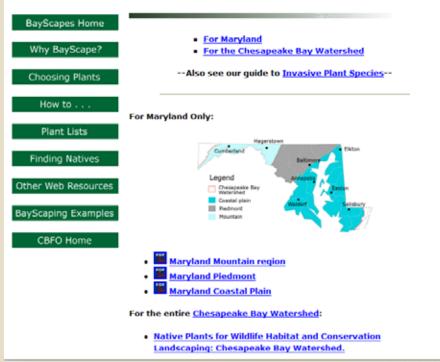
Bayscaping



BayScapes

Conservation Landscaping

Native Plant Guides



Native Plants for Wildlife Habitat and Conservation Landscaping Chesapeake Bay Watershed

Done

Schoolyard Habitats



 $\overline{=}$







Chesapeake Bay Field Office

		Northeast Region
	Search	
Databar 28. 2010		
HOBE WELCOM Who We Are Castacte Leastion Castacte Leastion Castantian WHOLIFE & HASHTATS Endangeneti & Theosthemed Sposine Fish Migratory Illich Submerged Aquatic Vegetation (SAV) Wellands	Looking for a report? Visit our stream publications page.	Like capillaries bringting blood and nutrients to vital organs in a body, streams are the iifeblood of a watershat. Streams flow over and Derough the landscape, ourrying water, nutrients, detritus (decaying organisms and, in some cases, sollutants documencam to larger botics
WHAT WE DO FOR YOU Buryncapes Chesopeithe Bay Crastal Program Endergored Species Program Ender ontoental Contaminante Parmora for Fish and Wildle Schuchyned Haddan Stream Restoration	Still glides the stream: and shall lorever glide: the form remains: the function rever dies million investeem. The flow Duster, 1122 Streams Bring Life to a Watershed The Onesopake Bay stresmesh directides all the land, rivers creaks and streams that drais into the Onesopake Bay. There are more hum 100.000 miles of streams and creaks in this watershed and virtually everyone living here lives within a half-mile of a stream or creak that west-thand y flows all of the Bay. Streams shape our landscape. Flowing water transforms land features, transporting and depositing tool toon one place to another. Deposited onto a floodplan, these mineral-rich sols are highly prized as familiand. Streams are an important source of freshwater for our reservors.	

Myersville Stream Partners: •Chesapeake Bay Foundation •Fish and Wildlife Service •Town of Myersville •Monocacy and Catoctin Watershed Alliance

Trout Unlimited


•Highlands Action Program

•Many volunteers!!

National Conservation Training Center







Potomac Valley Audubon Society

...people dedicated to preserving, restoring and enjoying the natural world through education and action.



Check out the <u>latest calendar of events</u> to keep informed about all the many PVAS activities.

Birdseed orders can be picked up November 6.





Co-sponsored with program will be at NCTC. The topic will be Craig Sti Species Coordinate





- Balancing Nature and Commerce in Communities that Neighbor Public Lands
- Basic Training with Land Trust Executive Directors
- Compatible Land Use Planning around Military Installations
- Conservation Easements Stewardship
- Conservation Options: The Land Protection Toolbox
- Conserving Land with Conservation Easements
- Diversity & Conservation: A New Model for the 21st Century
- GIS Tools for Strategic Conservation Planning
- Strategic Conservation Planning Using a Green Infrastructure Approach
- The Practice of Environmentally Sensitive Development
- Strong Organizations: Fundraising and Stewardship Costs
- Vision and Values with Peter Forbes
- DISTANCE LEARNING OFFERINGS:
- How to Start a Sustainable Tourism Program Broadcast
- Building Partnerships Satellite Workshop
- Keys to Success in Communities that Neighbor Public Lands Broadcast.
- The Practice of Environmentally Sensitive Development ONLINE Course

National Green Infrastructure Conference 2011

- February 23-25, 2011 in Shepherdstown, WV Join Us! To hear nationally recognized speakers from across the country discuss key elements for success and vital lessons-learned. Be part of developing the strategy for the future of green infrastructure!
- Strategic Conservation Planning Using the Green Infrastructure Approach
- March 21-15, 2011 in Shepherdstown, WV Green Infrastructure is our Nation's natural life support system - an interconnected network of natural lands and other open spaces that conserves ecosystem values and functions and provides associated benefits to human populations.

Likely suspects, common goals



"Why should I care about future generations, what have they ever done for me?"

- Groucho Marx

