Historical Survey of Eastport

University of Maryland

College of Information Studies ("Maryland's iSchool")

INST742: Implementing Digital Curation - Spring 2017

City of Annapolis PLANNING & ZONING

PETE Gutwald, Dir.



Historic Preservation Division:

LISA Craig, ROBERTA Laynor, SHERI Pippen

MICHAEL Dowling

Comprehensive Planning Division:

SALLY Nash

Management Info. Tech. / GIS:

SHAWN Wampler

Annapolis Historians:

JANE McWilliams, JEAN Russo

UMD PALS

URI Avin KIM Fisher JACK Narron

UMD College of Info. Sci.

Digital Curation Innovation Center (DCIC)

RICHARD Marciano SCOTT Madry KURTZ Michael


Eastport Residents

RICHARD Roeser CHAGAL Marciano DANIELA Marciano



MYEONG Lee MARY Kendig MARTIN Moreno DCIC Graduate Assistants Undergrad. Assistant

Feb. 6: Lisa Craig
Digital Curation Innovation
Center (DCIC) @ UMD



San

Feb. 13: Scott Madry

QGIS Training



Mar. 6 - May 8: DCIC Lab Ten one-hour sessions



Meaghan Wilson



Taira Sullivan



Dempsey



Suzy Wilson



Valerie Linsinbigler





Harkless



Rachel Dankert



Sarah LeClaire



Nathan Avant



Kelsey Diemand





Ben Bradley



Kendall



Torra Aughenbaugh Hausmann



Seidel



Becca Vaile Mena



Wes DeThomas

#3: Maps / GIS

On Creating a PALS Eastport Property Inventory (PEPI)

- Combining 2 GIS zoning layers:
 - Single-Family Residence Neighborhood Conservation (R2-NC) District
 - Office and Commercial Design (OCD) Overlay
- Extracting intersecting Parcels and Parcel Points:
 - Created a PEPI to determine which houses to target (800+ points / 600+ parcels)
- Digitizing and incorporating the 2002 "EHT Traceries, Inc." study of Eastport:
 - Section G. Geographical Data (pages 48-157), resulting in 759 house descriptions
 - Augmented PEPI with these EHT Traceries house descriptions, e.g.:

	Address	Date	Property	Stories	Form/Style	Structural	Roof	Outbuilding	Status
L			Type (Use)		****	System			
	505 Burnside Street	1930- 1959	Residential (Single	2-1/2	Colonial Revival	Asbestos Shingles	Front Gable		Contributing in use, style, and date
			Dwelling)					y	

#1 Field Work

- Methodology
 - Obtained GIS layers from Shawn Wampler:
 - ► R2-NC zoning district + OCD district
 - Created a PALS Eastport Property Inventory to determine which houses to photograph (817 polygons -- 624 parcels)
 - Traveled to Eastport and photographed in teams of two
 - Assigned file names using the format Grid#-Address-View-Date
 - Uploaded images into Box in folders by street name
 - Compared present images to 2002 EHT Traceries survey descriptions
 - Recorded in PALS Inventory the differences in property descriptions and current images

...Fieldwork

- Findings
 - Significant change since 2002 "EHT Traceries, Inc." survey
 - Combination of community change and surveyor knowledge of architectural features
 - Up-to-date letter of introduction for surveyors to present to homeowners would be helpful
 - Photographing is the quickest part
 - File naming, quality control, and comparing past survey records to new photographs is very time consuming
 - Training/additional resources in architectural feature identification would be helpful

#2 Chain of Ownership Research

Goal: Use subset of addresses to complete a proof of concept method for collecting complete chain of ownership information for a set of addresses in Eastport

- Time: Each address took around 1.5 hours to do in-depth research
- Tools: Maryland Land Records website; Google Form: Annapolis Home Ownership Survey (converted from Jane McWilliams' "Building History Manual" survey form), Google Sheets: Group worksheet for tracking progress; Annapolis Home Ownership Survey results
- Results: 50 properties surveyed in depth as a proof of concept.




... Chain of Ownership Research

Methods:

- Created spreadsheet with proof of concept addresses assigned to each group member
- Created Google Form to capture each change of ownership modeled on paper form
- Used SDAT (State Dep. of Assessments & Taxation) to begin address search using first Liber and Folio numbers available
- Followed chain of Liber and Folio numbers in Maryland Land Records database until the trail went cold
- Moved onto next address

...Chain of Ownership Research Next Steps: Census Records

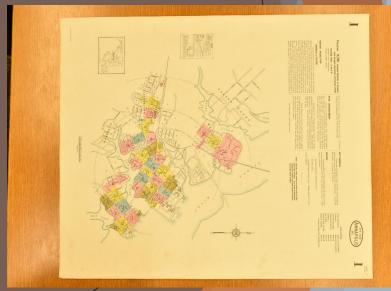
- Could provide more demographic information on historical homeowners.
- Would allow the collection of information on residents (renters, etc) who are not homeowners.
- Bring to light residents who might have been obscured by official records.
 - Women
 - Minorities
 - Extended Families



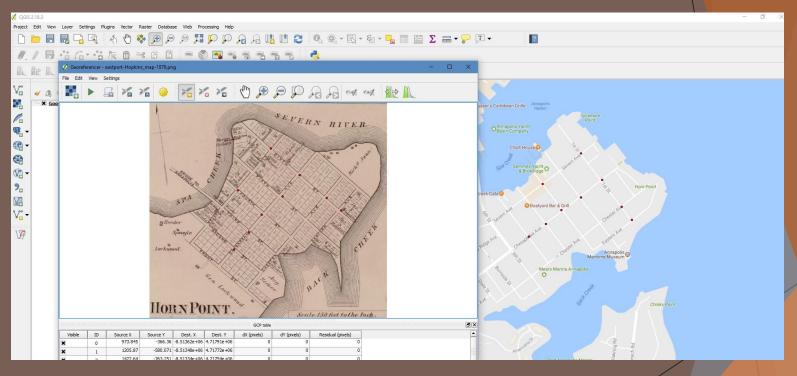
#3 Maps / GIS Step 1: Digitizing Eastport Sanborn Maps at the Library of Congress



We purchased and tested new equipment:
Nikkon DSL Camera / lenses / tripod / boom
arm / Bananagrams & marbles...

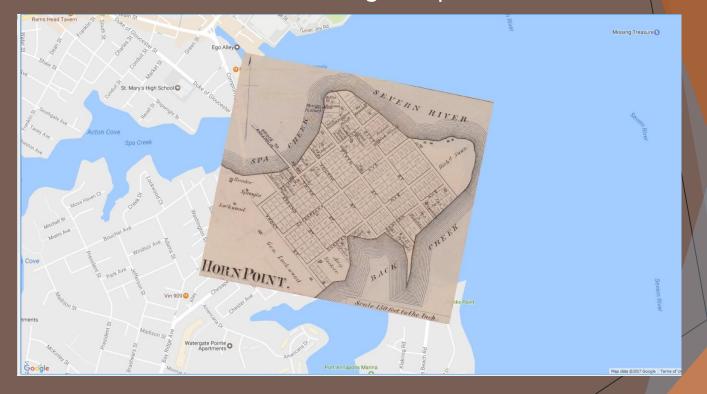


GIS Step 2: Georeferencing of the Images

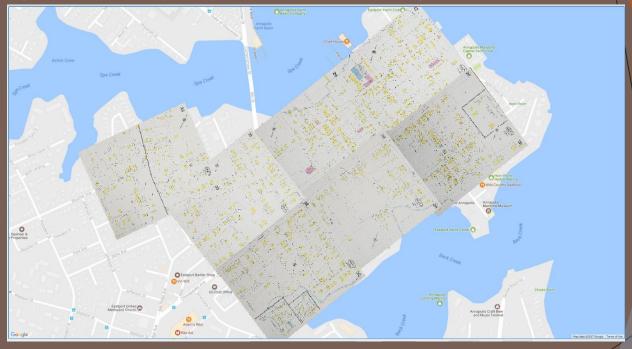


Placing ground control points (GCPs) on map a of Eastport from the 1878 Hopkins Atlas of Anne Arundel County.

After placing the control points, QGIS is able to overlay the historic map over the Google map.



GIS Step 3: Merging Sanborn Map Sheet Images



Seven map pages from the 1930 Sanborn merged into a single map.

2002 SURVEY COMPARISON

Address	Date	Property Type (Use)	Stories	Form/Style	Structural System	Roof	Outbuilding	Status
501 Burnside Street	1930- 1959	Residential (Single Dwelling)	1-1/2	Colonial Revival Bungalow	Weatherboard	Front Gable		Contributing in use, style, and date
503 Burnside Street	1930- 1959	Residential (Single Dwelling)	1-1/2	Colonial Revival Bungalow	Stucco	Front Gable		Contributing in use, style, and date
505 Burnside Street	1930- 1959	Residential (Single Dwelling)	2-1/2	Colonial Revival	Asbestos Shingles	Front Gable		Contributing in use, style, and date
507 Burnside Street	1905- 1908	Residential (Single Dwelling)	2-1/2	Colonial Revival	Aluminum	Side Gable		Contributing in use, style, and date
509 Burnside Street	1905- 1908	Residential (Single Dwelling)	2-1/2	Colonial Revival	Weatherboard	Front Gable		Contributing in use, style, and date
510-512 Burnside Street	1908- 1913	Residential (Twin Dwelling)	2-1/2	Vernacular Queen Anne	Weatherboard/ Aluminum	Front Gable		Contributing in use, style, and date

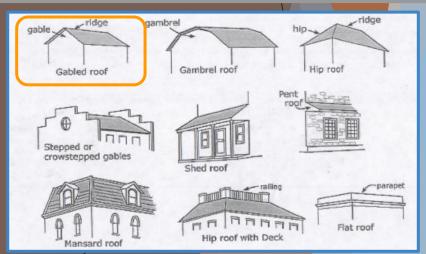
Asbestos

Fibers of the mineral chrysotile, an excellent heat insulator. - Bucher

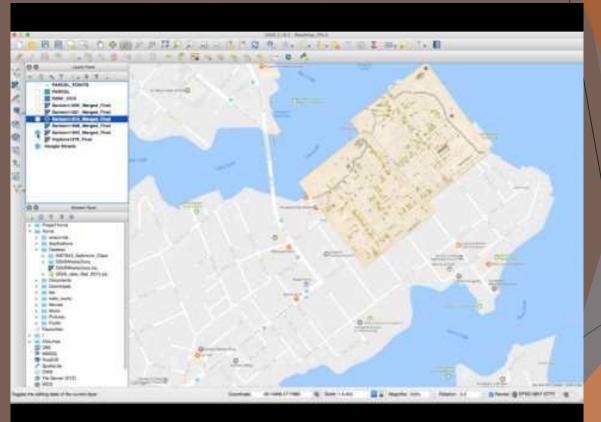
Asbestos Shingle

A shingle composed of cement reinforced with asbestos fibers; manufactured in the early-late 20c in various sizes, shapes, and textures. – Bucher





GIS Step 4: Overlaying GIS layers



Example Property: 505 Burnside



505 Burnside: Fieldwork











505 Burnside: Chain of Ownership

13 recorded transfers:





This Deed. Made this 28th

in the year one thousand nine hundred and sixty-one

ADOLPH KLIMES and FRANCES L. KLIMES, his wife

THAT for and in consideration of the sum of TEN DOLLARS (\$10.6 valuable considerations, paid her by the parties of the second partite party of the first part is hereby acknowledged, she, the said has bargained and sold and by these presents does grant and convey the second part, their heirs and assigns, forever, in fee simple,

ALL that lot or parcel of land situate, lying and being in the Second Election District of Anne Arundel County, Maryland, and

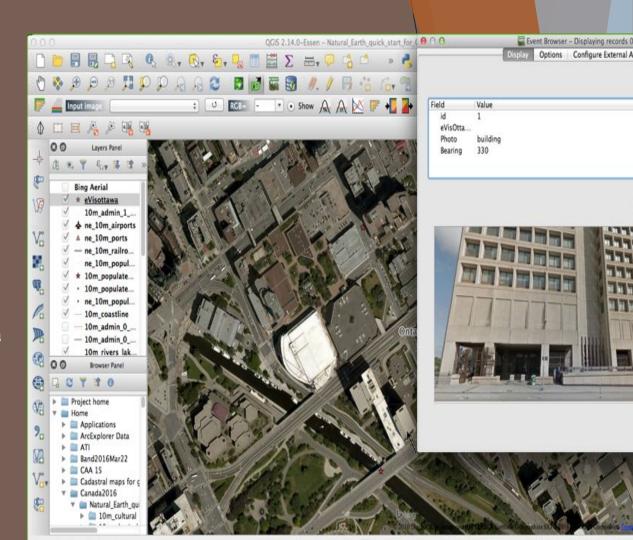
BEGINNING for the same at an iron bar set on the east side of

rend made this therty find due of Max our sundered and minds four to be sund to to the sund to the sund to the sund sold in and lotting the fourth and willing a brudent of the state of montana, of the Spaneaut, vollars (48.000) including the sumform of the swort air doch servin after mind to the sund the sun

and and convey unto the said Williams

Next Steps: eVis

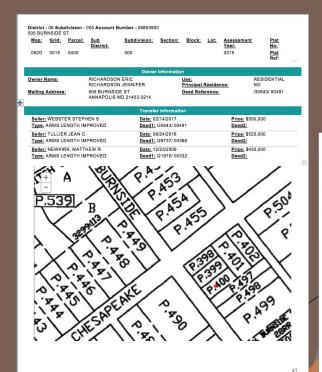
- Event Visualization Tool
- Can incorporate images and other data such as our chain of custody data in a database to add points to map the data
- eVis Browser then provides a means to view the data together on the map.



Final Products

- Digitized & Searchable City Directories:
 - **1910**, 1924, 1928-29, 1939, 1956
 - with Eastport "datafied"
- ► New GIS layers:
 - ► Hopkins Atlas of AAC Eastport map: 1878
 - Integrated Sanborn GIS layers for Eastport:
 - **1**903, 1908, 1913, 1921, 1930, 1959
- ► Complete Photo Inventory of Eastport
- Complete Updated Architectural Survey
- Deep Chain of Ownership
 Documentation & Methodology for subset of properties
 - Complete 1940 Digitized & Searchable Individual Household Census records for Eastport:
 - ▶ 1930, 1920, 1910 & 1900 in progress

- ArcGIS Online Demo & QGIS Desktop Demo
- Integrated Eastport Inventory of Properties Form



Location / Parcel map / Owner / Tenants / Profession / Race (pre-1940s) / Legal desc. / Architectural desc. / Chain of ownership / Photo

