

Port Street Redevelopment Project Easton, Talbot County, Maryland

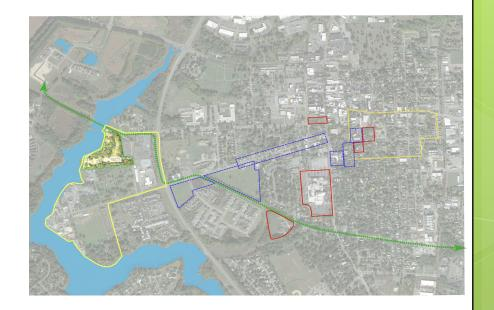


- Historic commercial/industrial corridor
- First building activity followed the War of 1812
- Steamboats started plying the waters of Tred Avon River around 1816 and utilized Easton Point through 1932
- Frederick Douglass walked up Port
 Street to attend school in Easton



MASTER PLAN GOALS

- CREATE a desirable destination at the water's edge
- ESTABLISH Port Street and Easton Parkway as an important Gateway
- LINK Easton's downtown to Easton Point through sound redevelopment strategies
- **ENHANCE** the streetscape along Port Street
- PROMOTE mixed-income housing and affordable housing along Port Street
- SUPPORT the needs of the Hospital and the efforts on the "Hill"
- STRENGTHEN the existing community by retaining the social networks and maintaining the cultural history



DRAFT CONCEPTUAL PLAN

Concept Master Plan



PORT STREET SMALL AREA MASTER PLAN

Upper Level ALT









CONCEPTUAL PLAN: AT THE WATER'S EDGE








CONCEPTUAL PLAN: AT THE WATER'S EDGE









CONCEPTUAL PLAN: HOUSING



CONCEPTUAL PLAN: GATEWAY & DOWNTOWN CONNECTIONS



CONCEPTUAL PLAN: EASTON POINT PARK










CONCEPTUAL PLAN: EASTON POINT PARK







CONNECTIONS GATEWAY & DOWNTOWN

\$25 million in public infrastructure investment will leverage \$225 million in private investment over the next 15 years resulting in

- 28,000 square feet of new retail space;
- 53,000 square feet of community/civic space;
- 167,500 square feet of office space;
- 224 new construction affordable and market-rate residential units;
- 250 new hotel rooms;
- Two new waterside public parks providing extensive public access;
- An expanded boat ramp;
- Linkages between downtown and the waterfront would be strengthened through investments in streetscaping and bike trails.

2017-2022

Restaurant and Marina (Easton Point/Port Street West)

- Proposed family-oriented seafood restaurant to be newly constructed
- Estimated \$1M

Office Building (Easton Point/Port Street West)

- New office building for Inquiries, Inc. for 400 new to MD employees in the security technology industry
- o 77,000 SF+

<u>Affordable/Innovation Housing (Port Street East)</u>

- 60-120 units (to be determined)
- Feasibility Analysis by PLACE

Estimated Fiscal Impact

Construction Phase

- 2,247 jobs created
- \$313.7 M in economic output
- \$7.6 M in fiscal impact to the State
- \$3.8 M in fiscal impact to the County

<u>Permanent Phase – Annual Impact</u>

- 1,476 permanent jobs
- \$112.1 M in economic output annually
- \$3.3 M in fiscal impact to the State
- \$1.6 M in fiscal impact to the County

^{**} Note: Fiscal Impacts are preliminary estimates by BEACON at Salisbury University

Critical Path Items

Annexation of initial 6.5 acres into the Town
 Complete

Affordable Housing Feasibility Analysis
 Complete

Traffic StudyComplete

Small Area Master Plan Public Hearing
 Nov 1 2017

Zoning and Design Standards (draft)Nov 2017

Rails to Trails Extension Completed
 Imminent