A BETTER MARYLAND

THE STATE DEVELOPMENT PLAN

SUSTAINABLE GROWTH COMMISSION **EASTON**

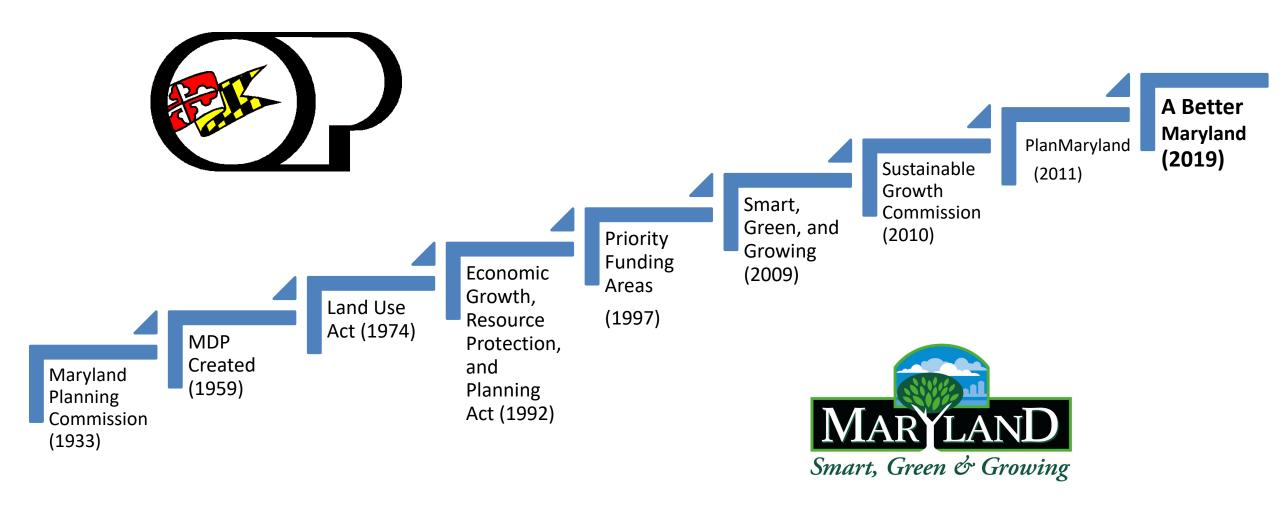
SEPTEMBER 23, 2019







STATE PLANNING IN MARYLAND TIMELINE







A BETTER MARYLAND

- Goals:
 - Enrich the lives of Marylanders
 - Use smart growth principles
 - Grow responsibly
 - Protect Maryland's resources





EXECUTIVE ORDER 01.01.2017.18 State Development Plan





A BETTER MARYLAND VISION STATEMENT

A Better Maryland is a dynamic, evolving plan that provides a framework to support a thriving economy and environmental stewardship. The plan supports collaboration among state and local governments and all other stakeholders, providing resources and tools for the long term economic success of Maryland





A BETTER MARYLAND

- The plan will <u>not</u>: §5-606
 - be used to deny a State-issued permit or State funding.
 - supersede local planning and zoning.
 - supersede any local ordinance or regulations.
 - prevent local funding of a project.
 - require a local government to change or alter a local ordinance, regulation, or comprehensive plan.

Not impose a set policy on local governments, but rather provide information, alternatives, and best practices for locals to consider and pursue - or not.













LISTENING SESSIONS

Meetings in every County and Baltimore City; all jurisdictional notes posted on website





THEMES

One Size Does Not Fit All

Accessibility of Housing

Place-based Economic Development

State Agency Coordination

People-based Resources

Preparing for the Future





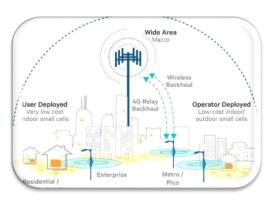
OBJECTIVES



Improve the Delivery of Programs and Services to Local Jurisdictions



Respect Regional Distinctions



Build Capacity in Communities



Improve Collaboration and Coordination Among State Agencies

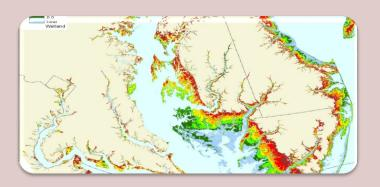




TOPICS







Sustaining Environment into the Future

Preserving Land

Adapting and Becoming Resilient to Climate Change





TOPICS









Tackling the Economic Development Needs of the Next Century

Improving
Economic
Growth and
Development
in Existing
Communities

Meeting Renewable Energy Goals Addressing
Maryland's
Transportation,
Infrastructure, and
Technology
Challenges and
Opportunities





TOPICS







Creating Workforce/ Affordable Housing

Protecting Historic and Cultural Resources

Creating Quality Places





AREAS OF CRITICAL STATE CONCERN

- §5-611 of the State Finance & Procurement Article states,
 - "The Plan shall identify all areas designated by the Department as areas of critical State concern.
- §3-102 (a)(1)(ii) of the Land Use Article, states
 - "The planning commission for a local jurisdiction shall include in the comprehensive plan the following elements: . . . an area of critical State concern element;"





AREAS OF CRITICAL STATE CONCERN

SPATIALLY DESIGNATED AREAS

PLANS

PROGRAMS





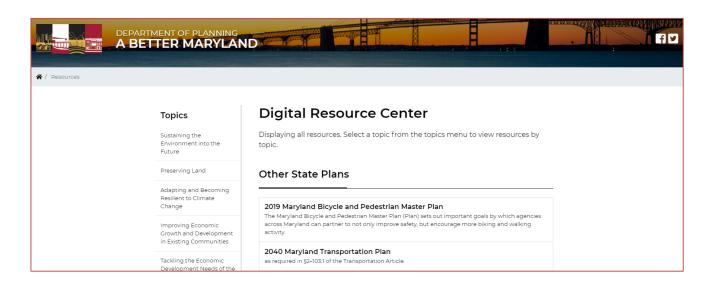
AREAS OF CRITICAL STATE CONCERN

- These areas <u>may be</u> considered by local jurisdictions in their local planning processes
- The Smart Growth Subcabinet has endorsed this list and will update it periodically
- Local governments may propose additional areas for inclusion





DIGITAL RESOURCE CENTER



Virtual library of state and local plans and related planning resources

Data resources (e.g., geographic information systems (GIS) and databases) maintained by state agencies and local governments using

- Maryland's Open Data Portal
- Maryland iMap infrastructure





ACTIONS ADDRESSING MULTIPLE OBJECTIVES



Improved Delivery

Transit Station Area Profile Tool Transportation
Element
Checklist

Collaboration

Build Capacity

Regional Resources Workgroup Reinvest MD 2.0

Regional Distinctions



MARYLAND DEPARTMENT

Comprehensive Planning in Maryland:

Transportation Element Checklis

About this Checklist: This outline is organized in a standard, traditional manner, but is not intended to dictate the structure or item order that jurisdictions should follow when compiling their own transportation elements. Maryland Code Annotated, Land Use, §3-102 requires a local jurisdiction to include "a transportation element" in the comprehensive plan; and Land Use §3-105 outlines broad requirements for what a transportation element should include. Nevertheless, the Land Use Article does not provide details on how and with what the element may consider those broad requirements. This document is NOT a checklist of to do items that must be included, but is rather intended as a guide for what jurisdictions may consider when completing a transportation element. Finally, many of the data sources/sets described and linked below are not ovailable to the municipal or sub-county level. For these data, and as a general best planning practice, municipalities should collaborate with their counties and Metropolitan Planning Organizations (MPOs). State staff members at the Manyland Department of Planning Idenning) and test trijlanya Administration (SHA) are also available to assist.

Introduction: Ine introduction to the transportation element should summarize the community's vision and/or mission for its transportation network, along with community input it received regarding transportation during the stakeholder engagement portion of the comprehensive planning process. The vision should represent, and describe in generalized terms, a desired condition or endpoint for the jurisdiction's transportation network and its impact on the larger community. A mission explains, again in generalized terms, how the jurisdictions will work toward its vision. Both the vision and the mission are most convincing when connected and responsive to stakeholder input.









ABetter.Maryland.gov



