A BETTER MARYLAND THE STATE DEVELOPMENT PLAN

SUSTAINABLE GROWTH COMMISSION SEPTEMBER 24, 2018









A BETTER MARYLAND GOALS AS OUTLINED IN THE EXECUTIVE ORDER

- Enrich the lives of Marylanders
- Use smart growth principles
- Grow responsibly
- Protect Maryland's resources





A BETTER MARYLAND VISION STATEMENT

A Better Maryland is a dynamic, evolving plan that provides a framework to support a thriving economy and environmental stewardship. The plan supports collaboration among state and local governments and all other stakeholders, providing resources and tools for the long term economic success of Maryland.











LISTENING SESSIONS

72 meetings in every County and Baltimore City; all jurisdictional notes posted on website





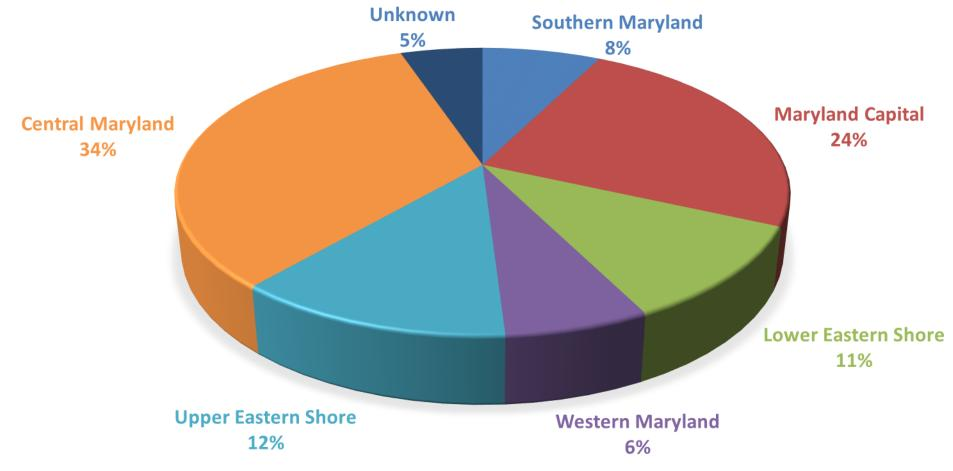
SURVEYS AND LIVE POLLING





PLANNING

A BETTER MARYLAND SURVEY RESPONSES BY REGION







A BETTER MARYLAND SURVEY RESPONSES WHAT IS YOUR COMMUNITY'S GREATEST STRENGTH?

```
government Small Safe
neighborhood neighbors character
neighborhood neighbors character
open housing
nothing

Friendly Community nothing

Unity Schools Agriculture
Volunteerism involvement Peaceful residents Kindness sense Density
togetherness neighborliness Services Wealth culture
Preservation beauty other Historical river heritage
resources caring resilience jobs
                 resources caring resilience jobs quiet together
                                 History
                                                                                                                     /walkability
 Communication Families
                                                                                                               Size educated
                            safety
Tourism low
Pride
Good diverse

Safety

Chesapeake

Chesapeake

Chesapeake

Chesapeake

Support

Support

Support

Convenience

Convenience

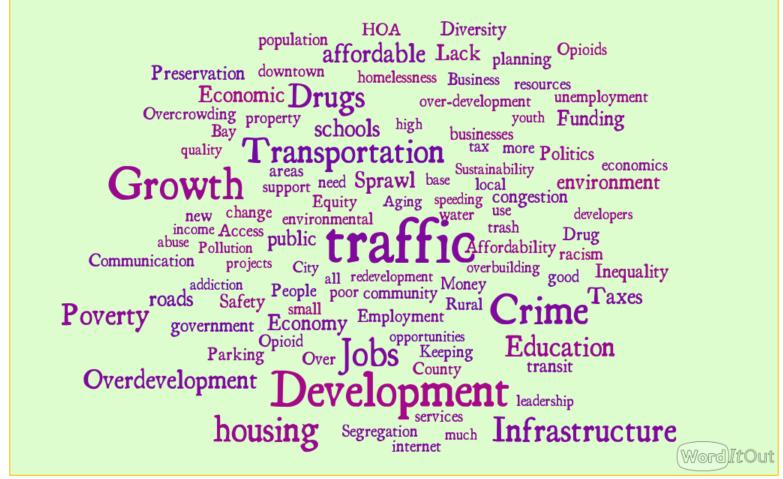
Convenience

Convenience
                                                                        Beautiful Bay
                                                                                                                Nature
                                                 Country trees Friendship Volunteers Rural Recreation activities
                                                                                                                                                                     Word It Ou
```





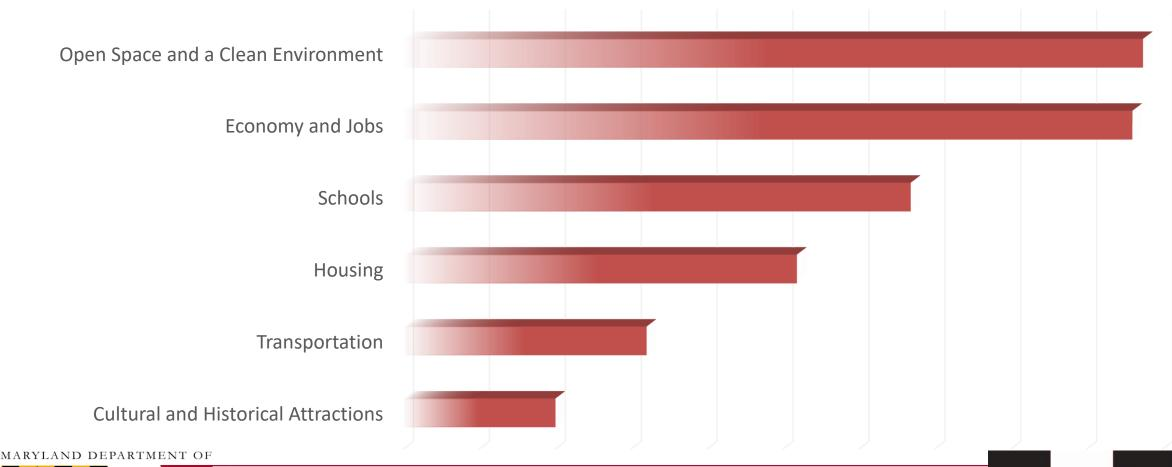
A BETTER MARYLAND SURVEY RESPONSES WHAT IS YOUR COMMUNITY'S GREATEST CHALLENGE?





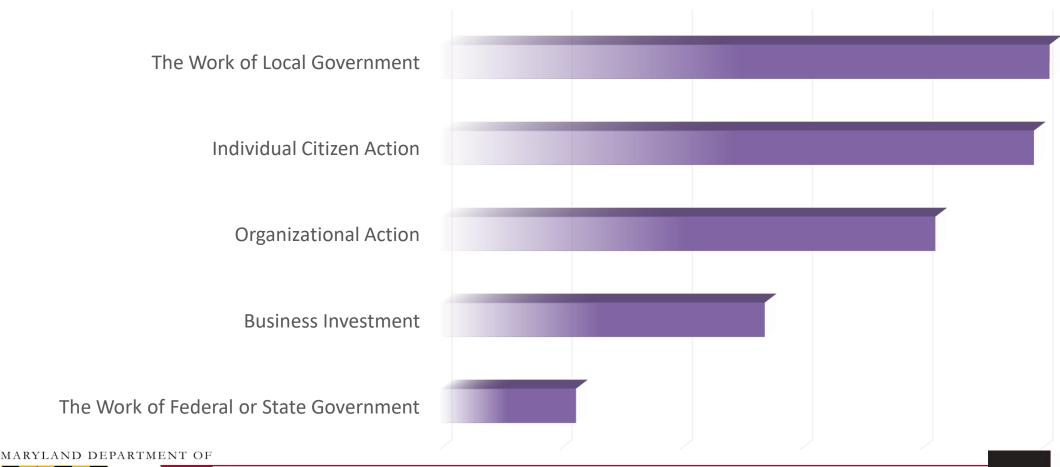


A BETTER MARYLAND SURVEY RESPONSES IMPORTANCE TO QUALITY OF LIFE



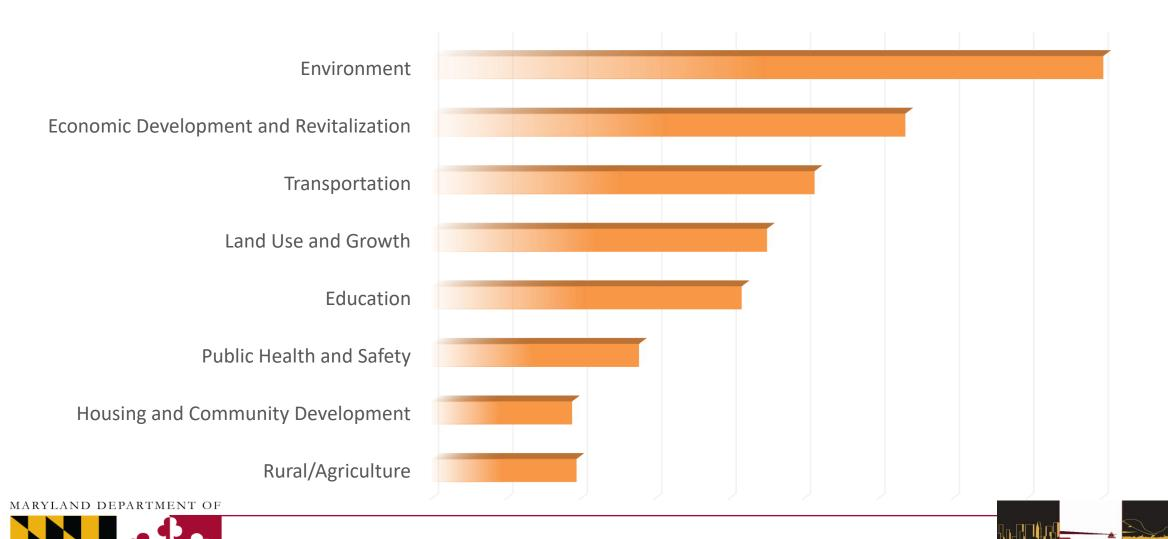


A BETTER MARYLAND SURVEY RESPONSES MOST AFFECTS POSITIVE CHANGE





A BETTER MARYLAND SURVEY RESPONSES WHAT TOPICS SHOULD THE SDP ADDRESS?



A BETTER MARYLAND SURVEY RESPONSES WHAT STRATEGIES SHOULD THE SDP USE?

Funding to support local initiatives

Greater collaboration

Enhanced technical assistance and information

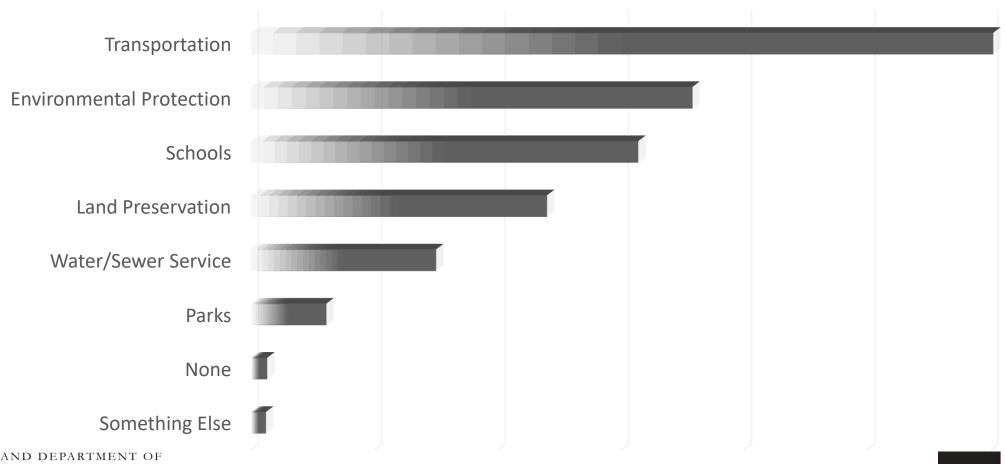
Regulations and policies affecting local planning

Reduction of state involvement in local issues





A BETTER MARYLAND SURVEY RESPONSES WHAT INTERJURISDICTIONAL ISSUES SHOULD THE SDP ADDRESS?





TOPIC DATABASE

What We Heard in Response



Regionalism and Regional Planning ◆ Concerns Over Previous Mandates ◆ Public Services ◆ Mapping Support and Data ◆ Demographics ◆ Concern over Growth Tier Map Requirements ◆ Economic Development ◆ Housing

- ◆ Infrastructure ◆ Training and Education ◆ Transportation ◆ Environment ◆ Community ◆ Funding
- ◆ Neighboring Jurisdictions ◆ What the County is Missing ◆ State Agencies ◆ Technical Assistance ◆ Planning
- General

The comments below represent the statements or points of view of one or more individuals who participated in the Maryland Department of Planning (MDP) "A Better Maryland" Development Plan Listening Sessions. These comments do not represent any official position or policy of MDP or any other State agency, nor do they represent any official position or policy of any local jurisdiction or local planning agency.

Regionalism and Regional Planning

A mixed response regarding a regional approach to planning; some voiced support, some were opposed.

Regional approach is only good if all the areas of a region look similar

A regional approach is needed, including Calvert, Anne Arundel, St. Mary's, and Charles County

County staff is willing to help with this

Back to top

Concerns Over Previous Mandates

What will the Maryland Department of Planning (Planning) do to tailor PFA requirements for rural counties?

Calvert fought hard against PlanMaryland

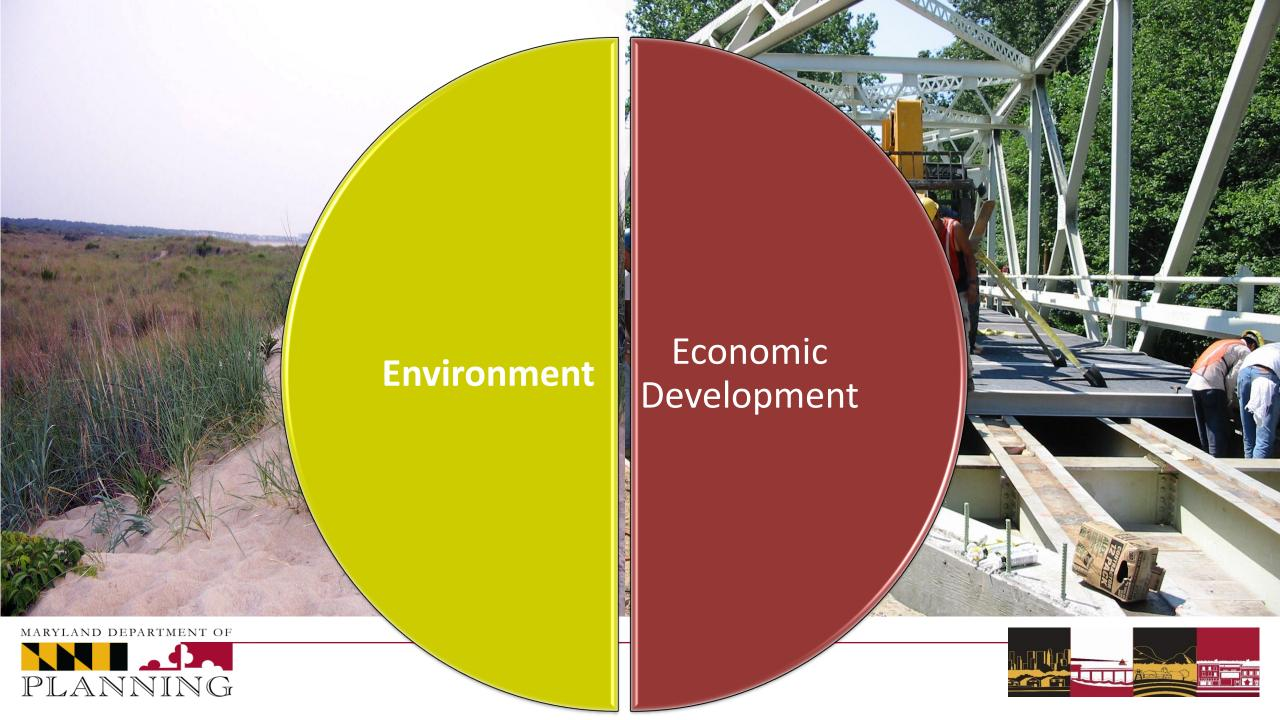
It should be undone

A Better Maryland should	not affect local planning and zoning

				Lead
Topic	County	Region	Comment Made	Agency
Community	Allegany County	Western Maryland	The rich history of the county is one of its greatest strengths.	MDP
Concern over Growth Tier Map Requirements	Allegany County	Western Maryland	Allegany County is pursuing a Tier IV Exemption and requested Maryland Department of Planning's assistance to complete process. The LaVale zoning district has been amended, so they would like to restart the Tier IV exemption application process.	MDP
Concern over Growth Tier Map				
Requirements	Allegany County	Western Maryland	Only 20 new housing building permits were issued in the county last year.	MDP
Concerns Over Previous Mandates	Allegany County	Western Maryland	The PFA process needs to be far more flexible and scalable to the development conditions, especially in rural and slow growth areas of the state.	MDP
Economic Development	Allegany County	Western Maryland	The county recently revised the LaVale zoning regulations to accommodate the market needs of national chain stores and it helped change business attitudes and interest in developing in the area.	MDP
Funding	Allegany County	Western Maryland	Allegany County is investing in development so far from the County's central area. Why? What is the County's top priority?	MDP
Housing	Allegany County	Western Maryland	There is also a problem with absentee landlords. Lawns are not getting cut and you cannot identify the property owner. There is a need to work with the state in updating the parcel maps. There are some	MDP
Mapping Support and Data	Allegany County	Western Maryland	problems with the versions of the parcel level digital maps. But, there are also opportunities to collaborate and share data.	MDP
Regionalism and Regional Planning	Allegany County	Western Maryland	The PFA process needs to be far more flexible and scalable to the development conditions, especially in rural and slow growth areas of the state.	MDP
State Agencies	Allegany County	Western Maryland	There are also problems getting permits approved from state agencies, such as getting permission from the Maryland Historic Trust to paint columns on a Historic County building (Allegany County Library).	MDP
Communication	Baltimore City	Central Maryland	Need to think about how to get information about A Better Maryland to all members of the public. Baltimore staff and Planning Commissioners want to stay tuned into what is happening	MDP
			Baltimore wants to partner with the Maryland Department of Planning on the 2020 Census to make sure the City gets a complete count (reiterated a couple times) Given reduced federal funding, Baltimore wants to help engage the hard to reach populations The Census is very important to the City, and there is a concern that Baltimore will not be fully counted and result in not getting its fair share of funding To the extent possible, put some focus on equity as part of the Census outreach	
Demographics	Baltimore City	Central Maryland	preparation process	MDP
Mapping Support and	Politimore City	Control Mondond	The Baltimore Metropolitan Council has a monthly permitting reporting service that is very helpful and unique in Maryland. Perhaps this is something the State could replicate elsewhere	MDP
Data	Baltimore City	Central Maryland	repricate disewritie	IVIDP





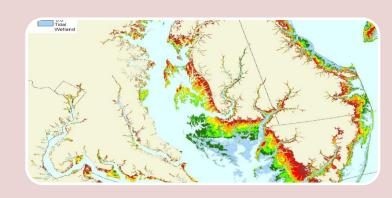




ENVIRONMENT







Sustaining Environment into the Future

Preserving Land

Adapting and Becoming Resilient to Climate Change





ECONOMIC DEVELOPMENT









Tackling the Economic Development Needs of the Next Century

Improving
Economic
Growth &
Development
in Existing
Communities

Meeting Renewable Energy Goals Addressing
Maryland's
Transportation,
Infrastructure
& Technology
Challenges and
Opportunities





COMMUNITY DEVELOPMENT









Creating
Workforce/
Affordable
Housing

Building Capacity

Protecting
Historic and
Cultural
Resources

Creating Quality Places





COLLABORATION/COORDINATION







Coordinating State
Agencies in Planning
Processes

Respecting Regional Distinctions

Improving the Delivery of Programs and Services to Local Jurisdictions





Proposed Strategies Addressing Multiple Issues

Increased Technical Assistance

Models and Guidelines

White Papers, Interactive Dashboards, Story Maps

Planning Forums

Regular Subcabinet Review of Programs and Progress





A BETTER MARYLAND

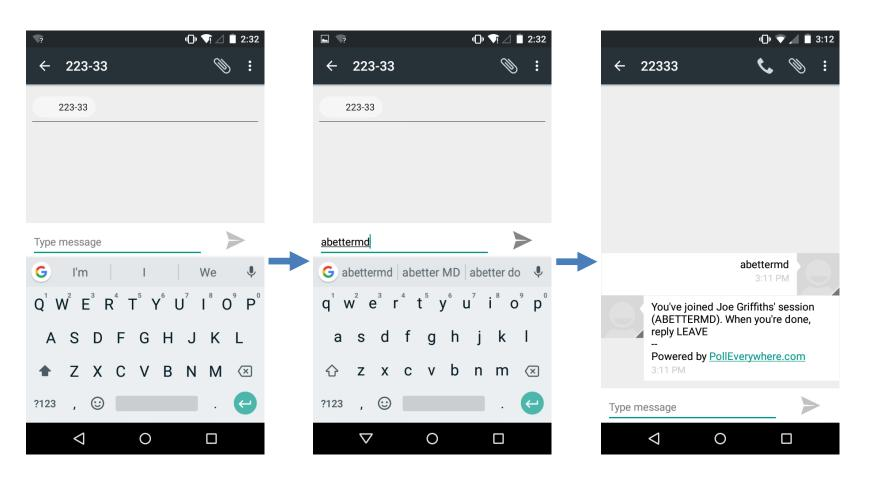
Public Meeting Questions

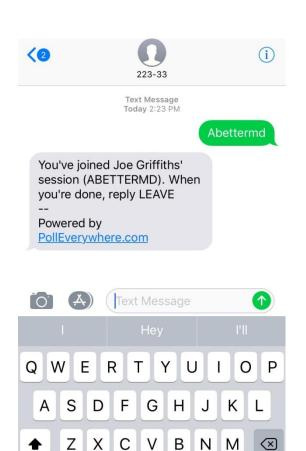
- Using Cell Phone Polling
 - Text to: 22333
 - With a Message of: abettermd
 - You will receive a confirmation text joining "A Better Maryland" session





A BETTER MARYLAND





space

123







return

A BETTER MARYLAND

Public Meeting Questions

- Using Cell Phone Polling
 - Text to: 22333
 - With a Message of: abettermd
 - You will receive a confirmation text joining "A Better Maryland" session





ENVIRONMENT







Sustaining Environment into the Future

Preserving Land

Adapting and Becoming Resilient to Climate Change





ECONOMIC DEVELOPMENT









Tackling the Economic Development Needs of the Next Century

Improving
Economic
Growth &
Development
in Existing
Communities

Meeting Renewable Energy Goals Addressing
Maryland's
Transportation,
Infrastructure
& Technology
Challenges and
Opportunities





COMMUNITY DEVELOPMENT









Creating
Workforce/
Affordable
Housing

Building Capacity

Protecting
Historic and
Cultural
Resources

Creating Quality Places





COLLABORATION/COORDINATION







Coordinating State
Agencies in Planning
Processes

Respecting Regional Distinctions

Improving the Delivery of Programs and Services to Local Jurisdictions





PROCESS

